

# Community and Crown Land Plan of Management

Adopted 4 December 2023



# Recognition of the Dharug Peoples

We respectfully acknowledge the Traditional Owners and Custodians of the land and waters of Parramatta, the Dharug Peoples.

Nunanglanungdyu baramada gulbanga mawa naa Baramadagal dharug ngurrawa badura baramada dharug yura For more than 60,000 years, Parramatta has been home to the Dharug peoples, the traditional custodians of the land we call the City of Parramatta today. The Dharug peoples have cared for and nurtured the habitat, land, and waters for thousands of generations, and maintain an ongoing connection to Parramatta and its surrounding areas. A modern society and global city can learn from the resilience and community spirit of First Nations to ensure a sustainable city for all.

Parramatta has always been an important meeting place for First Nations, particularly the Parramatta River, which has provided life and vitality since the beginning of time. The name Parramatta is a derivation of the word Burramatta or "place where the eels lie down", a breeding location for eels within the Parramatta River.

First Nations peoples continue to play a vital role in the ecological, economic, social, cultural life of Parramatta, while maintaining distinct cultures built on the principles of caring for Country, the primacy of family, and the dignity and governance of Elders.





# **Contents**

01	Introduction	5
02	Land Description	11
03	Legislative and Planning Framework	15
04	Basis for Management	27
05	Land Uses and Infrastructure	33
06	Leases, Licences and Other Estates	44
07	Strategy and Action Plan	50
$\cap$ 0	Davious	6 E
80	Review	05
	pendices	63
	pendices	68
	oendices  A: Tables and Figures	68
	Dendices  A: Tables and Figures  B: Abbreviations	68 69
	Dendices  A: Tables and Figures  B: Abbreviations  C: References and Supporting Documents	69 70 72
	Dendices  A: Tables and Figures  B: Abbreviations  C: References and Supporting Documents  D: Community and Crown Land Schedule	68 69 70 72





### Introduction

#### 1.1 Context

The City of Parramatta is situated in the geographical heart of metropolitan Sydney and is home to the largest CBD in Western Sydney. It comprises 84km<sup>2</sup> throughout 34 suburbs that function as a complex network of infrastructure and places. Urban renewal throughout the Local Government Area (LGA) is facilitating significant population growth making Parramatta one of Australia's fastest growing areas.

This unprecedented growth and change throughout the LGA is forecast to increase the population from 257,000 residents in 2021 to 446,000 in 2041. The growing population is diverse, with approximately half born overseas and / or speaking a language other that English at home. First Nations people make up 0.7% of the population.

The growing population will predominantly be accommodated through increased density over the next two decades, with the proportion of residents in high density dwellings projected to increase from 45% to 70% of all dwellings by 2041. This will place pressure on our parks and reserves, which comprise Community and Crown land. The sustainable and best-practice management of these public open spaces will be increasingly important to the health and wellbeing of the community, particularly the growing proportion that will rely upon them as their backyard.

The City of Parramatta Council (Council) manages approximately 835 hectares of Community and Crown land that comprise a network of around 375 parks and reserves throughout the LGA. This network

comprises public land that was formerly located within five different local government areas (Auburn, Holroyd, Hornsby, Parramatta and The Hills) prior to the boundary changes that created the City of Parramatta in May 2016.

Our diverse parks and reserves include sporting fields, playgrounds, courts, fitness equipment, picnic and BBQ facilities. They provide a range of recreational opportunities to meet the evolving needs of our growing and diverse community, whilst also protecting pockets of bushland and waterway corridors, which provide important habitat for our native plants and animals.

Council manages Community and Crown land in accordance with the key legislative requirements outlined below in Figure 1.

### **LEGISLATION**

Local Government Act 1993 and Crown Land Management Act 2016 prescribe public land management requirements

#### PLAN OF MANAGEMENT

Land classified as 'Community' is required to be guided by a Plan of Management

#### **CORE OBJECTIVES**

Core management objectives prescribed for the assigned land category/s

#### PERFORMANCE TARGETS

Management actions and performance targets to achieve the core objectives

### **CLASSIFICATION**

Public land owned and/or managed by Council is classified as 'Community' or 'Operational' land

#### **CATEGORISATION**

Land categorisation based upon characteristics and uses (Natural Area/ Park/Sportsground/General Community Use/Area of Cultural Significance)



#### **AUTHORISATION**

Express authorisation of leases, licences and other estates



#### Fig. 1 **Legislative Requirements**

5 of 205

Table 1 outlines how this Plan of Management complies with LG Act requirements.

1.2 What is a Plan of Management?

The Local Government Act 1993 (LG Act) requires that a Plan of Management be prepared and adopted for all Council owned or managed public land classified as 'community' under the Act.

A Plan of Management is based on community values and core objectives as prescribed in the LG Act. It identifies key issues and provides a framework to ensure a consistent and transparent approach to guide the management and use of public land.

The LG Act requires that a Plan of Management identifies:

- o the category for the land
- o objectives and performance targets for management of the land
- the means (actions) by which Council proposes to achieve the objectives and performance targets
- measures by which council proposes to assess its performance.

A Plan of Management must also 'expressly authorise' the purposes for which Council can lease, licence or grant other estates over Community land.

A Plan of Management may apply to one (specific) or more (generic) areas of Community land.

Table 1: Plan of Management Requirements

LG Act Requirement	How this plan satisfies the Act
Categorisation of Community land	Section 4.4 and Appendix D
Core objectives for management of the land	Section 4.5
Authorisation of leases, licences or other estates over community land	Section 6
Performance targets	Section 7
A means for assessing achievement of objectives and performance targets	Section 7

#### 1.3 Crown Land Plans of Management

The commencement of the *Crown Land Management Act 2016* (CLM Act) on 1 July 2018, authorised local councils appointed as Crown Land Manager to manage dedicated or reserved Crown land as if it were public land under the LG Act. Council currently manages 65 Crown reserves as Crown Land Manager. These have been reserved or dedicated for access, cemetery, environmental protection, public recreation, public park and community purposes.

Under the CLM Act, Council must prepare a Plan of Management for all Crown land under its management. These are to be prepared and adopted in accordance with the Plan of Management provisions of the LG Act.

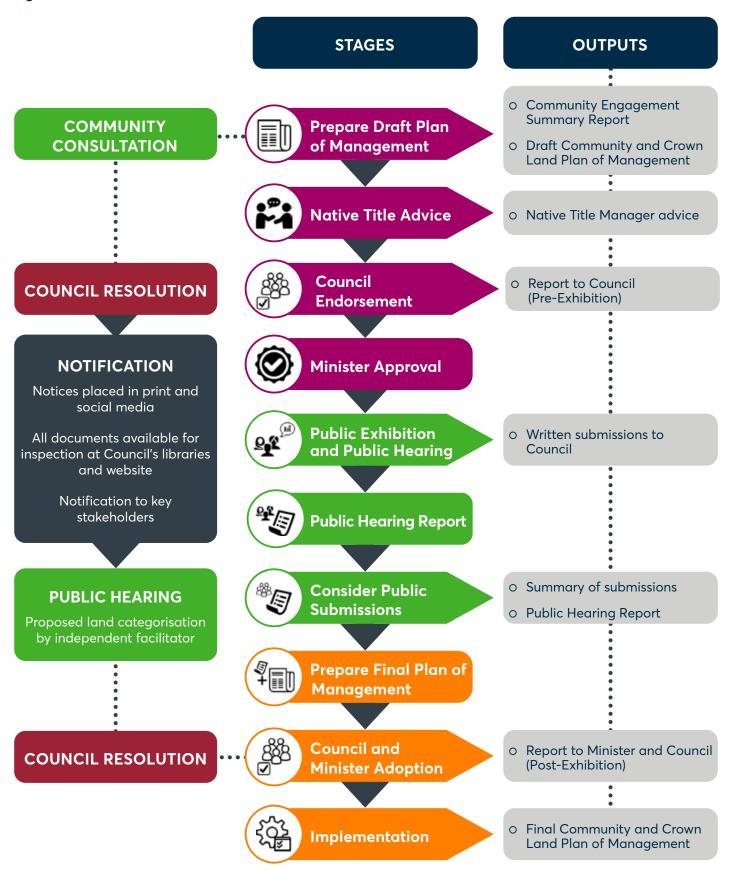
This Community and Crown land Plan of Management (CCLPoM) is a generic Plan of Management that applies to all Community and Crown land managed by the Council. It includes both land classified as 'community' under the LG Act and Crown land reserved or dedicated for a public purpose for which Council has been appointed as Crown Land Manager under the CLM Act.

To ensure a consistent approach to public land management, this CCLPoM covers all of the Community and Crown land within the City of Parramatta LGA. It includes land categorised as Park, Sportsground, General Community Use and Natural Areas (including bushland, escarpment, watercourse and wetland) under the LG Act (refer to **Section 4: Basis for Management**).

#### 1.4 Plan of Management Process

The process of preparing this Plan of Management is illustrated in Figure 2.

Fig. 2 CCLPoM Flowchart



City of Parramatta

Community and Crown Land Plan of Management

#### 1.5 Superseded Plans of Management

The 2016 local government boundary changes that created the City of Parramatta resulted in the transfer of Community and Crown land formerly located within Auburn, Holroyd, Hornsby, Parramatta and The Hills LGAs.

Table 2 below lists the Plans of Management previously adopted by these Councils for land now within City of Parramatta LGA, which are consolidated into and repealed by this CCLPoM.



Plan of Management (PoM)	Former LGA	Туре
Parks PoM (1997)	Holroyd	Generic
PoM for Parks (2001)	Auburn	Generic
Mays Hill Reserve PoM (2004)	Holroyd	Specific
PoM for Natural Areas (2008)	The Hills	Generic
Jones Park PoM (2009)	Holroyd	Specific
Baludarri Wetland PoM (2010)	Parramatta	Specific
Lake Parramatta Reserve PoM (2011)	Parramatta	Specific
General Community Use Generic PoM (2012)	The Hills	Generic
Parkland Generic PoM (2012)	The Hills	Generic
Generic PoM for Community Land and Crown Reserves - Planning District One (2013)	Hornsby	Generic
Community Land PoM (2014)	Parramatta	Generic
Sportsground Generic PoM (2014)	The Hills	Generic
West Epping Park PoM (2014)	Hornsby	Specific

# 1.6 Butbutt Yura Barra Ngurra: City of Parramatta Community Strategic Plan

The Community Strategic Plan (CSP) sets a future vision and identifies Councils long-term priorities and aspirations to achieve a sustainable, liveable and productive community. It is required under the local government Integrated Planning and Reporting Framework, and is developed in partnership with the community based upon the social justice principles of equity, access, participation and rights.

To achieve the identified community priorities and long-term goals, the CSP establishes social, environmental, economic and civic leadership strategies informed through community engagement. Council's CSP aligns with the State Plan and other relevant state and regional plans. Community and Crown land will need to be managed consistent with the objectives and strategies of the current Community Strategic Plan.











Image descriptions:

- A) Mays Hill Reserve
- B) Jones Park
- C) Baludarri Wetland
- D) Lake Parramatta Reserve
- E) West Epping Park

#### 1.7 Community Engagement

#### 1.7.1 Statutory Requirements

Effective public participation is important in the preparation of a Plan of Management to ensure that it reflects current and future community values and expectations. Community consultation for this CCLPoM was undertaken in accordance with a Community Engagement Plan prepared, consistent with the requirements of Councils Community Engagement Strategy and the LG Act. This requires that a draft Plan of Management is placed on public exhibition for a minimum of 28 days and has a 42 day submission period.

The LG Act also prescribes that Council must hold a public hearing if any Council owned Community land is intended to be categorised or re-categorised. This is not required for Crown land. The public hearing must be conducted by an independent facilitator and Council must make a copy of the report outlining the hearing proceedings from the person presiding at the public hearing available for inspection at a public location within four (4) days of receiving the report.

#### 1.7.2 Engagement Plan

Council's Community Engagement Strategy establishes a framework to involve the community in the decision making process of local government. A Community Engagement Plan guided community consultation activities to ensure that the CCLPoM reflects community and stakeholder needs and expectations. This utilised the 'Participate Parramatta' online engagement portal, social media, local newspaper advertising and a public hearing meeting to provide an opportunity for key stakeholders and members of the community to provide feedback on the CCLPoM.

### 1.7.3 Other Government Landowners

Council also manages Community and Crown land on behalf of other government landowners for the benefit of the public. In accordance with the LG Act, these landowners were provided with a copy of the CCLPoM for feedback and endorsement, prior to public exhibition.

#### 1.7.4 Public Exhibition

The draft CCLPoM was placed on public exhibition for a period of 42 days during which the community and other stakeholders could make submissions. Copies of the draft CCLPoM was available for review during the public exhibition period at:

- O Customer Service Centre
- o Libraries
- o 'Participate Parramatta' website

An independently facilitated public hearing was also held during the public exhibition period.

## 1.8 Native Title Manager Advice

Native title refers to the rights and interests of Aboriginal and Strait Islanders in land and waters under their traditions, laws and customs. These traditional rights are recognised to continue to exist on Crown land where they have not been extinguished. The CLM Act requires Council, as a 'responsible person', to comply with native title requirements in managing Crown Land. Any activities or dealings on Crown land must be valid 'future acts' in accordance with the Native Title Act 1993 (NT Act). The advice of a 'native title manager' must be obtained for the CCLPoM as it authorises dealings, such as leases, licences or public works, which may affect native title.

In accordance with CLM Act requirements, a qualified 'native title manager' has reviewed the CCLPoM and provided written advice to Council. The native title manager has advised that this CCLPoM complies with the applicable provisions of native title legislation. No 'future act' is permitted on the following Crown lands:

- Speers Road Reserve (R.1001070)
- Moxham Park (R.83745)
- Pitt Row Headmasters Cottage Reserve (R.1014228)
- Old Kings Parade Ground (R.1031748)
- Marri Badoo Reserve (R.1040094)

#### Excepting where:

a. the lands become excluded land for the purposes of the CLM Act, or

b. the act is a tenure which satisfies the requirements of Section 24HA (Management of Water and Airspace) of the NT Act

- c. the act is a public work which satisfies the requirements of Section 24KA of the NT Act
- d. the act is a low impact act and satisfies the requirements of Section 24LA of the NT Act.

Any act authorised under Section 24LA of the NT Act will terminate after an approved determination of native title is made in relation to the land or waters, if the determination is that native title exists.

No Biodiversity Conservation or Stewardship agreements under the Biodiversity Conservation Act 2016 are permitted on dedicated or reserved Crown land unless it is 'excluded land' for the purposes of the CLM Act.





# **Land Description**

#### 2.1 Subject Land

This CCLPoM applies to public land that is owned, or under the management of Council, including:

- o classified as 'community' under the LG Act, and;
- Crown land for which Council is Crown Land Manager under the CLM Act.

The location of this Council managed land is illustrated in Figure 3: Council Managed Community and Crown Land Map. A list of the subject land parcels is also included at Appendix D: Community and Crown Land Schedule. This schedule will require periodic review to reflect new acquisitions or dedications of land under Council ownership or where additional land is placed under the care, control and management of Council.

#### 2.2 Land Classification

Council is required to classify all public land as either 'community' or 'operational' under the LG Act. It also specifies that 'before a council acquires land, or within 3 months after it acquires land, a council may resolve that the land be classified as community land or operational land.' Any land acquired by a council that is not classified by a Council resolution at the end of the 3 month period is 'taken to have been classified under a local environmental plan as community land.'

#### 2.3 Community Land

Community land is that which is set aside for public purposes and community use and cannot be sold, such as parks, sporting fields, bushland and community centres. It is defined under Schedule 7 (Clause 6) of the LG Act, being land:

- o comprising a public reserve
- subject to a trust for a public purpose
- dedicated as a condition of a development consent under Section 94 of the Environmental Planning and Assessment Act 1979
- reserved, zoned or otherwise designated for use under an environmental planning instrument as open space
- o controlled by a council that is vested in the corporation constituted under the Environmental Planning and Assessment Act 1979.

This includes land under Council ownership as well as land owned by other government agencies under the care, control and management of Council.

The development and use of community land must be in accordance with a Plan of Management and be consistent with the core objectives prescribed for the category assigned to the land under the LG Act. It is subject to strict controls set out in the LG Act, and must also comply with the requirements of various other legislation, environmental planning instruments and policies as outlined in Section 3: Legislative and Planning Framework.

#### 2.4 Operational Land

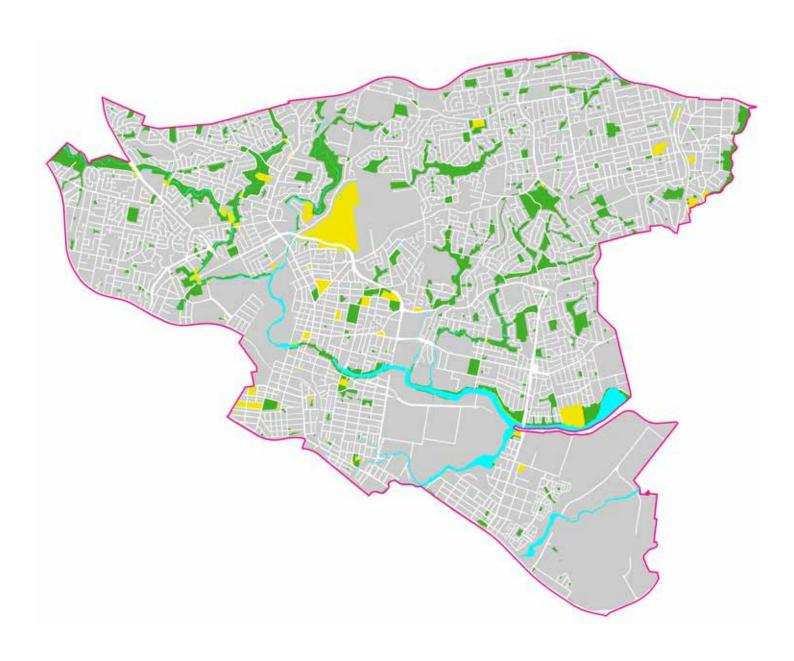
Operational land comprises of land which serves a commercial or operational function (e.g. Council depot or car park), or land which is being retained by Council for commercial or strategic reasons. The restrictive community land provisions do not apply to the use and management of operational land, which is not subject to the CCLPoM.

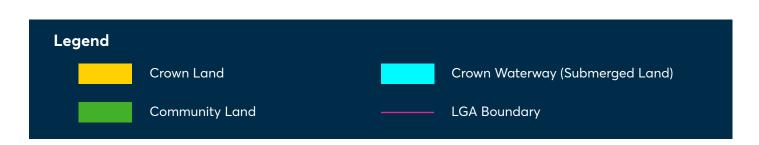
Note: There are a number of parks that are operational land or comprise part or entire road reserves. Whilst these portions of public land are not subject to categorisation or other legislative provisions for community land, they have been included to ensure a consistent and holistic management approach.

#### 2.5 Crown Land

Crown Land is owned by the NSW Government ('Crown') and can be reserved or dedicated for a public purpose, such as Public Recreation or Environmental Protection, under the CLM Act. Council can be appointed as Crown Land Manager under the CLM Act to manage Crown reserves and dedications as Community land under the LG Act. As Crown Land Manager, Council has all the functions that a local council has under the LG Act for Community land, including leasing and licencing. Crown land must be managed consistent with the gazetted reserve purpose/s and in accordance with a Plan of Management.

Fig. 3 Council Managed Community and Crown Land Map





#### 2.6 Submerged Land

Community and Crown land parcels within the City of Parramatta LGA both includes and adjoins tidal and non-tidal waterways. Over time the physical boundaries of these submerged lands may change position through natural processes of erosion and accretion that affect the size and shape of adjoining public land.

The tidal sections of Duck and Parramatta Rivers are tributaries of Sydney Harbour and are vested in Transport for NSW (TfNSW) who manage the land below the Mean High Water Mark (MHWM) on behalf of the NSW Government. Any infrastructure, occupation or use of these tidal waterways requires the consent of TfNSW as landowner.

The majority of non-tidal waterways below the top of bank' within the City of Parramatta LGA comprise of Crown land. However, the non-tidal section of the Parramatta River in the Parramatta CBD between Charles and O'Connell Street weirs has been vested under Council ownership and managed as Community land under this CCLPoM.

## 2.7 Land Not Under This CCLPoM

Public land not subject to this CCLPoM includes:

- land classified as 'operational' under the LG Act
- Community and Crown land subject to a specific Plan of Management (Refer to Section 2.8: Other Plans of Management)
- public land (including Crown) owned and/or managed by other entities (Refer to Section 2.9: Land Owned and/or Managed by Other Entities).

# 2.8 Other Plans of Management

Plans of Management for Community and Crown land can comprise either of the following:

- a generic plan which covers multiple sites that share similar values to ensure consistent management
- O a significant area plan which covers a particular site where management issues and values may be more complex and require a site-specific focus
- a geographic plan which covers a particular area such as a river or creek foreshore, bushland corridor, or similar.

There are currently no other plans of management applying to Council managed Community or Crown land at the time of adoption of the CCLPOM. However, it is recognised that there may be a need to develop future specific Plans of Management for land currently included due to unique characteristics or management issues. This generic CCLPoM will require future amendment to exclude land subject to any subsequently adopted specific Plan of Management.

#### 2.9 Land Owned and/or Managed by Other Entities

The City of Parramatta LGA also includes publicly accessible land that is not managed by Council. This land is managed on behalf of the NSW Government by other entities or is privately owned and is not subject to this CCLPoM, as outlined in Table 3: Land Owned or Managed by Other Entities.

Table 3: Land Owned or Managed by Other Entities

Land	Entity
Bidjigal Reserve	Crown Lands Ministerial Corporation
Duck and Parramatta Rivers (Tidal)	Transport for NSW
Former Rifle Range (within Darling Mills Creek Reserve)	Commonwealth of Australia
Muirfield Golf Course	Muirfield Golf Club
Oatlands Golf Course	Oatlands Golf Club
Parramatta Park	Greater Sydney Parklands
Rosehill Gardens Racecourse	Australian Turf Club
Sydney Olympic Parklands	Sydney Olympic Park Authority
Western Sydney Stadium	Venues NSW





Plans of Management must comply with all relevant legislation and environmental planning instruments that apply to the use of Community and Crown land. This section describes the legislative and policy framework applying to the land covered under this CCLPoM.

#### 3.1 Local Government Act 1993

The LG Act provides the legal framework for local government in NSW. It aims to ensure strong, healthy and prosperous local communities through the following guiding principles:

- o provide strong and effective representation, leadership, planning and decision-making.
- o carry out functions in a way that provides the best possible value for residents and ratepayers.
- O plan strategically, using the integrated planning and reporting framework, for the provision of effective and efficient services and regulation to meet the diverse needs of the local community.
- apply the integrated planning and reporting framework in carrying out their functions so as to achieve desired outcomes and continuous improvements.
- work co-operatively with other councils and the State government to achieve desired outcomes for the local community.
- manage lands and other assets so that current and future local community needs can be met in an affordable way.
- work with others to secure appropriate services for local community needs.
- o act fairly, ethically and without bias in the interests of the local community.
- O be responsible employers and provide a consultative and supportive working environment for staff.

It also prescribes the following decision-making and community participation principles:

- o recognise diverse local community needs and interests.
- o consider social justice principles.
- consider the long term and cumulative effects of actions on future generations.
- o consider the principles of ecologically sustainable development.
- O decision-making should be transparent and decision-makers are to be accountable for decisions and omissions.
- o actively engage with their local communities.

Community land must be managed according to the provisions of the LG Act and the Local Government (General) Regulation 2021. These prescribe specific provisions for the management and use of public land, being that which is owned by or under the control of Council. This includes classification as either 'Community' or 'Operational' land (Refer to Section 2.2: Land Classification).

Community land is required to be further categorised, based upon its characteristics and intended use/s. The LG Act also prescribes that all Community land is to be managed in accordance with a Plan of Management in addition to any other legislation regulating the use of the land.

A Plan of Management must also address specific requirements under the LG Act as outlined below in **Table 4: LG Act Plan of Management Requirements**.

Table 4: LG Act Plan of Management Requirements

LG Act Provision	Generic	Specific
Identify the category of the land	•	•
Identify the objectives and performance targets	•	•
Identify the means for achieving the objectives and performance targets	•	•
Identify the manner for assessing achievement of objectives and performance targets	•	•
Express authorisation for granting of leases, licences and other estates	•	•
Include a description of the current condition and use of the land and any buildings or other improvements on the land	-	•
Specify the purposes for which the land and any such buildings or improvements will be permitted to be used	-	•
Specify the purposes for which any further development of the land will be permitted, whether under lease or licence or otherwise	-	•
Describe the scale and intensity of any such permitted use or development	-	•
Identify the owner of the land (when non-Council)	•	•
Minimum 28 day public exhibition and 42 day submission periods	•	•
Non-Council landowner notification prior to public exhibition	•	•
Public hearing for land categorisation or re-categorisation of land	•	•
Re-exhibition if substantial amendments are required following public exhibition and/or the public hearing	•	•

#### 3.2 Crown Land Management Act 2016

The CLM Act authorises the Minister to reserve or dedicate Crown land for a public purpose. It must be managed consistent with the principles of Crown land management:

(a) that environmental protection principles be observed in relation to the management and administration of Crown land, and

(b) that the natural resources of Crown land (including water, soil, flora, fauna and scenic quality) be conserved wherever possible, and

(c) that public use and enjoyment of appropriate Crown land be encouraged, and

(d) that, where appropriate, multiple use of Crown land be encouraged, and

(e) that, where appropriate, Crown land should be used and managed in such a way that both the land and its resources are sustained in perpetuity, and

(f) that Crown land be occupied, used, sold, leased, licensed or otherwise dealt with in the best interests of the State consistent with the above principles.

Council Crown land managers are empowered to manage dedicated or reserved Crown land as if it were public land under the LG Act. It must be managed as Community land unless Council has the consent of the Minister to manage as Operational land.

CLM Act Crown land manager requirements are:

- o Land categorisation under the LG Act,
- o Plan of Management adopted under the LG Act,
- O Use/s must be consistent with or ancillary to the dedication or reservation purpose,
- Native title manager advice for plans of management or dealings (leases, licences and other estates).

#### 3.3 Native Title Act 1993

The Native Title Act 1993 (NT Act) recognises the rights and interests of Aboriginal and Torres Strait Islander people in land and waters according to their traditional laws and customs. It prescribes how native title rights are to be recognised and protected, making provisions for establishing or extinguishing native title, as well as dealing with land and waters where native title may not have been extinguished.

Native title rights and interests must be assumed to exist on Crown land unless they have been extinguished, surrendered or determined by a court to no longer exist. Any dealings on Crown land that potentially affect native title, through extinguishment or being inconsistent with the 'continued existence, enjoyment or exercise of native title rights and interests' are defined as 'future acts'.

Any 'future acts' undertaken by Council on Crown land must be valid under the 'future act' provisions of the NT Act, which also specifies procedures that must be followed to ensure compliance. These may include:

- o leases, licences or other estates
- o public buildings and other facilities
- o major earthworks
- o road and other public infrastructure
- o vegetation clearing

The CLM Act requires the written advice of a qualified native title manager to ensure that Council complies with any applicable provisions of native title legislation. This must be obtained prior to granting a lease, licence or other estate, adopting a Plan of Management and some other specified activities on Crown land under Council management.

City of Parramatta 17 of 205

# 3.4 Environmental Planning & Assessment Act 1979

The Environmental Planning & Assessment Act 1979 (EP&A Act) regulates the use and development of all land within NSW and aims to:

- promote the social and economic welfare of the community and a better environment by the proper management, development and conservation of the State's natural and other resources,
- facilitate ecologically sustainable development by integrating relevant economic, environmental and social considerations in decision-making about environmental planning and assessment,
- o promote the orderly and economic use and development of land,
- o promote the delivery and maintenance of affordable housing,
- protect the environment, including the conservation of threatened and other species of native animals and plants, ecological communities and their habitats,
- promote the sustainable management of built and cultural heritage (including Aboriginal cultural heritage),
- o promote good design and amenity of the built environment,
- promote the proper construction and maintenance of buildings, including the protection of the health and safety of their occupants,
- promote the sharing of the responsibility for environmental planning and assessment between the different levels of government in the State,
- provide increased opportunity for community participation in environmental planning and assessment.

This Act prescribes environmental assessment and approval requirements for the development and use of land based upon size, scale and context. These are defined in environmental planning instruments, being State Environmental Planning Policies (SEPPs) and Local Environmental Plans (LEPs).

The assessment and approval pathways that generally apply to development and use of Council managed Community and Crown land are outlined in **Table 5: Planning Pathways and Requirements**.

Table 5: Planning Pathways and Requirements

Planning Pathway	Description	Requirements
Exempt Development	Low impact and / or minor works	No assessment or approval / consent requirements
Permitted Without Consent	Minor public infrastructure and / or facilities	Part 5 Environmental Assessment (Review of Environmental Factors
Permitted With Consent	Major public infrastructure and / or facilities	Part 4 Development Consent

Further details of applicable environmental assessment requirements and planning approval pathways is provided at **Section 5: Land Uses and Infrastructure.** 

#### 3.4.1 State Environmental Planning Policy

A State Environmental Planning Policy (SEPP) is a state level instrument that prescribes planning controls for a specific area, issue or development type. They override Local Environmental Plan provisions in the event of an inconsistency and identify development approval pathways and assessment requirements. There are a number of SEPPs applicable to the management of Community and Crown land within the LGA (Refer to Table 6: Environmental Planning Instruments and Other Legislation).

#### 3.4.2 Local Environmental Plan

A Local Environmental Plan (LEP) is the principle legal instrument that regulates the development and use of land within an LGA. They establish standards through the application of development controls and zoning. Specific objectives apply to each zone that indicate its principal intended use, and also prescribe the types of development / use within the zone that are permitted (with or without consent) or prohibited.

#### 3.5 Other Legislation

Community and Crown land must also be managed in accordance with various other legislative requirements as outlined in the following **Table 6: Environmental Planning Instruments and Other Legislation**.

#### 3.6 Local Strategies, Plans and Policies

Council has a diverse range of adopted strategies, plans and policies which relate to the management of Community and Crown land. These are regularly updated to reflect legislative requirements, community needs and the strategic direction of Council. This CCLPoM is to be implemented in conjunction with these other Council strategies, plans and policies to provide a consistent and coordinated management approach.

A summary of supporting strategies, plans and policies current at time of the CCLPoM adoption are outlined in **Appendix C: References and Supporting Documents.** 

Table 6: Environmental Planning Instruments and Other Legislation

Hierarchy	Title	Community and Crown Land Application
Commonwealth Legislation	Disability Discrimination Act 1992	Aims to eliminate discrimination against persons with a disability, including in relation to goods, services and facilities and access to premises. It prescribes specific provisions for access to or use of public buildings or facilities and the associated path of travel. The design of public facilities and infrastructure on Community and Crown land is to maximise accessibility for persons with a disability.
	Environment Protection and Biodiversity Conservation Act 1999	Prescribes a national approach to environment and heritage protection and biodiversity conservation. It applies to world and national heritage places, migratory species and nationally threatened species and ecological communities defined as 'Matters of National Environmental Significance' (MNES).  Any actions on Community and Crown land that may have a significant impact on one or more MNES or on Commonwealth land require potential assessment and approval under the Act. Council must also consider and implement actions in applicable recovery and threat abatement plans.
	Telecommunications Act 1997	Establishes and regulates carriers' rights and responsibilities when inspecting, maintaining or installing telecommunications facilities such as mobile phone towers, overhead and underground cables.  Telecommunications infrastructure classified as 'low impact' is exempt from requiring Council development consent in accordance with the Telecommunications (Low-impact) Facilities Determination 2018. It also includes provision for the installation and maintenance of telecommunications infrastructure on Community and Crown land.
State Legislation	Aboriginal Land Rights Act 1983	Recognises the traditional ownership of land by Aboriginal people and seeks to compensate them for past dispossession, and to support their social and economic development. Crown land that is not being lawfully used or occupied, and is not needed for an essential public purpose or impacted by Native Title claim under the NT Act is 'claimable land'. The Act empowers Aboriginal Land Councils to lodge claims over Crown land creating an inchoate (unformed) interest.  Any activities or tenure over Crown land should not significantly impact the physical condition of the land or prevent it being transferred should a claim be successful. Council should check for the presence of any undetermined Aboriginal land claims to ensure due diligence when undertaking development or granting leases, licences or other estates over Crown land.

City of Parramatta 19 of 205

Hierarchy	Title	Community and Crown Land Application
State Legislation (Continued)	Biodiversity Conservation Act 2016	Aims to maintain a healthy, productive and resilient environment to support the wellbeing of the community, now and into the future, consistent with the principles of ecologically sustainable development. It identifies threatened species, populations, ecological communities, key threatening processes and provides a framework for assessing, minimising and offsetting the impacts of development and other activities.
		This Act prescribes a 'test of significance' to determine if a development or activity is likely to significantly affect threatened species, populations, ecological communities or their habitats. Any development or activities within or adjacent to Community and Crown land potentially require a 'test of significance' for threatened species, populations or ecological communities that are known to, or are likely to occur within the subject area, to determine whether there are likely to be significant impacts.
	Biosecurity Act 2015	Aims to protect the economy, environment and community from the impacts of pests, diseases, weeds and contaminants. It creates a shared responsibility between government, industry and the community to manage biosecurity risks.  Council has a general biosecurity duty to minimise and prevent biosecurity risks through the management of weeds and preventing the spread of pests and diseases, particularly on Community and Crown land.
	Companion Animals Act 1998	Aims to encourage responsible pet ownership and regulates the management of cats and dogs. It requires that all dogs in any public place (including Community and Crown land) must be under the effective control of their owner by means of an adequate chain, cord or leash. The owner of a dog that defecates in a public place is also required to immediately remove the dog's faeces and properly dispose of them.  It prohibits dogs in the following public places:  O Children's playgrounds and play spaces (within 10 metres)  O Food preparation and consumption areas (within 10 metres)  O Recreation and sport areas declared as prohibited by Council  O Public bathing areas declared as prohibited by Council  O Wildlife protection areas (WPA) declared as prohibited by Council  It also empowers Council to declare off-leash areas, and which are typically located within Community and Crown land.  Council has declared WPAs in core bushland areas for the protection of our unique native animals and their habitats. Cats are prohibited from entering these WPAs and dogs must be on a lead and remain on established tracks.

City of Parramatta 20 of 205

Hierarchy	Title	Community and Crown Land Application
State Legislation	Fire and Rescue Act 1989	Establishes fire districts and requires the NSW Fire Commissioner to take all practicable measures to:
(Continued)		<ul> <li>o prevent and extinguish fires, protect and save life and property in case of fire</li> <li>o protect and save life and property endangered by hazardous material incidents</li> <li>o confine or end fire and hazardous material incidents</li> <li>o render the site of such incidents safe</li> <li>The City of Parramatta LGA is located outside the boundaries of the NSW Rural Fire Service and within the Metropolitan West Zone of Fire and Rescue NSW (except Beecroft Metro East Zone). Council liaises with Fire and Rescue NSW to undertake ecological and pile burns on Community and Crown land as well as attendance at major pollution spills affecting rivers and creeks.</li> </ul>
	Fisheries Management Act 1994	Applies to all waterways within or adjoining Community and Crown land, and aims to:  o conserve, develop and share the fishery resources of the State for the benefit of present and future generations o conserve fish stocks and key fish habitat, protection of marine vegetation (mangrove / saltmarsh) o conserve threatened species, populations and ecological communities of fish and marine vegetation o promote ecologically sustainable development, including the conservation of biological diversity  Protects key fish habitat and marine vegetation (mangroves and saltmarsh). Any activities with the potential to harm (pruning or removal) of marine vegetation, obstruction of fish passage, reclamation or dredging works (defined as excavation or the removal and disturbance of woody debris, snags, gravel beds, cobbles, rocks, boulders, rock bars or aquatic vegetation) within a waterbody requires a permit.
	Geographical Names Act 1966	Regulates the naming of places and features throughout NSW. It establishes the Geographical Names Board (GNB) which is empowered to:  o assign names to places o investigate and determine the form, spelling, meaning, pronunciation, origin and history of any geographical name o determine the application of each name with regard to position, extent or other reference.  The naming of places, facilities and infrastructure on Community and Crown land must be consistent with GNB guidelines.

City of Parramatta 21 of 205

Hierarchy	Title	Community and Crown Land Application
State Legislation (Continued)	Heritage Act 1977	Aims to promote an understanding of and encourage the conservation of heritage in NSW. It establishes the NSW Heritage Council and State Heritage Register to regulate the protection and conservation of items of state heritage significance and archaeological relics. Items of heritage significance include places, buildings, works, relics, moveable objects or precincts in relation to the historical, scientific, cultural, social, archaeological, architectural, natural or aesthetic value of the item/s.  Any works on Community or Crown land with the potential to disturb or excavate archaeology, or with the potential to impact a state listed heritage item or its significance will likely require approval of the NSW Heritage Council.
	National Parks and Wildlife Act 1974	Provides a framework for the protection of Aboriginal heritage places and objects. It is an offence for Aboriginal objects and places to be knowingly harmed, even if unintentionally, unless an exempt activity under the Act. Due diligence must be undertaken prior to the commencement of any works or activities on Community or Crown land:  O Identify whether or not Aboriginal objects are, or are likely to be, present  O Determine whether or not activities are likely to harm Aboriginal objects (if present)  An Aboriginal Heritage Impact Permit (AHIP) is required for any works or activities that are determined to be likely to impact an Aboriginal object or place.
	Protection of the Environment Operations Act 1997	Aims to reduce the impacts of pollution on the environment through the regulation of air / water / land / noise pollution and waste minimisation. It establishes environmental standards and protocols to reduce risks to human health and prevent the degradation of the environment.  Council has a duty to notify the NSW Environment Protection Authority and other relevant authorities of any pollution incidents where there is actual or potential harm to the health and safety of humans or to natural ecosystems. Cleanup and prevention notices can also be issued to a landowner or occupier where activities have caused pollution or have been carried out in an environmentally unsatisfactory manner.
	Public Spaces (Unattended Property) Act 2021	Regulates unattended property in public places to protect safe and enjoyable access to public space. It empowers authorities with enforcement and possession powers for items that pose an access obstruction or safety risk, or are interfering with amenity, including the following classifications:  O Class 1 (Personal) e.g. baggage and recreational equipment (bicycles and kayaks)  O Class 2 (Sharing Service) e.g. shopping trolleys, e-bikes and e-scooters  O Class 3 (Vehicles) e.g. cars, caravans, boats and other trailers  This Act includes provisions for the temporary storage, care, sale and disposal of unattended property and authorities must consider the 'Protocol for Homeless People in Public Places'. It also establishes a specific Code of Practice to for shopping trolleys and other shared services items.

City of Parramatta Community and Crown Land Plan of Management

Hierarchy	Title	Community and Crown Land Application
State Legislation (Continued)	Roads Act 1993	Regulates the use of public roads and applies to unformed road reservations that are managed as public reserve together with adjoining Community and Crown land. Whilst the use of these unclosed roads is not subject to the restrictive Community land provisions under the LG Act, the following activities on such road reserves require the approval of Council as roads authority:  O erect a structure or carry out a work in, on or over a public road O dig up or disturb the surface of a public road O remove or interfere with a structure, work or tree on a public road O pump water into a public road from any land adjoining the road O connect a road (whether public or private) to a classified road
	Rural Fires Act 1997	Aims to manage bushfire risk through prevention mitigation and suppression. It establishes the Rural Fire Service and Bushfire Management Committees.  Council is required to identify and manage bushfire prone land, which is predominantly located on Community and Crown land, under a Bushfire Risk Management Plan. This identifies assets that have potential to be exposed to the impact of bushfires, and assigns specific mitigation strategies to reduce the vulnerability to those assets. Strategies include hazard reduction fuel management, community education and engagement, creation and maintenance of asset protection zones (APZ), management of public access and restrictions on the use of bushland areas during extreme bushfire danger days.
	Smoke-free Environment Act 2000	Bans smoking and the use of e-cigarettes in all enclosed public areas and certain outdoor public areas to protect the community from harmful second-hand tobacco smoke. This includes the following public areas within or adjoining Community and Crown land:  O Within 10 metres of children's play equipment in outdoor public places  Public swimming pools  Spectator areas at sports grounds or other recreational areas used for organised sporting events  Public transport stops and platforms, including ferry wharves, taxi ranks, bus and light rail stops  Within 4 metres of a pedestrian access point to a public building  Commercial outdoor dining areas

City of Parramatta 23 of 205

Hierarchy	Title	Community and Crown Land Application
State Environmental Planning Policy	SEPP (Biodiversity and Conservation) 2021	Chapter 2 (Vegetation in Non-Rural Areas) aims to preserve trees and other vegetation to protect amenity and biodiversity values. It regulates urban vegetation clearing that is not ancillary to development, being:
		Native vegetation above the Biodiversity Offset Scheme (BoS) threshold (Native Vegetation Panel approval)
		O Trees and other vegetation below the BoS threshold where they are protected under a development control plan (Council permit)
		Approval is not required for clearing of vegetation that is:
		o a risk to human life or property
		o dying or dead and not required for native animal habitat
		Pruning or removal of trees or vegetation on Community and Crown land is also exempt from permit requirements under the development control plan where the works are to be undertaken by on behalf of Council.
		Chapter 6 (Water Catchments) aims to ensure the protection and enhancement of regulated catchments including Sydney Harbour. Specific controls are prescribed to protect hydrological and ecological health, views and scenic quality, water quality improvement, public access and recreational use.
		It regulates the development and use of land within the 'Foreshores and Waterways Area' of Sydney Harbour. This generally includes Community and Crown land in proximity to the tidal portions of the Parramatta River and its tributaries.
		Specific provisions apply to certain types of development, such as dredging and boat storage facilities, as well as land identified as the following:
		o Rocky Foreshores and Seagrass Proximity
		O Heritage and Strategic Foreshore Sites
	SEPP (Exempt and Complying Development Codes) 2008	This SEPP prescribes types of low impact development that is able to be undertaken as 'exempt' development or as 'complying' development subject to meeting specified development standards. Whilst the Transport and Infrastructure SEPP provisions prevail to the extent of any inconsistency, this SEPP includes the following exempt development codes applicable to Community and Crown land:
		o Division 1 (General)
		O Division 2 (Advertising and Signage)
		O Division 3 (Temporary Uses and Structures)
	1	

City of Parramatta 24 of 205

Hierarchy	Title	Community and Crown Land Application
State Environmental Planning Policy (Continued)	SEPP (Industry and Employment) 2021	Chapter 3 (Advertising and Signage) prescribes planning controls for signage (including advertising). It aims to ensure:  o compatibility with desired amenity and visual character of an area o provision of effective communication in suitable locations o high quality design and finish  All signage and advertising requires consent, unless permitted as 'exempt development' under an LEP or SEPP.  Advertising is prohibited on environmental (C2), open space (RE1) and waterway (W1) zoned land, being Community and Crown land, with the exception of advertisements at public sporting facilities on public recreation (RE1) land that provides information about the sponsors of the teams or organisations using the sporting facility or about the products of those sponsors (unless permitted under SEPP Transport and Infrastructure 2021).
	SEPP (Resilience and Hazards) 2021	Chapter 2 (Coastal Management) guides development within the coastal zone, which is restricted to tidal waterways and adjoining lands within the LGA. It aims to protect and manage sensitive coastal environments whilst managing risks from coastal hazards and specifies development controls based on a hierarchy of coastal management areas.  Mangrove and saltmarsh vegetation communities are mapped as coastal wetlands. The provisions of this SEPP prevail over other SEPPs where works, other than for environmental protection purposes, are to be undertaken within coastal wetlands.  Chapter 4 (Remediation of land) aims to promote the remediation of contaminated land for the purpose of reducing the risk of harm to human health or any other aspect of the environment. It prescribes that remediation work meets certain standards, as well as consent and notification requirements:  O Category 1 (With Consent)  Category 2 (Without Consent)  SEPP (Transport and Infrastructure) 2021 permits 'environmental management works' by or on behalf of Council without consent and prevails over this SEPP for Category 1 remediation works. Council is therefore permitted to undertake remediation works on Community and Crown land without consent subject to the prescribed standards and notification requirements.
	SEPP (Transport and Infrastructure) 2021	Chapter 2 (Infrastructure) aims to facilitate the effective statewide delivery of public infrastructure. It empowers Council, as a public authority, to undertake a range of development as 'exempt' or 'permitted without consent'. Whilst 'exempt' development has no approval or assessment requirements under the EP&A Act, any development 'permitted without consent' requires an environmental assessment (Review of Environmental Factors) under Part 5.  Any type of development not specified within this SEPP will likely require Part 4 approval and assessment under the LEP. Refer to Section 5.2 (Environmental Planning Instruments).

City of Parramatta Community and Crown Land Plan of Management





# **Basis for Management**

# 4.1 Council Vision and Objectives

The Community Strategic Plan identifies the vision for the City of Parramatta to be:

'Sydney's Central City: sustainable, livable, and productive - inspired by our communities.'

This is to be achieved through six key goals developed in partnership with the community:

Fair	We can all benefit
	from the opportunities
	our City and
	neighbourhoods offer

Accessible We can all take park and get to where we want to go

Green	We value our
	environment

**Welcoming** We foster belonging and celebrate culture and diversity

**Thriving**We are a nation-leading
City with prospering
communities and
industries

**Innovative** We champion new ideas to create a better future

#### 4.2 Community and Crown Land Management Goals

Council aims to achieve the following Community and Crown land management goals:

- Comply with legislative requirements for Community and Crown land under the LG Act and CI M Act
- Maximise the diversity of opportunities provided by and capacity of Community and Crown land to meet the growing needs and expectations of the community
- Provide a consistent decisionmaking framework to guide the sustainable and best-practice management of Community and Crown land
- Protect and enhance natural areas in recognition of their cultural, ecological, aesthetic, recreational, educational and scientific values
- Expressly authorise leases and licences over Community and Crown land for purposes consistent with community values and core objectives.

#### 4.3 Community Values

Values are what the community feel are important about a place and are essential considerations in the management of Community and Crown land. Incorporating a values-based approach to Community and Crown land management will ensure that it meets current and future community needs and expectations. Research and ongoing community engagement and feedback have identified the following key values:

- o natural settings including shade trees, bushland and habitat
- places and facilities to walk, exercise, and train or compete for sport
- free and accessible places for people of all ages and abilities
- clean waterways and good water quality
- well-maintained places free from waste, weeds and pests, antisocial behaviour and vandalism.

A Social Return on Investment (SROI) assessment of Council parks and sportsgrounds also highlighted the following values:

- Access to quality green open space is beneficial for physical and mental health and wellbeing
- Green open space improves social connections and supports the development of vibrant communities by providing a place for activity and opportunities to interact
- Accessible and safe green open spaces foster active play, which is associated with physical, cognitive and social benefits for children
- Residents in high rise dwellings benefit from the provision of accessible green space.

#### 4.4 Land Categorisation

The management of Community and Crown land in accordance with the CLM Act and LG Act is governed by the categorisation of the land, and the core objectives of the assigned land category/s. Community and Crown land is required to be categorised as one of the following under the LG Act:

- o Park
- Sportsground
- o General Community Use
- o Area of Cultural Significance
- o Natural Area

Land categorised as Natural Area is to be further categorised as:

- o Bushland
- o Wetland
- o Escarpment
- Watercourse
- o Foreshore

This categorisation is based upon land use and/or physical characteristics of the land. It must be in accordance with the guidelines prescribed in the Local Government (General) Regulation 2021 (Refer Table 7: Land Categorisation Guidelines and Core Objectives).

The categorisation of Council managed land subject to this CCLPoM is detailed in Appendix D: Community and Crown Land Schedule.

Some Community and Crown land has diverse characteristics and / or functions, such as bushland adjacent to a sporting field. To ensure a consistent management approach, it is appropriate for separate categories to be assigned to different portions of such parks and reserves. Where multiple categories apply these are clearly delineated in Appendix F: Multiple Category Maps.

#### 4.5 Core Objectives

Council must manage Community and Crown land in accordance with the core objectives for the applicable land category as prescribed under the LG Act (Refer Table 7: Land Categorisation Guidelines and Core Objectives). Council has identified more specific objectives to address identified management issues and achieve performance targets consistent with these core objectives. These are detailed in Table 17: Performance Targets and Actions in Section 7: Strategy and Action Plan.

Council has not currently categorised any Community or Crown Land as an 'Area of Cultural Significance' within this CCLPoM. Any land subsequently identified with potential Aboriginal, aesthetic, archaeological, historical, technical or research significance will be considered for future categorisation as an 'Area of Cultural Significance' and will require a specific Plan of Management.

These areas will continue to be covered by this CCLPoM until a specific Plan of Management has been adopted; no works shall take place within any declared areas (except for maintenance or public safety) pending a site specific Plan of Management.



Table 7: Land Categorisation Guidelines and Core Objectives

Category	<b>Guidelines (1)</b> Local Government (General Regulation) 2021	Core objectives (2) Local Government Act 1993
Natural Areas	Regulation 102	Section 36E:
	Land whether or not in an undisturbed state, possesses a significant geological	o conserve biodiversity and maintain ecosystem function in respect of the land, or the feature or habitat in respect of which the land is categorised as a natural area
	feature, geomorphological feature, landform, representative system or other	o maintain the land, or that feature or habitat, in its natural state and setting provide for the restoration and regeneration of the land
	natural feature or attribute that would be sufficient to further categorise the	o provide for community use of and access to the land in such a manner as will minimise and mitigate any disturbance caused by human intrusion
	land as bushland, wetland, escarpment, watercourse or foreshore.	o assist in and facilitate the implementation of any provisions restricting the use and management of the land that are set out in a recovery plan or threat abatement plan
Sportsground	Regulation 103	Section 36F:
	Land is used or proposed to be used primarily for active recreation involving	o encourage, promote and facilitate recreational pursuits in the community involving organised sports and informal sporting activities and games
	organised sports or the playing of outdoor games.	o ensure that such activities are managed having regard to any adverse impact on nearby residences
Park	Regulation 104	Section 36G:
	Land which is, or proposed to be, improved by landscaping, gardens or the provision of non-sporting equipment and facilities, for use mainly for passive or active recreational, social, educational and cultural pursuits that not unduly intrude on the peaceful enjoyment of the land by others.	<ul> <li>encourage, promote and facilitate recreational, cultural, social and educational pastimes and activities</li> <li>provide for passive recreational activities or pastimes and for the casual playing of games</li> <li>improve the land in such a way as to promote and facilitate its use to achieve the other core objectives for its management</li> </ul>
General	Regulation 106	Section 36I:
Community Use	Land that may be made available for use for any purpose for which community land may be used, whether by the public at large or by specific sections of the public.	<ul> <li>o promote, encourage and provide for the use of the land, and to provide facilities on the land, to meet the current and future needs of the local community and of the wider public:</li> <li>» in relation to public recreation and the physical, cultural, social and intellectual welfare or development of individual members of the public, and</li> <li>» in relation to purposes for which a lease, licence or other estate may be granted in respect of the land (other than the provision of public utilities and works associated with or ancillary to public utilities).</li> </ul>

City of Parramatta

Community and Crown Land Plan of Management

Category	<b>Guidelines (1)</b> Local Government (General Regulation) 2021	Core objectives (2) Local Government Act 1993
Natural Areas:	Regulation 107	Section 36J:
Natural Areas: Bushland	Land contains primarily native vegetation and that vegetation:  i) is the natural vegetation or a remainder of the natural vegetation of the land, or  ii) although not the natural vegetation of the land, is still representative of the structure and / or floristics of the natural vegetation in the locality.  Such land includes:  (a) bushland that is mostly undisturbed with a good mix of tree ages, and natural regeneration, where the understorey is comprised of native grasses and herbs or native shrubs, and that contains a range of habitats for native fauna (such as logs, shrubs, tree hollows and leaf litter), or  (b) moderately disturbed bushland with some regeneration of trees and shrubs, where there may be a regrowth area with trees of even age, where native shrubs and grasses are present in the understorey even though there may be some weed invasion, or  (c) highly disturbed bushland where the native understorey has been removed, where there may be significant weed invasion and where dead and dying trees are present, where there is no natural	
	invasion and where dead and dying trees	

Category	<b>Guidelines (1)</b> Local Government (General Regulation) 2021	Core objectives (2) Local Government Act 1993
Natural Areas:	Regulation 108	Section 36K:
Wetland	Land includes marshes, mangroves, backwaters, billabongs, swamps, sedgelands, wet meadows or wet heathlands that form a waterbody that is inundated cyclically, intermittently or permanently with fresh, brackish or salt water, whether slow moving or stationary.	<ul> <li>protect the biodiversity and ecological values of wetlands, particularly their hydrological environment (including water quality and water flow), flora, fauna and habitat value of the wetlands</li> <li>restore and regenerate degraded wetlands</li> <li>facilitate community education in relation to wetlands, and community use of wetlands, without compromising the ecological values of wetlands</li> </ul>
Natural Areas:	Regulation 109	Section 36L:
Escarpment	Land that includes such features as a long cliff-like ridge or rock, and significant or unusual geological, geomorphological or scenic qualities.	<ul> <li>protect any important geological, geomorphological or scenic features of the escarpment</li> <li>facilitate safe community use and enjoyment of the escarpment</li> </ul>
Natural Area:	Regulation 110	Section 36M:
Watercourse	Land includes any stream of water, whether perennial or intermittent, flowing	o manage watercourses so as to protect the biodiversity and ecological values of the instream environment, particularly in relation to water quality and water flows
	in a natural or artificial channel, and associated riparian land or vegetation.	o manage watercourses so as to protect the riparian environment, particularly in relation to riparian vegetation and habitats and bank stability
		o restore degraded watercourses
		o promote community education, and community access to and use of the watercourse, without compromising the other core objectives of the category
Natural Area:	Regulation 111	Section 36N:
Foreshore	Land situated on the water's edge forming a transition zone between the aquatic and terrestrial environment.	<ul> <li>maintain the foreshore as a transition area between the aquatic and the terrestrial environment</li> <li>protect and enhance all functions associated with the foreshore's role as a transition area</li> <li>facilitate the ecologically sustainable use of the foreshore, and to mitigate impact on the foreshore by community use</li> </ul>

Council must manage Community and Crown land in accordance with these core objectives. Any activities or uses of the land should be consistent with the core objectives for that category of land. **Table 17: Performance Targets and Actions** details additional objectives to address management issues and achieve performance targets to support these core objectives.

City of Parramatta 31 of 205





### **Land Uses and Infrastructure**

#### 5.1 Activities and Infrastructure

Significant population growth and increasing urban densities will require Council to maximise the capacity of Community and Crown land to meet the growing needs of our diverse community. This will necessitate the provision of high quality infrastructure and facilities that can accommodate multiple uses and have the flexibility to adapt to changing community needs and participation trends.

Council aims to support and encourage a diversity of infrastructure and uses to maximise the activation and enjoyment of Community and Crown land. This CCLPoM permits a broad range of activities and facilities as outlined in Table 11: Authorised Infrastructure and Use Purposes.

Any infrastructure or use of Community and Crown land must be in the public interest and compatible with the carrying capacity and intended function of the subject land as well as the wider surrounding community and environmental context. They will be assessed on a case-by-case basis to ensure consistency with the following requirements (where applicable):

- Land category core objectives (Refer Table 7)
- Environmental planning instruments (Refer Tables 8-10)
- Authorised purposes (Refer Tables 11-16)
- Performance targets and actions (Refer Table 17)
- Council strategies, plans and policies (Refer Appendix C)

Community and Crown land infrastructure and use will also be subject to environmental assessment requirements prescribed in the applicable environmental planning instruments under the EP&A Act as illustrated in **Figure 4: Environmental Assessment Pathways.** 

Exempt development or development permitted without consent will still be subject to other legislative approvals or permits where applicable. Landowners consent and / or notification may also be required for any proposed new infrastructure on land not under Council ownership.

	Exempt Development	Permitted WITHOUT Consent	Permitted WITH Consent
Level of Approval and Assessment	None	Part 5 (REF)	Part 4 (DA)
Potential Impact	Low	Moderate	High

Fig. 4 Environmental Assessment Pathways

#### 5.2 Crown Land Public Purposes

The CLM Act also requires that any activities or infrastructure on Crown land must be:

- O consistent with the dedication or reservation purpose/s
- o incidental or ancillary to the dedication or reservation purpose/s
- o purpose/s authorised by the CLM Act or other legislation

Additional purposes can also be authorised for Crown land where it is in the 'public interest' and not likely to 'materially harm' its use for the existing purpose/s. This includes the following considerations:

- proportion of the area of the land that may be affected
- frequency and duration of the impacts of those activities (if the activities will be intermittent)
- degree of permanence of likely harm and in particular whether that harm is irreversible
- o current condition of the land
- geographical, environmental and social context of the land

#### 5.3 Environmental Planning Instruments

Environmental planning instruments guide the development and use of Community and Crown land in addition to the CLM Act and LG Act. These include both State Environmental Planning Policies (SEPPs) and Local Environmental Plans (LEPs). SEPPs relate to specific planning matters and generally apply at a state or regional level versus a LEP that guides landuse within an LGA. In the event of an inconsistency, the provisions of a SEPP will prevail over an LEP.

Activities and infrastructure on Community and Crown land which satisfies the 'exempt development' or 'permitted without consent' provisions under a SEPP or LEP will not require consent under Part 4 of the EP&A Act. However, development 'permitted without consent' will require an environmental assessment to be undertaken in accordance with Part 5 of the EP&A Act.

#### 5.3.1 SEPP Transport and Infrastructure 2021 (TISEPP)

TISEPP prevails over a LEP and empowers Council, as a public authority, to undertake a range of activities and infrastructure 'without consent' or as 'exempt development'. The types of development prescribed by the TISEPP are outlined in **Table 8: TISEPP Permissible Development Purposes**. Development for purposes authorised under the TISEPP must meet the specified development standards.

Any activities or infrastructure on Community and Crown land that is not prescribed under the TISEPP will generally require assessment under the LEP. They will also be subject to any other applicable legislative requirements and approvals (Refer Section 3: Legislative and Planning Framework).

Table 8: TISEPP Permissible Development Purposes

Division	Permitted WITHOUT Consent	EXEMPT Development
Emergency Services Facilities and Bushfire Hazard Reduction	bushfire hazard reduction     emergency services facilities	o asset protection zones o fire trails
Flood Mitigation	o causeways o embankments and levees o detention basins o floodgates o seawalls	
Parks and Reserves	o amenities (including toilets and change rooms) o carparks (single storey) o cycleways and pedestrian pathways o demolition of buildings (other than heritage items) o environmental management works (bush regeneration, wetland and erosion protection, contamination remediation) o food preparation and related facilities o irrigation systems o landscaping (including landscape structures or features such as art work) o lighting o maintenance depots o pedestrian bridges o portable lifeguard towers o recreation areas and recreation facilities (outdoor), but not including grandstands o roads o ticketing facilities o viewing platforms (>100m2) o visitor information centres, information boards and other information facilities	<ul> <li>barbecues and bins</li> <li>bicycle-related storage facilities (including bicycle racks and other bicycle parking facilities)</li> <li>environmental management works (bush regeneration, wetland and erosion protection, contamination remediation)</li> <li>handrail or vehicle barriers</li> <li>play equipment (including softfall)</li> <li>portable lifeguard towers (&lt;20m2)</li> <li>ramps, stairways or gates</li> <li>routine maintenance of:         <ul> <li>playing fields and other infrastructure</li> <li>landscaping</li> <li>access roads</li> </ul> </li> <li>seats and picnic tables</li> <li>shelters and shade structures</li> <li>sporting facilities (including goal posts sight screens and fences)</li> <li>temporary structures</li> <li>ticketing machines and park entry booths</li> <li>viewing platforms (&lt;100m2)</li> <li>walking tracks and raised walking paths (including boardwalks)</li> </ul>

City of Parramatta 34 of 205

Division	Permitted WITHOUT Consent	EXEMPT Development
Research and Monitoring Stations	o environmental monitoring facilities (air, contamination, noise, water, weather)	
Soil Conservation Works	o acid sulfate o erosion o salinity	
Stormwater Management Systems	<ul> <li>aqueducts and stormwater channels</li> <li>artificial wetlands</li> <li>detention basins</li> <li>drainage channels and pipes</li> <li>dredging (sediment removal)</li> <li>embankments</li> <li>pumping stations</li> <li>riparian management</li> <li>sediment ponds</li> <li>stormwater reuse schemes</li> </ul>	cathodic protection systems     emergency or routine maintenance     (including removal of litter, silt or debris,     access tracks)     macrophyte harvesting     pipeline flushing, repairs, relining     safety fencing and gates     temporary structures (single storey only)
Waterway or Foreshore Management Activities	o foreshore access ways     instream management or dredging to rehabilitate aquatic habitat or to maintain or restore environmental flows or tidal flows for ecological purposes     riparian corridor and bank management (including erosion control, bank stabilisation, resnagging, weed management and revegetation)	
Wharf or Boating Facilities	o boating navigation o emergency response facilities o jetties o wharves	
General Exempt Development		o access ramps o awnings, canopies, pergolas o building alterations (internal / external) o bush regeneration works o car parks (at-grade) o decks o demolition of buildings / structures (<250m2) o fences o flagpoles o hoardings and scaffolding o investigations (geotechnical and other testing) and surveying o landscaping (paving, turfing, access tracks) o lighting o portable offices and sheds o retaining walls (<2m above / <1m below) o security cameras o signs (identification, directional, community information, safety) o temporary signs (event advertising / sponsorship) o water tanks

City of Parramatta 35 of 205

#### 5.3.2 Parramatta Local Environmental Plan 2023

The Parramatta Local Environmental Plan 2023 (PLEP) regulates the development and use of land within the LGA. It prescribes development controls and zoning to reflect land characteristics and principal intended use/s. Any use or development of land must be consistent with the objectives for the zone, and permissible with or without consent, or is otherwise prohibited (unless permitted under a SEPP). The PLEP land zones and associated objectives relevant to Community and Crown land are outlined below.

Table 9: PLEP Landuse Zones and Objectives

Zone	Objectives of zone
RE1 - Public Recreation	<ul> <li>to enable land to be used for public open space or recreational purposes</li> <li>to provide a range of recreational settings and activities and compatible land uses</li> <li>to protect and enhance the natural environment for recreational purposes</li> <li>to conserve, enhance and promote the natural and cultural heritage value of parks and open space in the zone</li> <li>to create opportunities to use riverfront land for public recreation</li> </ul>
C2 - Environmental Conservation	<ul> <li>to protect, manage and restore areas of high ecological, scientific, cultural or aesthetic values</li> <li>to prevent development that could destroy, damage or otherwise have an adverse effect on those values</li> </ul>
W1 - Natural Waterways	<ul> <li>to protect the ecological and scenic values of natural waterways</li> <li>to prevent development that would have an adverse effect on the natural values of waterways in this zone</li> <li>to provide for sustainable fishing industries and recreational fishing</li> <li>to provide for cultural and scientific study of natural waterways</li> <li>to enable works associated with the rehabilitation of land towards its natural state</li> </ul>
W2 - Recreational Waterways	<ul> <li>to protect the ecological, scenic and recreation values of recreational waterways</li> <li>to allow for water-based recreation and related uses</li> <li>to provide for sustainable fishing industries and recreational fishing</li> <li>to enable works associated with the rehabilitation of land towards its natural state</li> </ul>

Any activities or infrastructure permitted under a SEPP 'without consent' or as 'exempt development' will not be subject to the consent provisions of the PLEP. However, Community and Crown land infrastructure or uses should be consistent with the objectives and permissible purposes for the applicable land zone as outlined in **Table 10**: **PLEP Permissible Development Purposes**.

City of Parramatta 36 of 205

Table 10: PLEP Permissible Development Purposes

Permitted WITHOUT Consent	Permitted WITH Consent		Prohibited
RE1 - PUBLIC RECREAT	ION		
<ul><li>o environmental protection works</li><li>o flood mitigation works</li></ul>	O boat launching ramps O boat sheds O boat sheds O building and business O community facilities O environmental facilities O information and education facilities O recreation facilities (major) O information and education facilities O recreation facilities (outdoor)	<ul> <li>restaurants or cafes</li> <li>roads</li> <li>take away food and drink premises</li> <li>water recreation structures</li> </ul>	Any other development
C2 - ENVIRONMENTAL	CONSERVATION		
<ul><li>o environmental protection works</li><li>o flood mitigation works</li></ul>	o environmental facilities o roads		O business premises O hotel or motel accommodation O industries O multi dwelling housing O recreation facilities (major) O residential flat buildings O restricted premises O retail premises O seniors housing O service stations O warehouse or distribution centres O any other development
W1 - NATURAL WATER	WAYS		
<ul><li>o environmental protection works</li><li>o flood mitigation works</li></ul>	O environmental facilities O roads		O business premises O hotel or motel accommodation O industries O multi dwelling housing O recreation facilities (major) O residential flat buildings O restricted premises O retail premises O seniors housing O service stations O warehouse or distribution centres O any other development
W2 - RECREATIONAL V	WATERWAYS		
<ul><li>o environmental protection works</li><li>o flood mitigation works</li></ul>	O boat launching ramps O boat sheds O charter and tourism boating facilities O community facilities O environmental facilities O information and education facilities O jetties O kiosks O marinas O mooring pens O moorings O passenger transport facilities	O recreation areas O research stations O roads O water recreation structures O wharf or boating facilities	o industries o multi dwelling housing o residential flat buildings o seniors housing o warehouse or distribution centres o any other development

Table 11: Authorised Infrastructure and Use Purposes

Category	Park	Sportsground	General Community Use	Natural Area
USES				
Active casual and unorganised recreation (e.g. ball games)	<b>✓</b>	✓	✓	
Alcohol-free zones	✓	✓	✓	✓
Biodiversity stewardship agreements and carbon sequestration initiatives	✓			✓
BMX and mountain biking	✓	<b>√</b>	✓	√ (fire trails only)
Bush regeneration works (including bushcare)	✓		✓	✓
Ceremonies (e.g. weddings) and private celebrations (e.g. parties)	✓	✓	✓	✓
Children's play	✓	✓	✓	✓
Commercial filming and photography	✓	✓	✓	✓
Community based interest group gatherings (social, cultural, entertainment, recreational or educational purposes) e.g. childcare, youth and aged services, etc.	✓	<b>✓</b>	✓	
Community gardening	✓		✓	
Cycling and non-motorised recreational vehicles (e.g skateboarding, rollerblading, scooters)	✓	✓	✓	(shared pathways only)
Dog off-leash areas	✓	✓		
Environmental education, scientific study, surveys and monitoring	✓	✓	✓	✓
Events, festivals, parades, concerts (all musical genres), performances (including film and stage), markets, fairs, fetes, exhibitions, busking and similar gatherings	✓	✓	✓	
Fire hazard reduction and ecological burns	✓			✓
Guided walks and tours	✓	✓	✓	✓
Helicopter and hot air balloon landings (including filming or emergency services)	✓	✓	✓	
Informal social gatherings including picnics and barbeques	✓	✓	✓	✓
Low-impact sporting and recreational activities and events (e.g. kayaking, orienteering)	✓	✓	✓	✓
Organised sport and recreation activities compatible with on-site facilities (e.g. pools, fields, courts)	✓	✓	✓	

Category	Park	Sportsground	General Community Use	Natural Area
Passive casual and unorganised recreation (e.g. walking, kites)	$\checkmark$	✓	✓	✓
Public addresses (speeches)	$\checkmark$	✓	✓	✓
Recreational equipment hire (e.g. bikes, boats, canoes, kayaks)	✓	✓	✓	✓
Small scale commercial activities ancillary to or compatible with the primary landuse or function (e.g. restaurants or café/kiosk areas including seating and tables, clubhouse kiosk, dance, personal trainers, fitness classes etc.)	✓	<b>√</b>	<b>√</b>	
Sporting or event clubhouse uses including kiosk, amenities, storage, meeting spaces	$\checkmark$	✓	✓	
Swim classes, fitness and health classes including aqua aerobics, recreational and competitive swimming and diving, organised water sports		✓	✓	
Temporary access (including utilities, emergency services, adjoining properties)	✓	✓	✓	✓
Wildlife protection areas				✓
INFRASTRUCTURE				
Advertising related to approved uses / activities or temporary events (e.g. banners, A-frames)	✓	✓	✓	
Amphitheatres, performance stages, rotundas	$\checkmark$	✓	✓	
Ancillary sporting facilities (e.g. grandstands, scoreboards, sight screens, ball screens, fencing)		✓	✓	
Cafés, kiosks or refreshment areas (including external seating), mobile cafes and coffee carts	✓	✓	✓	
Car parking and access roads (associated with site use/s)	$\checkmark$	✓	✓	✓
Community facilities for a range of social, cultural, entertainment, recreational or educational purposes (e.g. childcare centres, scout and guide halls, community centres)		<b>√</b>	✓	
Community gardens (including garden beds, sheds, greenhouses, pergolas, composting)	✓		✓	
Community meeting rooms		✓	✓	
Dog off-leash areas	✓	✓		
Energy saving initiatives e.g. solar lights and solar panels	✓	✓	✓	✓
Fencing, bollards, gates	✓	✓	✓	✓
Floodlighting (including fields and courts)		✓	✓	
Heritage and cultural interpretation, public art	✓	✓	✓	✓
Informal active recreation facilities (e.g. exercise equipment, skateboard/rollerblade, bike paths, bike racks, multi-use courts, croquet greens, tennis walls, cricket nets)	<b>√</b>	<b>√</b>	✓	

Category	Park	Sportsground	General Community Use	Natural Area
Jetties, wharves, boat launching ramps	✓		✓	✓
Leisure and aquatic facilities and indoor sports centres		✓	✓	
Licenced clubs associated with sporting or recreation organisations e.g. bowling		✓	✓	
Litter control devices (including litter booms, trash racks, gross pollutant traps)	✓	✓	✓	✓
Multi-use courts (half or full size)	✓	✓	✓	
Nurseries (including Council and community)	✓		✓	
Pathways, trails, boardwalks, bridges, steps, balustrades, observation / viewing platforms	✓	✓	✓	✓
Pavilions and sporting amenities buildings (including change rooms, shower / toilet facilities, meeting rooms, equipment storage areas)		✓	✓	
Picnic and barbeque facilities, seats, tables, shade structures, bins, drinking fountains	✓	✓	✓	✓
Play equipment	✓	✓	✓	✓
Public security lighting (e.g. carparks, pathways)	✓	✓	✓	√ (wildlife friendly)
Public toilets	✓	✓	✓	
Safety and security devices (e.g. CCTV cameras)	✓	✓	✓	✓
Sculptures, monuments, park entrance and water features	✓	✓	✓	✓
Signage (interpretive, security, traffic, name, regulatory, sponsorship, temporary event)	✓	✓	✓	✓
Sportsfields (e.g. cricket, football, track and field athletics, baseball, softball) and courts (e.g. basketball, volleyball, badminton, tennis, hockey, netball)		✓		
Storage sheds or similar (including sport, community events, bush regeneration, maintenance purposes)	✓	✓	✓	✓
Temporary shipping containers (community and sporting group equipment storage) and site sheds or works compounds (equipment and plant storage)	✓	✓	✓	
Water quality and stormwater management structures	✓	✓	✓	✓
Water quality control ponds, silt traps, drainage structures, artificial wetlands	✓	✓	✓	✓
Water sensitive urban design initiatives (e.g. stormwater harvesting, rain gardens, swales, bioretention basins)	✓	<b>✓</b>	✓	✓

It is important to note that some authorised uses require a permit from Council under the LG Act (Refer Section 5.6: Activity Approvals).

### 5.4 Aboriginal Land Rights and Native Title

Native title rights and interests must be assumed to exist when carrying out activities or infrastructure on Crown land, unless they have been extinguished, surrendered or determined by a court to no longer exist. Where it is proposed to construct or establish a public work on reserved or dedicated Crown land (where native title is not extinguished), Council is required to notify representative Aboriginal and Torres Strait Islander bodies, registered native title bodies corporate and registered native title claimants in relation to the land in accordance with the NT Act.

A 'public work' is defined as any of the following that are constructed or established by or on behalf of the Crown, or a local government body or other statutory authority of the Crown, in any of its capacities:

- » a building, or other structure (including a memorial), that is a fixture; or
- » a road, railway or bridge; or
- » a well, or bore, for obtaining water; or
- » any major earthworks (being earthworks whose construction causes major disturbance to the land or to the bed or subsoil under waters).

Crown land may also be subject to undetermined Aboriginal land claims, which create inchoate (unformed) interest. Any activities or infrastructure on Crown land that will significantly impact the physical condition of the land (or prevent it being transferred should a claim be successful), will potentially need consent from the claimant Land Council. A check for the presence of any undetermined Aboriginal land claims should be carried to ensure due diligence when carrying out activities or infrastructure on Crown land.

#### 5.5 Maintenance and Minor Works

Council undertakes regular ongoing maintenance activities and minor improvements within Community and Crown land. This includes natural assets, such as trees and vegetation, as well as built assets ranging from buildings to minor infrastructure. Activities involve routine maintenance, such as mowing and weed removal, as well as asset renewal, such as fencing or playground replacement. The carrying out of these low impact activities and minor infrastructure provision is generally permitted to be undertaken as 'exempt development' under the TISEPP, and are valid as 'low impact' future acts under the NT Act or do not impact native title.

#### 5.6 Activity Approvals

Section 68 of the LG Act requires that approval must be obtained from Council to undertake the following activities on Community and Crown land:

- o engage in a trade or business
- O direct or procure a theatrical, musical or other entertainment for the public
- construct a temporary enclosure for the purpose of entertainment
- o for fee or reward, play a musical instrument or sing
- set up, operate or use a loudspeaker or sound amplifying device
- deliver a public address or hold a religious service or public meeting

Approvals for the use of Community and Crown land for short-term and temporary events are undertaken by Councils booking office. Any use is subject to compliance with Council policies and is individually merit assessed to ensure it is in the public interest and compatible with the carrying capacity and intended function of subject land as well as the wider surrounding community and environmental context.

#### 5.7 Short-term and Temporary Use

Council supports and encourages the use of Community and Crown land for temporary and short-term activities and events of various sizes and scale. The PLEP permits the temporary use of Community and Crown land **WITH CONSENT** 'if the use does not compromise future development of the land, or have detrimental economic, social, amenity or environmental effects on the land'.

This applies to 'any temporary purpose for a <u>maximum</u> period of 52 days (whether or not consecutive days) in <u>any period of 12 months</u>.' Development consent must not be granted unless Council is satisfied that the temporary use (including any associated structures):

- will not prejudice the subsequent carrying out of development on the land
- will not adversely impact on any adjoining land or the amenity of the neighbourhood
- will not adversely impact on environmental attributes or features of the land, or increase the risk of natural hazards that may affect the land
- o will be removed and the site be restored to a satisfactory condition at the end of the use period

City of Parramatta 41 of 205

#### 5.8 Temporary Events

Temporary uses and structures for community events are also permitted as **EXEMPT development** under SEPP (Exempt and Complying Development Codes) 2008. These are subject to the general requirements for exempt development and the specific standards prescribed in the SEPP to ensure no unreasonable occupation of Community or Crown land.

Table 12: Temporary Uses and Structures

Division	Section	Purpose
Division 2 (Exempt and Complying Development)	Section 1.16	General Requirements for Exempt Development
	Subdivision 1	General Requirements for Temporary Uses and Structures
Division 3 (Temporary Uses and Structures	Subdivision 4	Filming
Exempt Development Code)	Subdivision 7	Tents, Marquees or Booths (Community Events)
	Subdivision 9	Stages or Platforms (Community Events)

All structures and uses permitted as 'exempt development' for community events on Community and Crown land will require the consent of Council and approval under Section 68 of the LG Act.

#### 5.9 Drones or Remotely Piloted Aircraft

The Civil Aviation Safety Authority (CASA) regulates flying of drones and other Remotely Piloted Aircraft (RPA) in Australia. These regulations apply when drones and other RPA are within airspace, with Council regulating the launching and landing of these aircraft from Council land. Council is able to control and enforce the use of drones and other RPAs within land under its management. Any use of drones or RPAs on Community and Crown land will be subject to Council approval (Refer Section 5.6: Activity Approvals). Any approved use will be required to comply with all applicable CASA regulations and requirements.

#### 5.10 Advertising & Signage

Signage and advertising has the potential to significantly impact visual amenity and public enjoyment of Community and Crown land. The provision of temporary and permanent advertising and signage on public land is therefore restricted subject to the provisions of the following environmental planning instruments.

**Table 13: Signage Planning Controls** 

Environmental Planning Instrument	Section	Purpose
CERR (F	Division 2	Advertising and Signage Exempt Development Code
SEPP (Exempt and Complying Development Codes) 2008	Subdivision 10	Community Notice and Public Information Signs
	Subdivision 11	Temporary Event Signs
SEPP (Industry and Employment) 2021	Chapter 3	Where not exempt under SEPP Exempt and Complying Codes
SEPP (Transport and Infrastructure) 2021	Schedule 1	Temporary Event and Community Information Signs

Notwithstanding any exempt development provisions, all advertising and signage on Community and Crown land will require Council approval as landowner or manager. It will only be permitted where there are no significant impacts on the amenity, visual quality, environmental sensitivity or heritage significance. Advertising signage will generally not be permitted on land categorised as Natural Area (Bushland, Escarpment and Watercourse and Wetland).





# Leases, Licences and Other Estates

#### 6.1 What are Leases, Licences & Other Estates

Leases, licences and other estates (such as easements) formalise the use of Community and Crown land by individuals, groups and organisations. The LG Act prescribes strict provisions under which Council has the authority to grant tenure over Community and Crown land to ensure reasonable ongoing availability for public use.

The maximum allowable period for Council to grant leases and licences on Community (and Crown) land under the LG Act is 30 years (requires ministerial approval if exceeds 21 years). These must be for purposes expressly authorised in a plan of management and consistent with the applicable land category core objectives. Community (and Crown) land may only be leased or licensed by Council if public notice is given, unless exempted under the LG Act.

#### 6.2 Leases

A lease is a contract between Council as a land owner or manager, and another entity, granting that entity a right to occupy a defined area for a specified period of time. Leases have the potential to restrict public access to and use of Community and Crown land as they generally facilitate exclusive occupation and use.

Council will only consider the lease of land covered by this CCLPoM consistent with the following criteria:

- there is a clear reason for granting a lease, and the lease purpose is consistent with the intended use of the land (e.g. a community services provider may need exclusive occupation and use of a community facility);
- the lessee has made (or intends to make) a significant financial contribution to the land and / or facility (e.g. a cafe operator may propose to fund a new fit-out of the cafe facilities);
- O there is a strong link between the land and / or facility and the proposed lessee (e.g. lease of a childcare centre to a childcare provider).

In addition to the above, the LG Act and accompanying regulation specify some additional permitted uses, such as public infrastructure, which are subject to authorisation under a lease or licence.

#### 6.3 Licences

A licence is a formal non-exclusive agreement between Council, as land owner or manager, and another entity. They do not permit the exclusive use and facilitate a clear and transparent approach to authorising ongoing regular use of Community and Crown land, such as by seasonal sporting groups. Licences are a preferable arrangement as they facilitate multi-use to maximise the capacity of Community and Crown Land to accommodate diverse needs and increasing community demand.

### 6.4 Public Notice and Minister Consent

All proposed leases, licences or other estates (including any option renewal periods) must be publicly notified in accordance with the LG Act. Council must consider all submissions made during the notification period before granting a lease, licence or other estate. Where there has been an objection lodged against a proposed lease or licence greater than 5 years during the notification period, it will also require the consent of the Minister. Any lease or licence exceeding 21 years (including any option renewal periods) will also require the consent of the Minister.

#### 6.5 Crown Land Tenures

Any leases or licences on Crown land must be for uses consistent with or ancillary to the dedication or reservation purpose. Any dealings on Crown land have the potential to impact native title where it has not been extinguished or excluded land. Council is required to obtain the advice of a qualified native title manager prior to the granting of any leases, licences, easements or rights-of-way on dedicated or reserved Crown land. (Refer Section 1.8: Native Title Manager Advice).

# 6.6 Express Authorisation of Leases, Licences & Other Estates

The LG Act requires that any lease, licence or other estate (other than filming or public and private utilities), must be expressly authorised by the applicable Plan of Management. They must also be for purposes consistent with the applicable core objectives and, where applicable, the Crown reservation or dedication purpose.

This CCLPoM expressly authorises Council to grant leases, licences or any other estates over all subject Community and Crown land (Refer Appendix D: Community and Crown Land Schedule) for purposes and uses specified or consistent with those prescribed in Table 15: Authorised, Lease, Licence and Other Estate Purposes.

All proposed leases, licences and other estates for authorised purposes on Community and Crown land will be individually merit assessed in accordance with the following criteria:

- O Council Lease and Licence Policy
- o Level of community benefit
- Consistency with relevant core objectives and reservation or dedication purpose (Crown land)
- Capacity of the land to support the activity
- Valid 'future act' under the NT Act (Crown land)
- Compatibility with CCLPoM performance targets and actions

Activities proposed under a lease or licence may also require development consent, permits or approvals under other legislation.

Council may only grant a lease or licence for a term exceeding 5 years subject to a tender unless it is for a non-profit organisation.

### 6.7 Existing Leases and Licences

All existing leases, licences and other estates on Community and Crown land will remain valid. Any renewals will be assessed in accordance with the CCLPoM. There are no current leases or licences over Crown land at the time of adoption.

#### 6.8 Subleasing

Any subleasing of Community or Crown land must be for a purpose consistent with the existing lease or for purposes authorised under the LG Regulation.

Lease Purpose	Authorised sublease
Sporting club	Refreshment kiosks
	Dances
	Private parties
Bowling club	Croquet

**Table 14: Authorised Subleases** 

#### 6.9 Easements

The LG Act authorises Council to grant 'other estates' over Community Land for the purposes outlined in Table 15: Authorised, Lease, Licence and Other Estate Purposes. These typically include infrastructure and access easements for both public and private benefit. Council will only consider private easements over Community land subject to the following criteria:

- o no feasible alternatives
- no impact on threatened species, ecological communities, populations or their habitats
- no impact on public infrastructure or native vegetation
- o no impact on public access to and enjoyment of public land
- o market based fees and charges

The CLM Act requires that any easements over Crown Land are to be in the public interest. This CCLPoM does not authorise private easements over Crown Land without Ministers consent.

### 6.10 Casual and Short-Term Licences

The LG Act permits Council to grant licences for short-term or casual purposes, including:

- o public performances
- playing of a musical instrument, or singing, for fee or reward
- o engaging in a trade or business
- o playing of a lawful game or sport
- o delivery of a public address
- commercial photographic sessions
- picnics and private celebrations e.g. weddings and family gatherings
- o filming sessions
- transport of waste, building materials and equipment for adjoining building works (existing road or fire trail only).

The CLM Act also empowers Council as Crown land manager to grant temporary licences for up to one year.

This CCLPoM expressly authorises the short-term or casual use of all subject Community and Crown land for a period of up to 12 months for purposes specified or consistent with those listed in **Table 16: Authorised Casual and Short-Term Uses.** 

Short term or casual use is subject to no likely significant:

- o physical damage to public land or infrastructure
- adverse impact on nearby residents, wildlife or native vegetation

Short-term or casual licences are exempt from public notification requirements only if the use or occupation involves:

- O no erection of any permanent building or structure
- o no more than 3 consecutive days for one-off events and activities
- no more than 3 consecutive days (excluding weekends) for a duration of up to 12 months for reoccurring events and activities.

Table 15: Authorised Lease, Licence and Other Estate Purposes

Purpose	Park	Sportsground	General Community Use	Natural Area
Leases				
Ancillary commercial or retail uses associated with a facility e.g. sale of sporting goods		✓	✓	
Aquatic and indoor sporting facility management e.g. swimming pools, leisure centres, indoor courts		✓	✓	
Cafes, kiosks, restaurants (including seating and tables)	✓	✓	✓	
Children's services e.g. childcare, pre-school, playgroups, before and after school care, vacation care			✓	
Community clubs and services e.g. scouts and guide halls, mens sheds, youth and senior citizens centres, service clubs, volunteer organisations			✓	
Community gardens	✓		✓	
Emergency services operations e.g. SES	✓	✓	✓	
Licenced sporting and community recreation clubs (including bars and restaurants) e.g. bowling clubs		✓	✓	
Monitoring stations e.g. air quality	✓	✓	✓	✓
Outdoor sporting facility management e.g. fields, croquet greens, tennis courts		✓	✓	
Recreational equipment hire e.g. bicycles, boats, canoes	✓	✓	✓	✓
Telecommunications facilities and public utility infrastructure	✓	✓	✓	
Water access facilities e.g. jetties, pontoons, wharves	✓	✓	✓	✓

Purpose	Park	Sportsground	General Community Use	Natural Area
Licences				
Cafes, kiosks, coffee carts and food trucks (including seating and tables)	✓	✓	✓	
Childrens services e.g. childcare, pre-school, playgroups, before and after school care, vacation care			✓	
Community clubs and services e.g. scouts and guide halls, mens sheds, youth and senior citizens centres, service clubs, volunteer organisations			✓	
Community gardens	✓		✓	
Educational activities e.g. community classes, workshops	✓	✓	✓	✓
Markets	✓	✓	✓	
Organised recreational activities e.g. personal trainers, fitness and dance classes	✓	✓	$\checkmark$	
Outdoor sporting facility management e.g. fields, croquet greens, tennis courts		✓	✓	
Recreational equipment hire e.g. bicycles, boats, canoes	✓	✓	$\checkmark$	
Scientific research, surveys and monitoring	✓	✓	✓	✓
Sport training and competition (including clubhouses and canteens)		✓		
Telecommunications facilities and public utility infrastructure	✓	<b>✓</b>	✓	
Water access facilities e.g. jetties, pontoons, wharves	✓	<b>✓</b>	✓	✓
Other Estates				
Biodiversity conservation or stewardship agreements				✓
Carbon farming or sequestration projects				✓
Public utilities infrastructure	✓	✓	✓	✓
Underground connections (including pipes, conduits or similar) to public utilities by adjoining properties	$\checkmark$	✓	$\checkmark$	✓

Table 16: Authorised Casual and Short-Term Uses

Purpose	Park	Sportsground	General Community Use	Natural Area
Broadcasts and filming (including television and movies)	✓	✓	✓	<b>✓</b>
Ceremonies and private celebrations e.g. weddings, parties	$\checkmark$	✓	✓	
Community events and gatherings (including festivals, displays, carnivals, exhibitions, fairs, markets, shows)	✓	✓	✓	
Concerts, demonstrations, public speeches and other performances (including singing or playing musical instruments)	✓	✓	✓	
Commercial photography	✓	✓	✓	✓
Environmental education activities and workshops	$\checkmark$		✓	<b>√</b>
Drones and other remotely piloted aircraft (filming or research only)	✓	✓	✓	✓
Fireworks (professional only)	$\checkmark$	✓	✓	
Fitness training, classes and other commercial recreational activities e.g. dog obedience, personal trainers	✓	✓	✓	
Helicopter or hot-air balloon landings (filming or emergency services only)	$\checkmark$	✓	✓	
Inflatable amusement devices e.g. jumping castles	$\checkmark$	✓		
Informal social gatherings e.g. picnics	$\checkmark$	✓	✓	✓
Low-impact recreational activities and events e.g. guided walks, kayaking, orienteering	✓	✓	✓	✓
Markets and other appropriate trading activities e.g. auctions	✓	✓	✓	
Organised recreational events and activities e.g. parkruns	✓	✓		
Research and surveys e.g. market, scientific	✓	✓	✓	<b>✓</b>
Sport training, competition and events e.g. gala days, school carnivals		✓	✓	
Temporary access (including utilities, emergency services, adjoining properties)	✓	✓	✓	<b>√</b>





### Strategy and Action Plan

#### 7.1 Performance Targets and Actions

The LG Act prescribes core objectives for each land category (Refer **Table 7: Land Categorisation Guidelines and Core Objectives**) to guide the sustainable management and use of Community and Crown land. It also requires that a Plan of Management includes:

- o objectives and performance targets
- means by which Council proposes to achieve the objectives and performance targets
- manner in which Council proposes to assess performance with respect to objectives and performance targets

Council will aim to achieve the core objectives for each land category through managing Community and Crown land in accordance with performance targets to address identified management and use issues. These performance targets will be implemented and monitored as reasonably required through the actions and indicators outlined in **Table 17: Performance Targets and Actions**.



**Table 17: Performance Targets and Actions** 

Performance Target	Means to Achieve (Actions)	Performance Assessment
ACCESS & CONNECTIVITY		
Encourage and facilitate sustainable access to Community and Crown land	<ul> <li>Ensure all Community and Crown land has clear information and regulatory signage</li> <li>Promote access to Community and Crown land and facilities for all groups and individuals within the community</li> <li>Provide opportunities for all members of the community to participate in events and activities conducted on Community and Crown land</li> <li>Maximise accessibility of pathways on Community and Crown land for all members of the community (except natural area tracks)</li> </ul>	<ul> <li>Number of visitors</li> <li>Number of community events / activities and participants</li> <li>Number of facility user groups</li> </ul>
Provide adequate opportunities for people with disabilities to access Community and Crown land	<ul> <li>Identify and implement suitable opportunities to provide access for wheelchairs and those with reduced mobility to and within Community and Crown land</li> <li>Incorporate Disability Discrimination Act 1992 (DDA) requirements into facilities and infrastructure on Community and Crown land</li> </ul>	O Number of DDA compliant facilities upgraded
Expand and enhance the blue-green grid on Community and Crown land	<ul> <li>Improve and promote links between Community and Crown land through tree planting, signage, landscaping, pedestrian and cycle pathways</li> <li>Liaise with adjoining councils and government agencies to maximise connections with regional trails, walking and cycling networks</li> </ul>	Number of connections achieved     Number of improvements undertaken
Improve opportunities for community members that traditionally face difficulties in accessing Community and Crown land	<ul> <li>Provide resources translated into different languages to promote access to Community and Crown land by culturally and linguistically diverse (CALD) groups</li> <li>Support and encourage emerging and non-traditional groups to participate in social, cultural and recreational activities on Community and Crown land</li> </ul>	O Number of translated resources developed
Public access to and use of Community and Crown land is provided on a fair and equitable basis	<ul> <li>Ensure all approved activities and events comply with relevant policies and legislation</li> <li>Permit leases, licenses and other estates on Community and Crown land in accordance with the applicable community land category and provisions of the LG Act</li> <li>Ensure leases, licences and other estates are granted only where there is demonstrated community benefit and/or significant infrastructure improvements</li> <li>Regularly monitor leases and licences to ensure compliance with terms and conditions</li> <li>Ensure all advertising and signage complies with legislation and Council regulations</li> <li>Ensure fencing and signage minimises community perception of inappropriate alienation of Community and Crown land</li> <li>Maintain a fair and equitable booking system for Community and Crown land</li> </ul>	Number of non-compliance incidents reported     Number of complaints or service requests received

City of Parramatta

Community and Crown Land Plan of Management

Performance Target	Means to Achieve (Actions)	Performance Assessment
Restrict access to areas of sensitive vegetation and threatened species habitat to ensure their protection and conservation	<ul> <li>Rationalise existing unmarked tracks and provide clear signposted walking trails to encourage visitors to keep to the defined routes</li> <li>Restrict vehicular access to designated car-parking areas (except for maintenance, fire control and emergency purposes)</li> <li>Ensure the location and use of tracks and pathways do not have an adverse impact on areas of sensitive vegetation and threatened species habitat</li> </ul>	Number of signposted track routes maintained     Number of incidents of abandoned vehicles or damage to natural areas reported
BIODIVERSITY & ECOLOGY		
Protect native flora and fauna and their habitats	<ul> <li>Ground-truth remnant native vegetation and threatened species habitat on Community and Crown land</li> <li>Protect all native vegetation and wildlife on Community and Crown land</li> <li>Implement relevant provisions of the EPBC Act and BC Act in managing Community and Crown land</li> <li>Maintain and restore remnant native vegetation using appropriately qualified contractors in accordance with legislative requirements and best practice techniques</li> <li>Implement 'Saving our Species" strategy actions for threatened ecological communities, species and populations</li> <li>Maintain an indigenous seedbank through local seed collection and propagation</li> <li>Utilise locally indigenous species when undertaking planting or re-vegetation in or adjacent to natural areas</li> <li>Ensure involvement in regional environmental and biodiversity committees and assist with the development and implementation of conservation actions</li> <li>Actively control identified soil and other pathogens to minimise their spread e.g. Myrtle rust</li> </ul>	<ul> <li>Area of native vegetation protected</li> <li>Percentage of bushland actively managed</li> <li>Number of locally indigenous species planted</li> </ul>
Reduce edge effects on Community and Crown land from adjoining private properties	<ul> <li>Facilitate provision of community weed education and awareness, particularly for residents adjoining Community and Crown land</li> <li>Liaise with adjoining properties to undertake coordinated weed control and mitigation</li> <li>Undertake regular weed inspections and enforce biosecurity duty requirements of the Biosecurity Act 2015</li> </ul>	Number of weed complaints received     Number of weed inspections undertaken
Improve terrestrial and aquatic habitat value and connectivity	<ul> <li>Maintain and expand locally indigenous vegetation plantings in riparian corridors to provide a buffer zone to improve stream health and increase fauna habitat and movement</li> <li>Enhance natural linkages such as creeklines and riparian corridors</li> <li>Ensure re-vegetation projects incorporate the retention of logs and tree hollows for fauna habitat</li> <li>Undertake regular fauna surveys to monitor the effectiveness of re-vegetation corridors</li> <li>Remove obstacles to aquatic fauna movement, retain large woody debris and investigate fish ladders to provide breeding opportunities and increase waterway biodiversity</li> <li>Record native flora and fauna sightings on Community and Crown land</li> </ul>	<ul> <li>Number of locally indigenous species planted</li> <li>Number and diversity of native fauna recorded (species richness)</li> </ul>

City of Parramatta Community and Crown Land Plan of Management

Performance Target	Means to Achieve (Actions)	Performance Assessment
Maintain and enhance biodiversity on Community and Crown land	<ul> <li>Ensure development and use of Community and Crown land is undertaken in an ecologically sensitive manner to minimise potential adverse impacts</li> <li>Maximise the retention and protection of existing mature trees (particularly hollow-bearing) on Community and Crown land</li> <li>Expand native vegetation and plant additional trees utilising locally indigenous species to increase habitat and shade</li> <li>Maximise opportunities to provide additional native fauna habitat on Community and Crown land e.g. artificial hollows</li> <li>Regularly monitor weed density and native species richness throughout core bushland reserves</li> </ul>	<ul> <li>Number of trees planted</li> <li>Number of nest boxes installed</li> <li>Number and diversity of native fauna recorded (species richness)</li> </ul>
Reduce aquatic and terrestrial weed populations on Community and Crown land	<ul> <li>Conduct regular targeted treatment of high priority aquatic and terrestrial weeds utilising external contractors and volunteer Bushcare groups</li> <li>Undertake regular weed removal along track edges, riparian corridors and priority ecological communities to prevent the further spread of weeds</li> <li>Encourage community participation in Community and Crown land weed control through involvement in volunteer Bushcare groups</li> </ul>	O Area of bushland actively managed     Number of Bushcare volunteer activities
Increase community participation in the care and custodianship of Community and Crown land	<ul> <li>Promote and expand community involvement in Council's volunteer Bushcare program</li> <li>Support volunteer Bushcare groups through training and resources</li> <li>Encourage and support community and corporate events and workdays to assist in the care and maintenance of Community and Crown land</li> <li>Assist Bushcare and other community groups apply for grant funding for projects on Community and Crown land</li> <li>Encourage schools and local community groups to care for Community and Crown land adjoining their properties through re-vegetation, weed and litter reduction activities</li> <li>Regularly liaise with local community groups regarding the maintenance and management of Community and Crown land</li> <li>Ensure engagement with the community, particularly adjoining properties and volunteer groups, regarding significant Community and Crown land improvement works</li> </ul>	<ul> <li>Number of bushcare volunteers</li> <li>Number of activities / events / workdays undertaken</li> <li>Number of successful grants approved</li> </ul>
Strengthen community appreciation of Community and Crown land	<ul> <li>Encourage community custodianship through education regarding the values of Community and Crown land and negative impacts on these values, such as dumping, litter, weeds, etc.</li> <li>Develop culturally appropriate education material to increase appreciation and understanding of the benefits of Community and Crown land by people of culturally and linguistically diverse (CALD) backgrounds</li> <li>Promote bushland and wildlife awareness and appreciation to local schools, residents, workers and visitors through interpretive materials and programs</li> </ul>	Number of dumping incidents reported     Number of educational resources developed

Performance Target	Means to Achieve (Actions)	Performance Assessment
Increase community awareness of the range of recreational opportunities available in Community and Crown land	<ul> <li>Promote the diversity of active and passive recreational opportunities available on Community and Crown land e.g. brochures, social media, website, etc.</li> <li>Encourage the use of Community and Crown land for Councils school holiday activities program</li> </ul>	Number of visitors recorded     Number of school holiday activities conducted
CONTAMINATION		
Minimise Council liability from land contamination	<ul> <li>Undertake due diligence to assess for potential land contamination prior to accepting the dedication of Community land to Council</li> <li>Ensure that site audit statements confirm land to be dedicated to Council is free of contamination or suitably remediated and 'fit for purpose'</li> <li>Undertake assessment of all development adjoining Community and Crown land in accordance with environmental planning instruments and Council Contaminated Land Policy requirements</li> <li>Protect waterways from Community and Crown land contamination</li> </ul>	<ul> <li>Number of land dedication site investigation reports or audit statements received</li> <li>Number of pollution incidents reported</li> </ul>
Mitigate contamination impacts on Community and Crown land	<ul> <li>Ensure that a risk assessment is conducted of all known contaminated sites on Community and Crown land</li> <li>Maintain and regularly update GIS mapping of all identified Community and Crown land contaminated sites</li> <li>Undertake investigations and remediation of contaminated Community and Crown land identified as moderate to high risk</li> <li>Ensure remediation works are carried out in a manner which will not result in an unacceptable level of risk to human health or the environment</li> <li>Undertake ongoing monitoring of Community and Crown land with identified contamination</li> </ul>	<ul> <li>Number of sites investigated / verified / remediated</li> <li>Number of Environmental Management or Remediation Action Plans implemented</li> </ul>
Minimise the impact of asbestos contamination on Community and Crown land	<ul> <li>Ensure prompt investigation of all reports of asbestos dumping</li> <li>Implement appropriate asbestos control measures and protocols where asbestos is discovered on Community and Crown land</li> <li>Ensure timely removal of all recently dumped asbestos on Community and Crown land</li> <li>Undertake appropriate assessment of Community and Crown land where evidence indicates the presence of legacy asbestos materials within soils</li> </ul>	<ul> <li>Number of asbestos remediated sites implemented</li> <li>Number of asbestos complaints or service requests investigated</li> </ul>

Performance Target	Means to Achieve (Actions)	Performance Assessment
CULTURAL HERITAGE		
Ensure protection and best practice management of potential and known Aboriginal cultural heritage places and objects	<ul> <li>Consult and actively involve Aboriginal organisations, Local Aboriginal Land Councils (LALCs) and traditional custodians in the management of potential and known Aboriginal places and objects</li> <li>Protect Aboriginal heritage places and objects from disturbance by human activities in conjunction with relevant Aboriginal organisations to ensure their ongoing conservation and preservation</li> <li>Manage heritage places and objects of Aboriginal cultural significance in accordance with the National Parks &amp; Wildlife Act 1974, Heritage Act 1977 and the 'Burra Charter'</li> <li>Educate the community on Aboriginal cultural heritage through interpretation on Community and Crown land where appropriate. Location of potential and known Aboriginal places are not to be publicised, except where there is:         <ul> <li>agreement from relevant Aboriginal community members, LALCs and traditional custodians</li> <li>interpretation to promote public knowledge and respect for Aboriginal culture</li> <li>implementation of measures to protect the place from damage</li> </ul> </li> </ul> <li>Undertake a due diligence assessment for all activities with the potential to impact on potential or known Aboriginal heritage:         <ul> <li>Identify whether or not Aboriginal objects are, or are likely to be, present in an area</li> <li>Determine whether an Aboriginal Heritage Impact Permit (AHIP) is required</li> </ul> </li>	<ul> <li>Number of consultations undertaken</li> <li>Number of protection and/or interpretation measures implemented</li> <li>Number of heritage and/or archaeological assessments undertaken</li> </ul>
Ensure protection and best practice management of known and potential Non- Aboriginal cultural heritage	<ul> <li>Conserve and protect heritage elements and structures within Community and Crown land</li> <li>Incorporate interpretation of heritage elements and structures within Community and Crown land</li> <li>Develop and implement conservation management plans for heritage listed Community and Crown land</li> <li>Manage places and items of non-Aboriginal cultural significance in accordance with the Heritage Act 1977 and the 'Burra Charter'</li> <li>Encourage non-destructive research of heritage elements and structures on Community and Crown land</li> <li>Ensure assessments are undertaken prior to commencing works on a heritage item (other than regular maintenance and / or urgent safety activities)</li> <li>Undertake archaeological assessments for all works identified with the potential to disturb, damage or destroy relics as defined under the Heritage Act 1977</li> </ul>	<ul> <li>Number of protection and/or interpretation measures implemented</li> <li>Number of conservation management plans developed</li> <li>Number of heritage and/or archaeological assessments undertaken</li> </ul>

City of Parramatta 55 of 205

Performance Target	Means to Achieve (Actions)	Performance Assessment
DOMESTIC AND PEST ANIMA	LS	
Encourage responsible use of Community and Crown land by pet owners	<ul> <li>Provide and promote designated dog off-leash areas on Community and Crown land</li> <li>Install signage to educate owners of their responsibility to remove faeces and keep their dogs on-leash under adequate control</li> <li>Undertake regular patrols of WPAs to monitor and enforce dog and cat owner compliance</li> <li>Permit dogs on-leash in Community and Crown land (except inside amenities or near playground, BBQ and environmentally sensitive areas)</li> <li>Encourage reporting of off-leash dogs on Community and Crown land (except in designated off-leash areas)</li> <li>Restrict dogs to defined tracks in land categorised as Natural Area</li> <li>Educate cat and dog owners as to their Companion Animals Act 1998 responsibilities</li> <li>Encourage reporting and removal of cats found roaming in WPAs</li> </ul>	Number of off-leash dog areas declared     Number of incidents reported
Reduce impacts of pest animals on native wildlife and their habitat on Community and Crown land	<ul> <li>Control aquatic and terrestrial pest species that significantly impact on native wildlife (such as foxes, rabbits, carp, etc.)</li> <li>Liaise with neighbouring Councils and relevant government agencies to ensure coordinated pest animal control programs</li> <li>Encourage research and implementation of alternative pest animal control programs as new technology becomes available</li> <li>Implement threat abatement plan and pest management strategy actions for pest animals listed as key threatening processes</li> <li>Identify and undertake the removal of exotic bee nests</li> </ul>	<ul> <li>Number of feral animal control programs conducted</li> <li>Number of exotic bee nest removals</li> </ul>
EROSION AND STORMWATER		
Decrease impacts of stormwater on terrestrial and aquatic environments on Community and Crown land	<ul> <li>Provide control systems at stormwater pipe outlets as per best-practice guidelines to reduce erosion, nutrient, sediment and pollution loads into Community and Crown land</li> <li>Implement appropriate stormwater controls prior to undertaking bushland restoration to minimise future impacts</li> <li>Monitor water quality of creeks in accordance with ANZEC guidelines</li> <li>Encourage community reporting of spills or pollution discharges into Community and Crown land to facilitate prompt clean-up and prosecution opportunities</li> <li>Educate the community on the impacts of and actions to prevent erosion and stormwater pollution in Community and Crown land</li> <li>Facilitate creek rehabilitation and improved bank stability by expanding riparian corridors through revegetation, restoration or environmentally engineered solutions</li> <li>Investigate and implement water reuse and recycling systems on Community and Crown land to minimise excess water use</li> </ul>	<ul> <li>Number of gross pollutant traps and litter booms maintained</li> <li>Number of pollution incidents reported</li> <li>Number of creek projects undertaken</li> <li>Number of water reuse systems installed</li> </ul>

Performance Target	Means to Achieve (Actions)	Performance Assessment
Minimise the environmental impacts of development adjoining Community and Crown land	<ul> <li>Ensure implementation of best-practice environmental controls for all developments adjoining Community and Crown land</li> <li>Encourage use of Water Sensitive Urban Design (WSUD) in developments to reduce the quantity and improve the quality of stormwater draining into Community and Crown land</li> <li>Minimise the number of new stormwater outlets into land categorised as Natural Area</li> </ul>	O Number of pollution incidents reported O Number of new stormwater outlets in Natural Areas
FIRE MANAGEMENT		
Minimise bushfire threat and associated risks to life and property adjacent to Community and Crown land	<ul> <li>Undertake all hazard reduction burns in partnership with the NSW Fire Brigades and Rural Fire Service</li> <li>Maintain appropriate asset protection zones for Community and Crown land identified as fire prone</li> <li>Conduct controlled fire burns to reduce fuel loads and stimulate natural regeneration at a frequency consistent with best practice for individual ecological communities</li> <li>Encourage community reporting of suspicious behaviour</li> <li>Maintain and regularly update mapping of fire history to maintain appropriate fire regimes for the various native vegetation communities</li> </ul>	O Number of fire management activities undertaken O Number of asset protection zones maintained
Minimise negative bushfire impacts on Community and Crown land	<ul> <li>Ensure fire management activities avoid damage to any known heritage relics, objects, structures or places</li> <li>Manage controlled burns to minimise impacts on native wildlife, particularly threatened species, ecological communities and populations</li> <li>Undertake pre-burn surveys to identify and relocate sensitive fauna</li> </ul>	Number of fire damage incidents reported     Number of controlled burns undertaken
Recognise the importance of fire in the maintenance and conservation of native vegetation	<ul> <li>O Identify and conduct fire management at intervals appropriate for each identified ecological community to maximise health and species diversity</li> <li>O Ensure planned burns will not significantly impact on the survival of known rare or endangered plants, plant communities or threatened fauna species</li> <li>O Establish reference locations in core bushland reserves to regularly monitor and assess changes and trends in vegetation health and fuel loads</li> </ul>	<ul> <li>Number of fire management activities undertaken</li> <li>Vegetation condition data</li> </ul>

City of Parramatta 57 of 205

Performance Target	Means to Achieve (Actions)	Performance Assessment
LITTER AND DUMPING		
Minimise litter and rubbish dumping on Community and Crown land	<ul> <li>Regularly review rubbish collection facilities and frequency on Community and Crown land in conjunction with user groups</li> <li>Ensure all litter and dumping reports are investigated promptly to maximise opportunities for offender education and prosecution</li> <li>Reduce litter on Community and Crown land, particularly natural areas, to reduce impacts on water quality, wildlife and visual amenity</li> <li>Encourage visitors to keep Community and Crown land clean and tidy by providing waste bins</li> <li>Actively reduce occurrences of dangerous waste materials that have been dumped within and along edges of Community and Crown land</li> <li>Discourage illegal dumping through best-practice design and installation of vehicle barriers</li> <li>Minimise litter and pollutants from Community and Crown land entering waterways</li> </ul>	<ul> <li>Number of complaints or service requests</li> <li>Volume of gross pollutant trap and litter boom rubbish removed</li> <li>Number of bins installed or maintained</li> <li>Number of gross pollutant traps and litter booms maintained</li> </ul>
Increase community awareness of dumping impacts on Community and Crown land	<ul> <li>Undertake community education to increase awareness of the negative impacts of dumping and littering on Community and Crown land</li> <li>Encourage community reporting of littering and rubbish dumping incidents</li> <li>Install clear signage outlining penalties imposed for littering and dumping on Community and Crown land</li> </ul>	O Number of incidents reported
MAINTENANCE		
Community and Crown land is well maintained to standards appropriate for its function and level of use	<ul> <li>Implement a coordinated maintenance program including a schedule of regular inspections on all Community and Crown land</li> <li>Identify maintenance performance targets that reflect levels of use and land category</li> <li>Schedule major maintenance works to occur in 'off-season' to minimise disruption to user groups</li> <li>Ensure all maintenance on Community and Crown land complies with applicable Australian Standards, legislation and best practice techniques</li> </ul>	Number of complaints or service requests     Community satisfaction surveys
Ensure all amenities, playgrounds and other facilities on Community and Crown land are adequately maintained	<ul> <li>Conduct regular inspections and ensure that repairs, renovations and other maintenance is undertaken promptly and in accordance with relevant standards</li> <li>Undertake regular playground inspections and ensure repairs are undertaken promptly</li> <li>Conduct regular inspections of all recreational facilities, including tracks, and ensure required repairs are undertaken promptly to minimise risk and liability</li> <li>Regularly review inspection timeframes for Community and Crown land amenities and infrastructure to ensure the impacts of climate change are minimised</li> </ul>	Number of complaints or service requests     Frequency of inspections

Performance Target Means to Achieve (Actions)		Performance Assessment	
PLANNING			
Maintain consistency between land categorisation and landuse planning	<ul> <li>Ensure environmental planning instrument zoning and land categorisation of Community and Crown land is consistent to adequately reflect its intended purpose and characteristics</li> <li>Ensure all land to be dedicated to Council for open space under Voluntary Planning Agreements (VPAs) or other contributions mechanisms is appropriately zoned and identified as 'public reserve'</li> </ul>	O Area of new public reserves	
Ensure Community and Crown land parcels reflect actual landuse	<ul> <li>Investigate and where appropriate undertake closure of unformed roads adjoining Community and Crown land parcels</li> <li>Consolidate multiple small adjoining Council owned Community land parcels to facilitate more efficient management</li> <li>Acquire and dedicate Community and Crown land for public road where occupied by existing road carriageways</li> </ul>	Number of roads closed or dedicated     Number of parcels consolidated	
Implement ecologically sustainable development principles when undertaking improvements or activation of Community and Crown land	O Ensure compliance with environmental assessment requirements under the EP&A Act for proposed development or activities on Community and Crown land O Develop and implement best-practice mitigation measures to minimise the potential environmental impacts of development and activities on Community and Crown land	O Number of REFs completed	
Maximise community and environmental benefits of Community and Crown land	<ul> <li>Identify and acquire additional land parcels to improve Community and Crown land size and configuration, enhance access and passive surveillance opportunities</li> <li>Identify and rationalise surplus Community land that provides minimal benefit and could be used to fund improvements to nearby higher amenity Community and Crown land</li> <li>Develop and implement masterplans to guide the improvement and activation of significant Community and Crown land</li> <li>Facilitate active and healthy communities through open space and recreation planning based on best practice and evolving trends to adequately meet growing and diverse community needs</li> <li>Undertake regular research on the current and future recreational needs of the community to inform the improvement and upgrade of Community and Crown land facilities</li> </ul>	<ul> <li>O Area of land acquired</li> <li>O Number of masterplans developed</li> <li>O Number of plans / policies / strategies developed</li> </ul>	

City of Parramatta 59 of 205

Performance Target	Means to Achieve (Actions)	Performance Assessment	
RECREATIONAL FACILITIES A	ND USE		
Ensure facilities maximise the capacity of Community and Crown land to meet increasing and diverse community needs	<ul> <li>Ensure facilities and infrastructure on Community and Crown land are high quality and multi-functional to meet a high level of demand, and to adequately accommodate a diversity of uses and evolving trends</li> <li>Permit the development of new facilities and improvements on Community and Crown land to meet identified and evolving community needs subject to consistency with the core objectives of the applicable land category</li> <li>Design sporting infrastructure (fields, amenities, lighting and other facilities) to support shared use by multiple sporting codes and user groups</li> <li>Manage Community and Crown land facilities to maximise use whilst minimising potential conflicts between users and neighbouring properties</li> <li>Incorporate off-road shared pedestrian and cycle pathway connections and associated facilities within Community and Crown land (where appropriate)</li> <li>Maintain and regularly update the spatially linked asset register of facilities and infrastructure on Community and Crown land</li> </ul>	<ul> <li>Value of new facilities or improvements completed</li> <li>Number of visitors recorded</li> <li>Number of complaints or service requests received</li> <li>Number of bicycle trips recorded</li> </ul>	
Ensure facilities and improvements on Community and Crown land facilitate and encourage physical activity	<ul> <li>Provide recreational facilities and landscaping that encourages community use and supports physical activity</li> <li>Incorporate the 'Healthy by Design' principles into the design of facilities and infrastructure on Community and Crown land</li> <li>Promote the range of recreational opportunities available on Community and Crown land</li> <li>Deliver multi-purpose recreational facilities that provide for participation and access by all ages and abilities within the community</li> </ul>	<ul> <li>Value of new facilities or improvements completed</li> <li>Number of program and activity participants recorded</li> </ul>	
Maximise external funding and partnership opportunities to facilitate the activation and improvement of Community and Crown land	<ul> <li>Identify potential additional sources of funding through government grant programs, VPAs, partnerships and other funding mechanisms</li> <li>Prioritise and prepare grant applications based on the level of community benefit and consistent with Council plans and strategies</li> <li>Encourage and support partnerships to improve the activation of Community and Crown Land</li> </ul>	O Number of grant applications or VPAs O Value of grant or VPA improvements completed O Number of partnerships secured	
Provide adequate car parking for Community and Crown land users to minimise impact on local residents	<ul> <li>Provide car parks in or adjacent to Community and Crown land based upon demand levels</li> <li>Ensure car parking on Community and Crown land has adequate signage and restrictions to facilitate availability for visitors and discourage all-day parking by non-users</li> <li>Advocate for carparks to incorporate WSUD, landscaping and lighting to maximise safety and minimise environmental impacts</li> </ul>	<ul> <li>Number of complaints or service requests received</li> <li>Number of disabled parking spaces maintained</li> </ul>	

O Ensure adequate carparking spaces are provided and signposted for persons with a

disability

Performance Target	Means to Achieve (Actions)	Performance Assessment
Minimise the impacts of recreational facilities and activities on the cultural and environmental values of Community and Crown land	<ul> <li>Ensure recreational facilities do not adversely impact on environmentally or culturally significant areas within Community and Crown land</li> <li>Utilise best-practice design, materials and construction techniques for recreational facilities and infrastructure to minimise visual and environmental impacts (particularly Natural Areas)</li> <li>Exclude active sporting and recreational facilities from Community and Crown land categorised as Natural Area</li> <li>Implement mound and landscape buffer zones to minimise inappropriate light spill into adjoining properties and wildlife habitat</li> <li>Ensure floodlighting does not unreasonably interfere with the use and enjoyment of adjoining land</li> <li>Actively monitor floodlighting to ensure only on when sporting facilities are in use and ensure all floodlighting is extinguished immediately following conclusion of organised activities</li> </ul>	Number of complaints or service requests received
Provide high quality and best-practice amenities and recreational facilities on Community and Crown land	<ul> <li>Deliver new and upgraded recreational facilities and infrastructure in accordance with relevant Australian Standards, industry and sustainability best-practice, to reflect increasing community expectations and demand levels</li> <li>New and upgraded amenities buildings, sporting and recreational infrastructure are to adequately incorporate multi-use, security, financial sustainability, storage, aesthetics and resource consumption (energy / water) considerations</li> <li>Provide adequate softfall, shade and seating for visitors at playgrounds on Community and Crown land</li> </ul>	<ul> <li>Value of new facilities and infrastructure completed</li> <li>Number of amenities upgraded</li> <li>Number of playgrounds upgraded</li> </ul>
SAFETY AND RISK MANAGEM	ENT	
Facilitate a safe community perception of Community and Crown land	<ul> <li>Ensure prompt reporting of anti-social behaviour and illegal activities on Community and Crown land to local police</li> <li>Encourage community reporting of inappropriate activities on Community and Crown land to facilitate legitimate use</li> <li>Maximise opportunities for passive surveillance of Community and Crown land through low density plantings along pathway entrances, street and track edges</li> <li>Prohibit the use of glass bottles and discourage consumption of alcohol at sporting events</li> <li>Ensure all hirers and lessees comply with the permit and licence requirements for selling alcohol on Community and Crown land</li> </ul>	Number of antisocial activities or incidents reported

City of Parramatta 61 of 205

Performance Target	Means to Achieve (Actions)	Performance Assessment
Minimise Council exposure to compensation and litigation	<ul> <li>Implement proactive risk management of Community and Crown land through regular inspections of buildings, infrastructure, natural features and surfaces</li> <li>Encourage Council staff to identify potential hazards and quantify the associated level of risk and potential liability</li> <li>Eliminate or minimise safety risks identified on Community and Crown land</li> <li>Ensure tracks and trails are classified and maintained in accordance with relevant Australian Standards</li> <li>Maintain tree canopy in a healthy condition through regular inspections and appropriate remedial action</li> </ul>	<ul> <li>Frequency of asset inspections undertaken</li> <li>Number of complaints or incidents reported</li> <li>Number of remedial actions undertaken</li> </ul>
Provide a safe environment and facilities for recreational activities	<ul> <li>Ensure that recreational water bodies are free of physical hazards to minimise the risk of injury to swimmers</li> <li>Undertake regular testing of aquatic playgrounds and swimming areas to monitor water quality and ensure suitability for recreational use</li> <li>Ensure that all new and upgraded playgrounds comply with current safety standards</li> <li>Maintain and regularly update an asset register for buildings and other significant infrastructure on Community and Crown land</li> <li>Ensure all floodlighting at sporting facilities complies with the relevant Australian Standards for lux levels</li> </ul>	<ul> <li>Frequency of water testing undertaken</li> <li>Number of injuries reported</li> <li>Frequency of asset inspections undertaken</li> </ul>
JNAUTHORISED USE, ENCRO	DACHMENTS AND ADJOINING LAND	
Ensure development on adjoining land does not impact on Community and Crown land	<ul> <li>Ensure adjoining property development applications adequately assess and mitigate potential impacts on Community and Crown land</li> <li>All development landscaping adjoining Community and Crown land is to incorporate the use of non-invasive species (native or indigenous species adjoining Natural Areas)</li> <li>Ensure compliance with and enforcement of development consent conditions imposed to minimise impacts on Community and Crown land</li> <li>Development adjoining waterways is to incorporate minimum best practice Vegetated Riparian Zone (VRZ) widths to provide an adequate buffer zone</li> <li>Ensure development adjoining natural areas incorporate adequate environmental controls consistent with Councils environmental planning instruments</li> </ul>	<ul> <li>Number of development application referrals received</li> <li>Number of complaints or non-compliance incidents reported</li> </ul>

Performance Target	Means to Achieve (Actions)	Performance Assessment
Ensure surrounding private properties are not	O Identify and remove unauthorised uses and encroachments from adjoining private properties on Community and Crown land	Number of encroachments or unauthorised uses reported
encroaching on Community and Crown land	o Encourage volunteer and user groups, residents and visitors to report unauthorised uses and encroachments into Community and Crown land	O Number of encroachments or unauthorised uses removed
	O Notify owners of adjoining properties to request removal of unauthorised structures, objects and materials	
Minimise adverse impacts of Community and Crown	Monitor the impacts of traffic and parking on residential streets surrounding Community and Crown land	O Number of complaints or service requests received
land infrastructure and use	o Encourage good relations between neighbouring properties and user groups	O Number of development compliance issues
on surrounding residents (including fauna in adjoining	O Investigate and implement measures to minimise disturbance to adjoining land e.g. restricted hours of use	reported
bushland)	O Ensure that all maintenance, construction and improvement works incorporate provisions to minimise adverse impacts and disturbance to neighbouring properties and wildlife habitat	
	O Investigate and implement noise and light spill minimisation measures e.g. buffer zones	
	O Ensure sporting groups and other users of Community and Crown land comply with approved hours of use	
Ensure natural areas are not impacted by maintenance of	Identify boundaries between natural areas and other Community and Crown land categories to delineate differing maintenance requirements	Number of complaints or incidents reported
other Community and Crown land categories	o Facilitate communication between Council maintenance and natural areas staff to minimise potential Community and Crown land management conflicts	
-	O Educate Council maintenance staff regarding areas of sensitive vegetation and threatened species habitat to minimise impacts	
	O Minimise run-off and use of chemical fertilisers, pesticides and herbicides in the maintenance of turf cover	

City of Parramatta 63 of 205





This CCLPoM will require periodic review to reflect changing community needs, Council priorities, legislation and policy updates. Council will aim to undertake a review of the CCLPoM at five-year intervals consistent with best practice to ensure Community and Crown land is well managed to provide a safe and engaging environment for community well-being whilst protecting and sustaining the local environment. The community will be provided with an opportunity to participate in any future reviews of the CCLPoM in accordance with the requirements of the LG Act and Council's Community Engagement Strategy.

Council aims to acquire additional land to meet the increasing needs of our growing and diverse community whilst ensuring protection of the natural environment. This will generally be achieved through land dedication to Council as public reserve via VPAs or other development contribution mechanisms, and be subject to future opportunities and resources.

Council may also be appointed to manage additional land owned by other government agencies or Crown land dedicated or reserved for public purposes.

Appendix D: Community and Crown Land Schedule will require regular updates to reflect new acquisitions or dedications of land into Council's ownership and / or land vested under the care, control and management of Council.







### **Appendix**

A: Tables and Figures

B: Abbreviations

C: References and Supporting Documents

D: Community and Crown Land Schedule

E: Land Category Maps

F: Multiple Category Maps



#### **List of Tables**

#### **List of Figures**

Table 1	Plan of Management Requirements	Figure 1	Legislative Requirements
Table 2	Former Plans of Management	Figure 2	CCLPoM Flowchart
Table 3	Land Owned or Managed by Other Entities	Figure 3	Council Managed Community and Crown
Table 4	LG Act Plan of Management Requirements	F: 4	Land Map
Table 5	Planning Pathways and Requirements	Figure 4	Environmental Assessment Pathways
Table 6	Environmental Planning Instruments and Other Legislation		
Table 7	Land Categorisation Guidelines and Core Objectives		
Table 8	TISEPP Permissible Development Purposes		
Table 9	PLEP Landuse Zones and Objectives		
Table 10	PLEP Permissible Development Purposes		
Table 11	Authorised Infrastructure and Use Purposes		
Table 12	Temporary Structures and Uses		
Table 13	Signage Planning Controls		
Table 14	Authorised Subleases		
Table 15	Authorised Lease, Licence and Other Estate Purposes		
Table 16	Authorised Casual and Short-Term Uses		
Table 17	Performance Targets and Actions		



## **Appendix B: Abbreviations**

#### **List of Abbreviations**

Abbreviation	Details						
BGHF	Blue Gum High Forest						
CASA	Civil Aviation and Safety Authority						
CCLPoM	Community and Crown Land Plan of Management						
CLM Act	Crown Land Management Act 2016						
CPW	Cumberland Plain Woodland						
СоР	City of Parramatta Council						
CS	Coastal Saltmarsh						
CSP	Community Strategic Plan						
EP&A Act	Environmental Planning and Assessment Act 1979						
LALC	Local Aboriginal Land Council						
LG Act	Local Government Act 1993						
LGA	Local Government Area						
LEP	Local Environmental Plan						
MHWM	Mean High Water Mark						
MNES	Matters of National Environmental Significance						
PMC	Planning Ministerial Corporation						
NT Act	Native Title Act 1993						
PLEP	Parramatta Local Environmental Plan 2023						
RFEF	River Flat Eucalypt Forest						
SEPP	State Environmental Planning Policy						
SOFF	Swamp Oak Floodplain Forest						
STIF	Sydney Turpentine Ironbark Forest						
TfNSW	Transport for NSW						
VPA	Voluntary Planning Agreement						
WATER	Sydney Water						



#### References

- O City of Parramatta Council (2022), Community Strategic Plan: Butbutt Yura Barra Ngurra
- Crown Land Management Act 2016 (NSW)
- O Crown Land Management Regulation 2018 (NSW)
- o Environmental Planning and Assessment Act 1979 (NSW)
- o Environmental Planning and Assessment Regulation 2021 (NSW)
- o Local Government Act 1993 (NSW)
- O Local Government (General) Regulation 2021 (NSW)
- O Native Title Act 1993 (Cth)
- NSW Department of Planning, Industry and Environment (2019), Native Title Manager Workbook (2nd Edition)
- o NSW Department of Local Government (2000), Practice Note No. 1: Public Land Management
- o NSW Department of Planning and Environment (2023), **Developing plans of management for community land Crown Reserves: Gudeline for Council Crown Land Managers**
- o Parkland Planners (2020), Community and Crown Land Management Issues Paper

City of Parramatta 70 of 205

#### **Council Strategies and Plans**

- o Bushfire Risk Management Plan
- Community Engagement Strategy
- Community Infrastructure Strategy
- o Disability Inclusion Action Plan
- Economic Development Strategy
- Environmental Sustainability Strategy
- First Nations Strategy
- O Lake Parramatta Risk Management Plan
- O Local Strategic Planning Statement
- o Parramatta Bike Plan
- O Parramatta Ways Walking Strategy
- Social Sustainability Strategy
- o Smart City and Innovation Strategy
- o Sportsground Strategy and Action Plan

#### **Local Policies**

- o Asbestos Management Policy
- O Asset Management Policy
- O Commemorative Works and Memorials Policy
- Contaminated Land Policy
- o Corporate Sustainability Policy
- o Filming Applications Policy
- o Floodplain Risk Management Policy
- Homelessness Policy
- Playground Policy
- o Property Lease and Licence Policy
- o Public Art Policy
- Public Tree Protection During Works Policy
- Stormwater Disposal Policy
- Unauthorised Use of Public Land Policy
- Visual Identity Policy

City of Parramatta 71 of 205

### Appendix D: Community and Crown Land Schedule

This schedule identifies the Community and Crown land under Council ownership and / or management and subject to this CCLPoM. It identifies the applicable LG Act land categories and land ownership For consistency of management, operational land and unclosed roads managed as public reserves have also been included. Where multiple categories apply to a park or reserve, reference should be made to the relevant categorisation map for further detail. Where specific plans of management are subsequently adopted by Council for Community and Crown land, they will take precedence over the CCLPoM. Maps have been created for land with multiple categories.

		SUBURB	HERITAGE	THREATENED ECOLOGICAL COMMUNITIES	PARCEL		CROWN RESERVE	CROWN PURPOSE	LOCAL GOVERNMENT ACT CATEGO						RY
MAP ID											USE	NA	TURAL AREAS		
	NAME					LANDOWNER			PARK	SPORTSGROUND	GENERAL COMMUNITY U	BUSHLAND	ESCARPMENT	WATERCOURSE	WETLAND
1	ACACIA PARK	TELOPEA	LOCAL		Lot E DP 36692	СоР			Х						
2	ADDERTON ROAD RESERVE	TELOPEA			Lot 1 DP 128244	СоР			Х						
3	ADINA STREET RESERVE	TELOPEA			Lot 8 DP 28845	СоР			Х						
4	AE2 PARK	ERMINGTON			Lot 312 DP 1187812	СоР			Х						
5	ALAN STREET RESERVE	RYDALMERE			Lot 1 DP 1126501 Lot 11 DP 1212303 Lot 3 DP 1126501	СоР					Х				
6	ALBERT BROWN PARK	ERMINGTON			Lot 2 DP 218433	СоР			Х						
7	ALBERT STREET RESERVE	GRANVILLE			Lot 1 DP 997315 Lot 1 DP 76437 Lot 1 DP 76113 Lot Y DP 412709 Lot X DP 412709 Lot 10 DP 72942	СоР			X						
8	ALFRED STREET RESERVE	PARRAMATTA			Lot 2 DP 1223735	СоР			Х						
9	ALL SAINTS CEMETERY	NORTH PARRAMATTA	LOCAL		Lot 7042 DP 93837	CROWN	60998	Cemetery			Х				
10	ALLAMBIE AVENUE RESERVE	NORTHMEAD			Lot X DP 31032	СоР			Х						
11	ALLAN CUNNINGHAM RESERVE	CARLINGFORD		BGHF	Lot 1768 DP 244156 Lot 38 DP 29030 Lot 53 DP 229570	СоР			Х			Х		Х	
12	ALTONA PLACE RESERVE	NORTH ROCKS			Lot 18 DP 231566 Lot 18 DP 237779 Lot 48 DP 228141	СоР			Х						
13	AMBROSE HALLEN PARK	TOONGABBIE			Lot 17 DP 208589 Lot 2 DP 515928 Lot 63 DP 400778	СоР			Х						
14	ANDERSON PARK	RYDALMERE			Lot 2 DP 28718	СоР			Х						

									LOC	CAL GO	VERN	MENT	ACT C	ATEG	ORY
											USE	NA	TURA	L AREA	AS
MAP ID	NAME	SUBURB	HERITAGE	THREATENED ECOLOGICAL COMMUNITIES	PARCEL	LANDOWNER	CROWN RESERVE	CROWN PURPOSE	PARK	SPORTSGROUND	GENERAL COMMUNITY U	BUSHLAND	ESCARPMENT	WATERCOURSE	WETLAND
15	ANNA MARIA KING PARK	DUNDAS			Lot 1 DP 1280151	СоР			Х						
16	ARCADIAN CIRCUIT RESERVE NORTH	CARLINGFORD			Lot 248 DP 214655	СоР			Х						
17	ARCADIAN CIRCUIT RESERVE SOUTH	CARLINGFORD			Lot 285 DP 223099 Lot 311 DP 223099	СоР			X						
18	ARCHER PARK	MELROSE PARK		CS	Lot 4 DP 602080 Lot 11 DP 814736 Lot 2 DP 579609 Lot 2 DP 622726 Lot 3 DP 543840 Lot 1 DP 528878	СоР					Х	Х			X
					Lots 34 & 35 DP 86234	PMC									
19	ARMAGH PARK	CONSTITUTION HILL			Lot 3110 DP 620686	СоР			X					Х	
20	ADDIING A CADDENG	CONSTITUTION LINE	1004	DEEE	Lot 45 DP 219109 Lot 12 DP 856154	СоР			Х			Х		Х	
20	ARRUNGA GARDENS	CONSTITUTION HILL	LOCAL	RFEF	Lot 7024 DP 1028205	CROWN	51125	Access Public Recreation	x					X	
21	ARRUNGA STREET RESERVE	DUNDAS			Lot 14A DP 29172 Lot 2 DP 853142	СоР			X						
22	ARTHUR PHILLIP PARK	NORTHMEAD			Lot 53 DP 128577	СоР				Х	Х				
23	ARTHUR WRIGHT PARK	WINSTON HILLS			Lot 470 DP 233445	СоР			Х						
24	ATTLEE PLACE RESERVE	WINSTON HILLS			Lot 97 DP 228084	СоР			Х						
25	BACKHOUSIA RESERVE	NORTHMEAD		CPW RFEF	Lot 3 DP 1018885 Lots 115 - 116 DP 225066 Lots 12 - 13 DP 240546	СоР			Х			Х		Х	
				STIF	Part Lot 7018 DP 1031217	CROWN	55447	Public Recreation	X					X	
26	BALAKA DRIVE RESERVE	CARLINGFORD			Lot 67 DP 244575	СоР			X						
27	BALUDARRI WETLAND	PARRAMATTA		CS	Lot 1 DP 1239 Lots 1 - 2 DP 566807 Lot 101 DP 1189711 Lot 5 DP 20765	СоР			x			Х			x
					Lot 141 DP 537053	PMC									
20		DUNDAS VALLEY		DCUE	Lot 1340 DP 32105	СоР						_			
28	BARAYLY PARK	DUNDAS VALLEY		BGHF	Lot 1564 DP 32105	HOUSING						Х		X	

									LOC	AL GO	VERN	MENT	ACT C	ATEGO	RY
											USE	NA	TURA	L AREA	S
MAP ID	NAME	SUBURB	HERITAGE	THREATENED ECOLOGICAL COMMUNITIES	PARCEL	LANDOWNER	CROWN RESERVE	CROWN PURPOSE	PARK	SPORTSGROUND	GENERAL COMMUNITY L	BUSHLAND	ESCARPMENT	WATERCOURSE	WETLAND
29	BARCLAY ROAD RESERVE	NORTH ROCKS			Lot 12 DP 572180 Lot 3 DP 605089 Lot 4 DP 251753 Lot 4 DP 605089	СоР			х		Х				
30	BARNETT PARK	WINSTON HILLS			Lot 53 DP 219495	СоР			X					Х	
					Lot 1 DP 512423 Lot 3 DP 771858 Lot 3 DP 251334 Lot 858 DP 752028	СоР				X					
31	BARTON PARK	NORTH PARRAMATTA			Lot 1 Sec 72A DP 758829 Lot 2 DP 1143061 Lot 42 DP 1260621 Lot 3 DP 1143061 Lot 7039 DP 1101619 Lot 7040 DP 1101617 Lots 859 - 861 DP 752028 Lots 915 - 917 DP 752028 Lot 930 DP 752028	CROWN	78232	Public Recreation		x					
32	BASIL COOK RESERVE	EPPING		BGHF	Lots 9 - 10 DP 202717 Lot 86 DP 28874	СоР			Х						
33	BEACONSFIELD STREET RESERVE	SILVERWATER			Lot 176 DP 6424 Lot 179 DP 6424	СоР			Х					Х	
34	BECK ROAD RESERVE	OLD TOONGABBIE			Lot 39 DP 204380	СоР			Х						
35	BEECROFT RESERVE SOUTH	BEECROFT	LOCAL	STIF	Lots 1 - 2 DP 841495 Lots 10 - 13 DP 1153472 Lot 12 DP 202546 Lot 4 DP 842859	СоР						Х		Х	
					Lot 5 DP 842859	TFNSW									
36	BEECROFT ROAD BUSHLAND	EPPING	LOCAL	STIF	Lot 7314 DP 1156907	CROWN	63568	Public Recreation				X			
37	BELLS ROAD RESERVE	OATLANDS			Lot 9 DP 31034	СоР			X					Х	
38	BELMORE PARK	NORTH PARRAMATTA	LOCAL		Lot 1 DP 724342 Lot 7067 DP 1105464	CROWN	500331	Public Recreation	Х	X				X	
39	BELMORE STREET EAST RESERVE	NORTH PARRAMATTA			Lot 2 DP 629942	СоР					Х				
40	BILL THOMSON RESERVE	PARRAMATTA			Lots 2 - 3 DP 218171	СоР			X						
41	BILL WATSON RESERVE	NORTH ROCKS			Lot 1 DP 14353	СоР			Х						

									LOC	AL GO	VERN	MENT .	ACT C	ATEGO	RY
											USE	NA <sup>-</sup>	TURAI	AREAS	5
MAP ID	NAME	SUBURB	HERITAGE	THREATENED ECOLOGICAL COMMUNITIES	PARCEL	LANDOWNER	CROWN RESERVE	CROWN PURPOSE	PARK	SPORTSGROUND	GENERAL COMMUNITY U	BUSHLAND	ESCARPMENT	WATERCOURSE	WETLAND
42	BINALONG PARK	OLD TOONGABBIE			Lots 1 - 2 DP 998937 Lot 2 DP 501313 Lot 23 DP 210001	СоР				Х					
43	BINGARA ROAD RESERVE	BEECROFT			Lot 47 DP 205869	СоР			X						
44	BIPLANE PARK	ROSEHILL			Lot 1 DP 128372	СоР			Х						
45	BIRK PARK	CONSTITUTION HILL			Lot 10 DP 235046 Lot 25 DP 31352 Lot X DP 31144	СоР			Х						
46	BIRNIE AVENUE RESERVE	LIDCOMBE			Lot 3 DP 589764	СоР			Х						
47	BLANKERS KOEN PARK	NEWINGTON			Lot 465 DP 270336	СоР			Х						
48	BLUE GUM RESERVE	EASTWOOD		BGHF	Lot 4 DP 263448	СоР			Х						
49	BORONIA PARK	EPPING		BGHF STIF	Lot 2 DP 866176 Lot 44 DP 6385 Lot 7 DP 6229 Lot B DP 160976	СоР			x	Х				х	
					Lot 3332 DP 914534 Lot 341 DP 914533 Lot 7013 DP 1123441 (Artificial)	CROWN	88719	Public Recreation	x	x				X	
50	BRADLEY DRIVE RESERVE	CARLINGFORD			Lot 24 DP 217257 Lot 52 DP 215429 Lot 65 DP 224169	СоР			X						
51	BRAY STREET RESERVE	DUNDAS			Lot D DP 36705	СоР			Х						
52	BRETBY PARK	RYDALMERE			Lot 43 DP 36565	СоР			X						
53	BROADOAKS PARK	RYDALMERE			Lot H DP 36567	СоР									
54	BRUCE COLE RESERVE	WINSTON HILLS		CPW	Lot 21 DP 234538 Lot 62 DP 237358	СоР			Х			Х			
55	BRUCE MILLER RESERVE	ERMINGTON			Lot 18 DP 35234 Lot 617 DP 16170	СоР			X						
56	BUCKLEY PARK	WINSTON HILLS		CPW	Lot 1107 DP 237396 Lot 15 DP 224464 Lot 2 DP 236305 Lot 27 DP 841273	СоР						х		Х	
57	BUDGEREE ROAD RESERVE	TOONGABBIE		CPW	Lot 1 DP 528819 Lot 2 DP 863805	СоР								Х	

									LOC	AL GC	VERN	MENT	ACT C	ATEGO	DRY
											USE	NA <sup>*</sup>	TURAL	_ AREA	S
MAP ID	NAME	SUBURB	HERITAGE	THREATENED ECOLOGICAL COMMUNITIES	PARCEL	LANDOWNER	CROWN RESERVE	CROWN PURPOSE	PARK	SPORTSGROUND	GENERAL COMMUNITY	BUSHLAND	ESCARPMENT	WATERCOURSE	WETLAND
58	BUNDILLA FOREST	WINSTON HILLS		CPW RFEF STIF	Lot 257 DP 752058	CROWN	43291	Public Recreation Nature Conservation	х					х	
59	BURAWA RESERVE	BEECROFT		BGHF STIF	Lot 133 DP 203054 Lot 10 DP 232552 Lot 78 DP 205869 Lot 11 DP 236312 Lot 16 DP 214673	СоР						Х		Х	
60	BURLINGTON MEMORIAL PARK	NORTHMEAD			Lot 7001 DP 1028209	CROWN	78509	Public Recreation	Х					х	
61	BURNSIDE GOLLAN RESERVE	OATLANDS		STIF	Lot 124 DP 717999 Lot 15 DP 28280	СоР			Х					Х	
62	BURRA RESERVE	PARRAMATTA			Part Lot 12 Sec 39 DP 758829 Part Lot 3 Sec 39 DP 758829	CROWN	87413	Public Recreation	X						
63	BURUWANG PARK	NEWINGTON			Lot 419 DP 270207	СоР			Х						
64	CABER PARK	WINSTON HILLS			Lot 11 DP 223136 Lot 188 DP 224287 Lot 19 DP 231049 Lot 279 DP 231740 Lots 389 - 390 DP 235664 Lot 476 DP 236732 Lot 510 DP 236732	СоР			X	X					
65	CALANGARA PARK	CARLINGFORD		BGHF	Lot 4 DP 610065	СоР						Х		Х	
66	CARLINGFORD MEMORIAL PARK	CARLINGFORD	LOCAL		Lot 1 DP 128538 Lots 13 - 19 DP 1199740 Lot 2 DP 128538	СоР			X						
67	CARMEN DRIVE RESERVE	CARLINGFORD			Lots 5 - 6 DP 843383	СоР			Х						
68	CAROLINE CHISHOLM PARK	WINSTON HILLS			Lot 4 DP 536289 Lot 8 DP 511942 Lot 808 DP 242955	СоР			Х	Х					
69	CARSON STREET RESERVE	DUNDAS VALLEY			Lots 1 - 3 DP 450012 Lot 105 DP 717360 Lot 14 DP 771447 Lot 17 DP 814472 Lot 3 DP 226524	СоР						Х			
70	CASUARINA PARK	WINSTON HILLS			Lot 224 DP 236997 Lot 230 DP 236997	СоР			X						

									LOC	AL GC	VERN	MENT	ACT C	CATEGO	DRY
											USE	NA	TURAL	L AREA	s
MAP ID	NAME	SUBURB	HERITAGE	THREATENED ECOLOGICAL COMMUNITIES	PARCEL	LANDOWNER	CROWN RESERVE	CROWN PURPOSE	PARK	SPORTSGROUND	GENERAL COMMUNITY USE	BUSHLAND	ESCARPMENT	WATERCOURSE	WETLAND
71	CBD FORESHORE RESERVE	PARRAMATTA	LOCAL	CS	Lot 1 DP 1172250 Lot 1 DP 506760 Lot 1 DP 511521 Lots 1 - 2 DP 592947 Lot 226 DP 1103494 Lots 6 - 7 Sec 26 DP 758829 Lot 4 Sec 26 DP 758829 Lot 3 DP 1230374 Lot 5 DP 533141 Lot 1 DP 575956 Lot 1 DP 58783 Lot 1 DP 69432 Lot 1 DP 732347 Lot 101 DP 1201615 Lot 101 DP 717186 Lot 2 DP 869816 Lot 2 DP 869820 Lot 21 DP 801584 Lot 22 DP 877205 Lot 3 DP 228599 Lots 2 - 3 DP 532539 Lot 3 DP 539427 Lot 4 DP 228599 Lot 4 DP 228599 Lot 502 DP 589375 Lot 56 DP 1107686 Lot B DP 348032 Lot B DP 433896 Lot 1 Sec 26 DP 758829 Lot 100 DP 1172280	СоР			X		X			X	
					Lot 1 DP 188447	TFNSW									
					Lot 41 DP 1115363 Lot 12 DP 1115358 Lot 31 DP 1115365 Lot 21 DP 1115360 Lot 2 DP 877035 Lot 1 DP 615380 Lots 1 - 2 DP 615381	РМС									
					Lot 5 Sec 26 DP 758829	CROWN	60247	Public Recreation	X						
72	CHARLES FRASER PARK	DUNDAS VALLEY		BGHF	Lot 1339 DP 32025	СоР								Х	

									LOC	AL GO	VERN	MENT	ACT C	CATEGO	ORY
										D	TY USE	NA	TURA	L AREA	S
MAP ID	NAME	SUBURB	HERITAGE	THREATENED ECOLOGICAL COMMUNITIES	PARCEL	LANDOWNER	CROWN RESERVE	CROWN PURPOSE	PARK	SPORTSGROUND	GENERAL COMMUNITY	BUSHLAND	ESCARPMENT	WATERCOURSE	WETLAND
73	CHARLES HERBERT RESERVE	NORTHMEAD			Lot 106 DP 1079144	СоР			Х						
74	CHURCH STREET RESERVE	PARRAMATTA			Lot 203 DP 1237698 Lot 1 DP 788637	СоР			Х						
					Lot A DP 333263	TFNSW									
75	COLLETT PARK	PARRAMATTA			Lot 7041 DP 93826	CROWN	61002	Public Recreation	X						
76	COOPERS CREEK RESERVE	WENTWORTHVILLE			Lot 25 DP 227546	СоР			Х					Х	
77	CORRY COURT RESERVE	NORTH PARRAMATTA			Lot 120 DP 260571 Lot 123 DP 849041	СоР			X						
78	COWELLS LANE RESERVE	ERMINGTON		BGHF	Lots 1 - 2 DP 1152360 Lot 7 DP 222496 Lot 27 DP 218433 Lot 47 DP 31538 Lots 13 - 14 DP 228866 Lot 1 DP 30693 Lots 12 - 14 DP 215814 Lot 17 DP 238647 Lot 950 DP 752028 Lot B DP 30999 Lots C - D DP 30464 Lot 3359 DP 1204871	СоР			X		X			X	
79	COWELLS LANE RESERVE EAST	ERMINGTON			Lot 14 DP 205167	СоР			X						
80	COWELLS LANE TENNIS COURTS	ERMINGTON			Lot X DP 163929	СоР				X					
81	COWPER STREET RESERVE	GRANVILLE			Lot 50 DP 1284122	СоР			Х						
82	COX PARK	CARLINGFORD	LOCAL	STIF	Lots 10 - 11 DP 1216207 Lot 7 DP 251661 Lot 72 DP 8767	СоР			X	X	Х	X		Х	
83	CRANDON ROAD RESERVE	EPPING			Lot 25 DP 15049	TFNSW			X						
84	CRIMEA STREET RESERVE	PARRAMATTA			Lot 24 DP 11406	СоР					Х				
85	CROWGEY STREET RESERVE	RYDALMERE		STIF	Lots 154 - 155 DP 12523	СоР						Х		Х	
86	CUMBERLAND PARK	NEWINGTON			Lot 266 DP 270188	СоР			X						
87	DAN MAHONEY RESERVE	NORTH PARRAMATTA			Lot 1 Sec 56 DP 758829 Lot 7052 DP 1050528 Lots 7 - 10 DP 36323 Lot A DP 36323	<b>CROWN</b> CoP	87166	Public Recreation	X					X	

									LOC	AL GO	VERN	MENT	ACT C	ATEGO	RY
											USE	NA	TURAI	AREA	5
MAP ID	NAME	SUBURB	HERITAGE	THREATENED ECOLOGICAL COMMUNITIES	PARCEL	LANDOWNER	CROWN RESERVE	CROWN PURPOSE	PARK	SPORTSGROUND	GENERAL COMMUNITY	BUSHLAND	ESCARPMENT	WATERCOURSE	WETLAND
88	DANDARBONG RESERVE	DUNDAS VALLEY			Lot 1761 DP 244156 Lot 7 DP 29078 Lot 9 DP 230955	СоР			х						
89	DARLING MILLS CREEK RESERVE	NORTH ROCKS	LOCAL	STIF	Lot 1 DP 228581 Lot 1 DP 231731 Lot 1 DP 532028 Lot 10 DP 552022 Lot 101 DP 843949 Lot 104 DP 244687 Lot 110 DP 231410 Lot 13 DP 259292 Lot 161 DP 235992 Lot 170 DP 231764 Lot 18 DP 251899 Lot 1A DP 38846 Lot 2 DP 874618 Lot 20 DP 249559 Lot 27 DP 201763 Lot 29 DP 229528 Lot 3 DP 551292 Lot 36 DP 227779 Lot 36 DP 237863 Lot 432 DP 1009143 Lot 46 DP 249559 Lot 49 DP 229528 Lot 5 DP 231310 Lot 5 DP 231310 Lot 5 DP 263454 Lot 6 DP 1151818 Lot 70 DP 229528 Lot 91 DP 851951 Lot A DP 341537 Lots 14 - 15 DP 842944 Lots 48 - 49 DP 258592 Lots 9 - 10 DP 248626  Lot 3 DP 535964  Lot 41 DP 914607	CoP  PMC  COMMONWEALTH			X			X		X	
90	DAVID HAMILTON RESERVE	EASTWOOD		BGHF	Lots 1 - 6 DP 1171872 Lot 42 DP 15422	CoP			X					Х	$\dashv$
91	DAVID SCOTT RESERVE	EPPING			Lots 46 - 50 DP 8514 Lot 72 DP 8514	СоР			X	Х					

									LOC	AL GO\	/ERNI	MENT	ACT C	ATEGORY
											USE	NA	TURAL	. AREAS
MAP ID	NAME	SUBURB	HERITAGE	THREATENED ECOLOGICAL COMMUNITIES	PARCEL	LANDOWNER	CROWN RESERVE	CROWN PURPOSE	PARK	SPORTSGROUND	GENERAL COMMUNITY (	BUSHLAND	ESCARPMENT	WATERCOURSE
92	DAVIES STREET RESERVE	NORTH PARRAMATTA	LOCAL		Lot 1 DP 516544 Lot 1 DP 998944 Lot 2 DP 626112 Lot 3 DP 516544 Lot 40 DP 597689 Lot 9 DP 219376 Lots 1 - 2 DP 520042	СоР			×					
93	DEAKIN PARK	SILVERWATER			Lot 1 DP 366455 Lot 1 DP 663270 Lot 1 DP 620030 Lots 16 - 20 DP 712004 Lot D DP 14369 Lots 55 - 61 DP 6673 Lots 68 - 73 DP 6673 Lots 5 - 8 DP 712004	СоР			×					х
94	DEAN CRESCENT RESERVE	ERMINGTON			Lot 13 DP 30758 Lot 2 DP 204338	СоР								
95	DENCE PARK	EPPING	LOCAL	STIF	Lots 1 - 2 DP 1083761 Lot 1 DP 441025 Lot B DP 417995 Lot A DP 403412 Lot 7 DP 31589	СоР			Х		х	Х		х
96	DISCOVERY PARK	EPPING			Lot 10 DP 218981	СоР			Х					
97	DIXON PARK	PARRAMATTA			Lots 21 - 23 DP 1346 Lot 25 DP 1346	СоР			Х				Х	
98	DOIG STREET RESERVE	CONSTITUTION HILL			Lot 56 DP 203373	СоР			X					
99	DON MOORE RESERVE	NORTH ROCKS		STIF	Lot 2 DP 588325 Lot 23 DP 228542 Lot 74 DP 228284 Lot 82 DP 573660	СоР			X	Х				
100	DON STEWART PARK	EPPING			Lot 3 DP 739213	СоР			Х					
101	DORIS SARGEANT PARK	OLD TOONGABBIE		CPW	Lots 3 - 4 DP 201064	СоР			X					
102	DOUGLASS AVENUE RESERVE	CARLINGFORD		STIF	Lot 29 DP 224648 Lot 34 DP 221857	СоР			x					
103	DOYLE GROUND	NORTH PARRAMATTA			Lot 100 DP 1253890	СоР				Х				
104	DUDLEY STREET RESERVE	RYDALMERE			Lot 19 DP 203008	СоР								
105	DUNCAN PARK	EPPING	LOCAL		Lot 2 DP 304438 Lots 22 - 23 DP 10098	СоР			X	X				Х

									LOC	AL GC	VERN	MENT	ACT C	CATEGO	PRY
											USE	NA	TURAI	L AREA	S
MAP ID	NAME	SUBURB	HERITAGE	THREATENED ECOLOGICAL COMMUNITIES	PARCEL	LANDOWNER	CROWN RESERVE	CROWN PURPOSE	PARK	SPORTSGROUND	GENERAL COMMUNITY U	BUSHLAND	ESCARPMENT	WATERCOURSE	WETLAND
106	DUNDAS PARK	DUNDAS VALLEY		STIF	Lot 1670 DP 36696 Lot R DP 36696	СоР			Х	Х	Х			Х	
107	DUNDEE PARK	WINSTON HILLS			Lot 278 DP 231740	СоР			Х						
108	DUNROSSIL PARK	CARLINGFORD			Lot 66 DP 28721 Lot 84 DP 29440	СоР			Х	Х	Х				
109	ECCLES PARK	ERMINGTON			Lot 13 DP 213214 Lot 2 DP 542771 Lot 291A DP 412189 Lots 19 - 20 DP 817769 Lots 3 - 4 DP 817769 Lot 9C DP 408082	СоР			X					Х	
110	EDEN PLACE RESERVE	WINSTON HILLS			Lot 184 DP 230923	СоР			Х						
					Lot 1 DP 212700 Lot 2 DP 1064963 Lot 3 DP 843752 Lot 493 DP 836360 Lot 5 DP 1079534 Lot 59B DP 32800 Lot 60B DP 404285 Lot 61B DP 404285 Lot 81 DP 5792 Lot B DP 342872 Lot B DP 416073 Lot C DP 394506 Lot C DP 418988 Lot D DP 344018 Lot Z DP 442298	СоР									
111	EDNA HUNT SANCTUARY	EPPING	LOCAL	BGHF	Lot 1 DP 233335 Lot 1 DP 532928 Lot 1 DP 604179 Lot 1 DP 615446 Lot 11 DP 557009 Lot 19 DP 539428 Lot 3 DP 235282 Lot 3 DP 528585 Lots 4 - 5 DP 237914 Lot 5 DP 528487 Lot 5 DP 535366 Lot 7 DP 526158 Lot 7 DP 557828 Lot 9 DP 542159	РМС						X		X	

									LOC	AL GOV	'ERNN	MENT	ACT C	ATEGO	DRY
											JSE	NA	TURAL	AREA	s
MAP ID	NAME	SUBURB	HERITAGE	THREATENED ECOLOGICAL COMMUNITIES	PARCEL	LANDOWNER	CROWN RESERVE	CROWN PURPOSE	PARK	REGROUND	GENERAL COMMUNITY U	BUSHLAND	ESCARPMENT	WATERCOURSE	WETLAND
112	EDWARDS AND LAMORNA AVENUE RESERVE	BEECROFT	LOCAL	BGHF	Lot 16 DP 31832 Lot 27 DP 207587 Lot 66 DP 218185 Lot 2 DP 217863 Lot 46 DP 217863 Lot 72 DP 503715 Lot 75 DP 506963	СоР			X					X	
113	EDWIN ROSS RESERVE	CARLINGFORD			Lot 3 DP 29201	СоР			Х						
114	EILEEN MAHONEY PARK	EPPING			Lots 15 - 16 DP 13695	СоР			Х						
115	ELIZABETH FARM RESERVE	ROSEHILL	STATE		Lot A DP 363845 Lot 5 DP 26507 Lot C DP 363845 Lot C DP 411727	СоР			х					Х	
116	ELIZABETH MACARTHUR PARK	TELOPEA		STIF	Lot 1 DP 500361 Lot 2 DP 216728 Lot 3 DP 204492 Lot 3 DP 216728 Lot 5 DP 216728 Lot 25 DP 30958 Lot 29A DP 350037 Lot GA DP 350037	СоР			X			X		X	
117	EMMA CRESCENT RESERVE	CONSTITUTION HILL			Lot 10 DP 206630	СоР			Х		Х				
118	EPPING ROAD BUSHLAND	EPPING			Lots 5 - 6 DP 430830	TFNSW						Х			
119	EPPING ROAD RESERVE	EPPING			Lot 26 DP1177995	TFNSW			Х						
					Lot 1 DP 122181	СоР			Х			Х			
120	ERIC MOBBS MEMORIAL PARK	CARLINGFORD	LOCAL		Lots 1 - 2 DP 1144975 Lot 3 DP 8332 Lot 6 DP 8332	CROWN	68581	Public Recreation	x			x			

									LOC	AL GC	VERN	IMENT	ACT C	ATEGORY
											USE	NA	TURAI	AREAS
MAP ID	NAME	SUBURB	HERITAGE	THREATENED ECOLOGICAL COMMUNITIES	PARCEL	LANDOWNER	CROWN RESERVE	CROWN PURPOSE	PARK	SPORTSGROUND	GENERAL COMMUNITY	BUSHLAND	ESCARPMENT	WATERCOURSE
121	ERIC PRIMROSE RESERVE	RYDALMERE		CS	Lot 1 DP 127509 Lot 1 DP 233132 Lot 1 DP 235759 Lot 1 DP 235760 Lots 533 - 535 DP 15160 Lots 538 - 539 DP 15160 Lot 541 DP 15160 Lot 543 DP 15160 Lot 545 DP 15160 Lots 548 - 549 DP 15160 Lots 551 - 552 DP 15160 Lots 555 - 556 DP 15160 Lots 558 - 560 DP 15160 Lots 562 - 563 DP 15160 Lots 569 - 570 DP 15160 Lots 694 DP 15160	СоР			X	X	X			X
121	ERIC PRIMIROSE RESERVE	RTDALMERE		SOFF	Lot 2 DP 502231 Lot 540 DP 15160 Lot 542 DP 15160 Lot 544 DP 15160 Lot 550 DP 15160 Lot 561 DP 15160 Lots 531 - 532 DP 15160 Lots 536 - 537 DP 15160 Lots 546 - 547 DP 15160 Lots 553 - 554 DP 15160 Lots 564 - 568 DP 15160	РМС								
					Lot 1 DP 745482 Part Lot 3 DP 979031	WATER								
					Lots 968 - 970 DP 752028	CROWN	100060	Public Recreation	X					
122	EXPERIMENT FARM RESERVE	HARRIS PARK	LOCAL		Lot 3 DP 136100 Lots 14 - 16 DP 10853 Lot 29 DP 10853 Lots 37 - 38 DP 10853 Part Lot 12 DP 8430 Part Lot 1 DP 1194642 Part Lot 2 DP 1194642	СоР			X					х
					Part Lot 1 DP 136100	PMC								
123	EYLES RESERVE	DUNDAS VALLEY			Lot 54 DP 229570 Lot 6 DP 245747	СоР			Х					

									LOC	AL GC	OVERN	MENT	ACT C	ATEGO	DRY
											USE	NA	TURAI	L AREA	S
MAP ID	NAME	SUBURB	HERITAGE	THREATENED ECOLOGICAL COMMUNITIES	PARCEL	LANDOWNER	CROWN RESERVE	CROWN PURPOSE	PARK	SPORTSGROUND	GENERAL COMMUNITY I	BUSHLAND	ESCARPMENT	WATERCOURSE	WETLAND
124	F.S. GARSIDE PARK	GRANVILLE			Lot 24 Sec 3 DP 1250 Lot 28 Sec 3 DP 1250 Lot 26 Sec 3 DP 1250 Lot 27 Sec 3 DP 1250 Lot 29 Sec 3 DP 1250 Lot 30 Sec 3 DP 1250 Lot 9 Sec 3 DP 1250 Lots 10 - 14 Sec 3 DP 1250 Lot 16 Sec 3 DP 1250 Lot 18 Sec 3 DP 1250 Lot 20 Sec 3 DP 1250 Lot 22 Sec 3 DP 1250 Lot 1 DP 1153514 Lot 1 DP 1153580 Lots 2 - 5 DP 128571 Lots 1 - 2 DP 537684 Lot 1 DP 336811 CLOSED ROAD	СоР			x	×					
					Lot 1 DP 128571 Lot 1 DP 953837 Lot B DP 305546 Lot 8 Sec 3 DP 1250 Lot 15 Sec 3 DP 1250 Lot 17 Sec 3 DP 1250 Lot 19 Sec 3 DP 1250		65863	Public Recreation	x	X					
					Lot 21 Sec 3 DP 1250 Lot 23 Sec 3 DP 1250 Lot 25 Sec 3 DP 1250	CROWN	67077	Public Recreation		X					
					Lot 359 DP 752058		81053	Public Recreation	X						
					Lot 7038 DP 93891 Lots 7058 - 7059 DP 93889		68011	Public Recreation		X					
125	FINCH RESERVE	BEECROFT		BGHF	Lot 2 DP 215840 Lot 43 DP 31392 Lot 5 DP 234158 Lot 6 DP 207548	СоР			X					Х	
126	FITZGERALD FOREST	CARLINGFORD	LOCAL	STIF	Lot 11 DP 251661 Lot 17 DP 251661	СоР						Х		Х	
127	FLORIDA AVENUE RESERVE	ERMINGTON			Lot 24 DP 30641	СоР			Х						
128	FOREST PARK	EPPING	LOCAL		Lot 26 DP 4979	СоР			Х						
120	I OREST FARK	LIFTING	LOCAL		Lots 365 - 366 DP 752028	CROWN	500478	Public Park	X						

									LOC	AL GO	VERN	MENT	ACT C	ATEGO	RY
											USE	NA	TURAI	L AREA	s
MAP ID	NAME	SUBURB	HERITAGE	THREATENED ECOLOGICAL COMMUNITIES	PARCEL	LANDOWNER	CROWN RESERVE	CROWN PURPOSE	PARK	SPORTSGROUND	GENERAL COMMUNITY L	BUSHLAND	ESCARPMENT	WATERCOURSE	WETLAND
129	FORSTER PLACE RESERVE	DUNDAS VALLEY			Lot A DP 36859	СоР			Х				ĺ		
130	FOVEAUX PARK	PARRAMATTA			Lot 65 DP 224786	СоР			Х						
131	FRANK HAYES PARK	WENTWORTHVILLE			Lot 27A DP 36318	СоР			Х						
132	FRED ROBERTSON PARK	DUNDAS		STIF	Lot 678 DP 1147796	СоР			Х			Х		Х	
133	FRED SPURWAY PARK	CARLINGFORD		BGHF	Lot 1 DP 432573 Lot 1 DP 535412 Lot 37 DP 39190	СоР			Х					х	
134	FULTON AVENUE RESERVE	WENTWORTHVILLE		RFEF	Lots 70 - 71 DP 8039	СоР						Х			
135	GAIL MEAGHER PARK	WINSTON HILLS			Lot 11 DP 746039	СоР			Х						
136	GALARINGI	CARLINGFORD	LOCAL	BGHF	Lot 1 DP 130346 Lot 103 DP 804387 Lot 1565 DP 32105 Lot 25 DP 230466 Lot 26B DP 103698 Lot 27B DP 103698 Lot 7 DP 775035	СоР					Х	Х		х	
137	GALLERY GARDENS	OLD TOONGABBIE		CPW	Lots 17 - 18 DP 243134 Lot 10 DP 223295 Lot 19 DP 229905 Lots 69 - 70 DP 229285 Lot 9 DP 264580	СоР			х	Х		Х		Х	
138	GEORGE GOLLAN RESERVE	OATLANDS		STIF	Lot A DP 36040	HOUSING			Х						
139	GEORGE HARLEY PARK	EASTWOOD		BGHF	Lot 17 DP 230297 Lot 41 DP 5792	СоР			Х						
140	GEORGE KENDALL RIVERSIDE PARK	ERMINGTON	LOCAL	CS	Lot A DP 400277 Lots 670 - 671 DP 16184 Lot 675 - 676 DP 16184 Lots 683 - 684 DP 16184 Lot 694 DP 16184 Lots 703 - 711 DP 16184 Lots 714 - 718 DP 16184 Lots 723 -724 DP 16184 Lots 729 - 732 DP 16184 Lot 739 DP 16184 Lots 753 - 755 DP 16184 Lot 999 DP 1278473	СоР			X	X	X	X			X

									LOC	AL GO	VERN	MENT	ACT C	ATEGO	ORY
											USE	NA	TURAI	L AREA	AS
MAP ID	NAME	SUBURB	HERITAGE	THREATENED ECOLOGICAL COMMUNITIES	PARCEL	LANDOWNER	CROWN RESERVE	CROWN PURPOSE	PARK	SPORTSGROUND	GENERAL COMMUNITY U	BUSHLAND	ESCARPMENT	WATERCOURSE	WETLAND
140	GEORGE KENDALL RIVERSIDE PARK (CONTINUED)	ERMINGTON	LOCAL	CS	Lots 665 - 669 DP 16184 Lots 672 - 674 DP 16184 Lots 677 - 682 DP 16184 Lots 685 - 686 DP 16184 Lots 695 - 702 DP 16184 Lots 712 - 713 DP 16184 Lots 719 - 722 DP 16184 Lots 725 - 728 DP 16184 Lots 733 - 738 DP 16184 Lots 740 - 751 DP 16184	РМС			x	Х		X			х
					Lot 928 DP 752028 Lot 7313 DP 1157169	CROWN	76841	Public Recreation	X	х	Х	Х			X
141	GIBBONS RESERVE	TOONGABBIE			Lot 2 DP 1128364 Lot 30 DP 979494 Lot Y DP 162556	СоР			X					Х	
142	GIFFARD STREET RESERVE	SILVERWATER			Lot 101 DP 1165379	СоР			Х						
143	GOLIATH AVENUE RESERVE	WINSTON HILLS			Lot 188 DP 234686	СоР			Х						
144	GRAND AVENUE RESERVE	CAMELLIA		SOFF	Lot 2 DP 628186 Lot 3 DP 1072478	СоР						Х			
145	GREENLEAF PARK	CONSTITUTION HILL			Lot 1 DP 506262	СоР			X						
146	GREENS AVENUE RESERVE	OATLANDS		STIF	Lot 2 DP 31581 Lot 4 DP 238965 Lot 7 DP 509372	СоР			X					Х	
147	HAINES AVENUE RESERVE	CARLINGFORD			Lot 32 DP 250279	СоР					Х	Х		Х	
148	HALVORSEN PARK	ERMINGTON			Lot 310 DP 1187812	СоР			Х						
149	HAMBLEDON COTTAGE RESERVE	PARRAMATTA	STATE		Lot 1 DP 802801 Lots 2 - 3 DP 391496 Part Lot 4 DP 391496	СоР			Х		Х				
					Lot 1 DP 234151	WATER									
150	HAMMERS ROAD RESERVE	NORTHMEAD		CPW	Lot 22 DP 633759	СоР						X		X	
				STIF	Lot 1 DP 997802	CROWN	55439	Public Recreation Nature Conservation				х		X	
151	HANNIBAL MACARTHUR PARK	RYDALMERE			Lot 1 DP 31350	СоР			Х						
152	HAROLD WEST RESERVE	CARLINGFORD			Lot 3 DP 610489 Lot 303 DP 615969 Lot 792 DP 603870	СоР				Х					

									LOC	AL GC	VERNI	MENT	ACT C	ATEG	ORY
											SE	NA	TURAL	. AREA	\S
MAP ID	NAME	SUBURB	HERITAGE	THREATENED ECOLOGICAL COMMUNITIES	PARCEL	LANDOWNER	CROWN RESERVE	CROWN PURPOSE	PARK	SPORTSGROUND	GENERAL COMMUNITY U	BUSHLAND	ESCARPMENT	WATERCOURSE	WETLAND
450	LIA DVEV A UIDDAY DA DV				Lot 10 DP 614308	TFNSW			.,						
153	HARVEY MURRAY PARK	CONSTITUTION HILL			Lot 2081 DP 620687	СоР			X						
154	HAZLEWOOD ROSE PARK	CARLINGFORD		BGHF STIF	Lot 100 DP 831310 Lot 102 DP 831310 Lot 50 DP 1217719 Lot 44 DP 210615	СоР			х		Х	х		Х	
155	HENRY BRIGG PARK	EPPING			Lot 22 DP 6719	СоР			Х						
156	HERBERT RUMSEY RESERVE	CARLINGFORD		BGHF	Lot 1627 DP 214707	СоР						Х		Х	
157	HILL ROAD RESERVE	LIDCOMBE			Lot 58 DP 1201206	СоР			Х						
158	HILLCREST AVENUE RESERVE	WINSTON HILLS			Lot 850 DP 236465	СоР			X						
159	HOLKER STREET RESERVE	SILVERWATER			Lot 397 DP 752058	CROWN	100027	Public Recreation	X						
160	HOLLISTER PLACE RESERVE	CARLINGFORD			Lot 9 DP 225128	СоР			X						
161	HOMELANDS RESERVE	CARLINGFORD			Lot 1 DP 999416 Lot 33 DP 28475 Lot E DP 449463	СоР			X	X					
162	HOSPITAL FARM RESERVE	NORTHMEAD			Lot 121 DP 20868 Lot 4 DP 552684 Lot 45 DP 24984 Lot 87 DP 28969	СоР			х					х	
163	HUGHES AVENUE RESERVE	ERMINGTON			Lot A DP 36589	СоР			Х						
164	HUME PARK	SILVERWATER			Lot 1 DP 1140451 Lots 1 - 3 DP 1094984 Lots 163 - 167 DP 6424	СоР			X					Х	

									LOC	AL GO	VERN	MENT	ACT C	ATEGORY
											USE	NA	TURAL	AREAS
MAP ID	NAME	SUBURB	HERITAGE	THREATENED ECOLOGICAL COMMUNITIES	PARCEL	LANDOWNER	CROWN RESERVE	CROWN PURPOSE	PARK	SPORTSGROUND	GENERAL COMMUNITY (	BUSHLAND	ESCARPMENT	WATERCOURSE
165	HUNTS CREEK RESERVE	NORTH ROCKS		STIF	Lot 1 DP 218574 Lot 1 DP 234060 Lot 1 DP 521396 Lot 10 DP 1011545 Lot 10 DP 229758 Lot 10 DP 234060 Lot 107 DP 541812 Lot 109 DP 560505 Lots 111 - 112 DP 560506 Lots 14 - 15 DP 225890 Lot 14 DP 227806 Lot 147 DP 232652 Lot 19 DP 221235 Lot 248 DP 259187 Lot 25 DP 258772 Lot 27 DP 237369 Lots 29 - 30 DP 521411 Lot 317 DP 224485 Lots 35 - 36 DP 236444 Lot 407 DP 22749 Lot 417 DP 22749 Lot 417 DP 227480 Lot 5 DP 228453 Lot 6 DP 262890 Lot 62 DP 239418 Lots 73 - 74 DP 239418 Lot 83 DP 237769 Lot 9 DP 234060 Lot 9 DP 235370 Lot 93 DP 242803 Lots 98 - 99 DP 242803	СоР						X		X
166	IMPEESA RESERVE	WINSTON HILLS		STIF	Lot 39 DP 22663 Lot 9 DP 231924 Lot Y DP 31031	СоР						Х		Х
167	IONA CREEK RESERVE	DUNDAS VALLEY		STIF	Lot 1107 DP 36696	СоР			Х					Х
168	INALA PLACE RESERVE	CARLINGFORD			Lot 2 DP 1215904	СоР			Х					
169	IRVING STREET RESERVE	PARRAMATTA			Lot 2 DP 556619	СоР			Х					
170	JAMES FARNELL RESERVE	CARLINGFORD			Lot 12 DP 236538 Lot 148 DP 232652 Lot 5 DP 236538	СоР			Х					

									LOCAL GOVERNMENT ACT		ACT C	ATEG	DRY		
											USE	NA	TURAI	_ AREA	S
MAP ID	NAME	SUBURB	HERITAGE	THREATENED ECOLOGICAL COMMUNITIES	PARCEL	LANDOWNER	CROWN RESERVE	CROWN PURPOSE	PARK	SPORTSGROUND	GENERAL COMMUNITY U	BUSHLAND	ESCARPMENT	WATERCOURSE	WETLAND
171	JAMES HOSKIN RESERVE	CARLINGFORD		BGHF	Lot 1 DP 209930 Lot 12 DP 202898 Lot 12 DP 238343 Lot 86 DP 30610	СоР			X					Х	
172	JAMES RUSE RESERVE	PARRAMATTA	LOCAL		Part Lot 1 DP 1194642 Part Lot 2 DP 1194642 Part Lot 4 DP 391496 Lot 2 DP 136100 Lot 1 DP 136103 Lot 10 DP 8430 Lot 2 DP 136103 Lots 5 - 9 DP 8430 Lot 7 DP 720779	СоР			X					X	
		HARRIS PARK			Part Lot 1 DP 136100	РМС									
173	JASON PLACE RESERVE	NORTH ROCKS			Lot 19 DP 237779 Lot 40 DP 223889 Lot 55 DP 226566	СоР			X						
174	JENKINS RESERVE	ERMINGTON			Lot 5 DP 263763	HOUSING			Х						
175	JOHN BERGER RESERVE	WINSTON HILLS			Lot 22 DP 223698 Lot 610 DP 228561 Lot 774 DP 234541	СоР			X						
176	JOHN CARVER RESERVE	RYDALMERE			Lot 1 DP 127923 Lot 6 DP 28308 Lot 1 DP 207680	СоР									
177	JOHN CURTIN RESERVE	WINSTON HILLS	LOCAL	CPW STIF	Lots 152 - 153 DP 230252 Lot 2 DP 219465 Lot 385 DP 234773 Lot 4 DP 219465 Lot 50 DP 230335	СоР			X	Х		X		X	
178	JOHN HOURIGAN RESERVE	NORTHMEAD			Lot 922 DP 523717 Lot 93 DP 228194	СоР			Х						
179	JOHN IRVING PARK	ROSEHILL			Lots 20 - 23 Sec G DP 1805	СоР			Х						
180	JOHN WEARNE RESERVE	CARLINGFORD			Lot 2 DP 604323	СоР			Х		Х				
181	JOHNSTON PARK	ERMINGTON			Lot 22 DP 219723	СоР			Х						
182	JONES PARK	PARRAMATTA			Lot 7002 DP 1052486 Lot 7003 DP1052487	CROWN	66388	Public Recreation		X	X				
183	JOSEPH KNOX PARK	PENDLE HILL		CPW	Lot 32 DP 16020	СоР			X						

									LOCAL GOVERNMENT ACT CAT				ATEGO	RY	
											SE	NA	TURAL	AREA	s
MAP ID	NAME	SUBURB	HERITAGE	THREATENED ECOLOGICAL COMMUNITIES	PARCEL	LANDOWNER	CROWN RESERVE	CROWN PURPOSE	PARK	SPORTSGROUND	GENERAL COMMUNITY USE	BUSHLAND	ESCARPMENT	WATERCOURSE	WETLAND
184	JUBILEE PARK	PARRAMATTA			Lot 1 DP 214558 Lot 1 DP 219646 Lot 1 DP 529663 Lot 2 DP 513301 Lot 2 DP 615843 Lot 3 DP 214558 Lot 3 DP 529663 Lot 6 DP 537776 Lot 62 DP 633712 Lot 9 DP 567395 Lots X - Z DP 407797 Lots 1 - 3 DP 381062 Lots 1 - 4 DP 210964 Lots 2 - 3 DP 363574 Lots 5 - 6 DP 219646 Lot 101 DP 1215685	СоР			X		X				
					Lot 7047 DP 1060682	CROWN	500236	Public Recreation	X					Х	-
185	K13 SUBMARINE MEMORIAL PARK		LOCAL		Lots 32 - 33 DP 27262	СоР			X						_
186	KEITH MCKINNON PARK	ERMINGTON			Lot 141 DP 31884	СоР			X						
187	KEITH WILLIS RESERVE	WINSTON HILLS			Lot 26 DP 249732 Lot 835 DP 236126	СоР			X						
188	KEN NEWMAN PARK	ERMINGTON			Lot 1004 DP 1040571 Lot A DP 36566	СоР			Х					Х	
189	KENT STREET RESERVE	EPPING		BGHF	Lot 16 DP 28934	СоР								Х	
190	KESTREL PARK	LIDCOMBE			Lot 9 DP 1260687	СоР			X						
191	KILPACK PARK (CARLINGFORD)	CARLINGFORD		BGHF	Lot 106 DP 31772 Lot 16 DP 25825 Lot 9 DP 216437	СоР			X						
192	KILPACK PARK (DUNDAS VALLEY)	DUNDAS VALLEY		STIF	Lot 11 DP 814472 Lot 13 DP 771447 Lot 19 DP 31560 Lot 34 DP 233076 Lot 8 DP 205349 Lot A DP 31179 Lot B DP 36859	СоР						X		X	
193	KIM RUTHERFORD RESERVE	EPPING			Lot 24 DP 6229 Lot B DP 331235	СоР			X						
194	KLIPPERT PARK	CONSTITUTION HILL			Lot 3111 DP 620686	СоР			Х						

									LOC	AL GO	VERN	MENT .	ACT C	ATEG	DRY
MAP ID	NAME	SUBURB	HERITAGE	THREATENED ECOLOGICAL COMMUNITIES	PARCEL	LANDOWNER	CROWN RESERVE	CROWN PURPOSE	PARK	SPORTSGROUND	GENERAL COMMUNITY USE	BUSHLAND	ESCARPMENT	WATERCOURSE	WETLAND
195	KYWONG STREET RESERVE	TELOPEA			Lot B DP 30632	СоР			X						
196	LACHLAN MACQUARIE PARK	DUNDAS VALLEY			Lot 7 DP 264322	СоР			X						
					Lot 1 DP 720751	СоР			X						
197	LAKE PARRAMATTA RESERVE	NORTH PARRAMATTA	LOCAL	STIF	Lots 7022 - 7023 DP 1124101 Lot 1 DP 210580 Lots 7019 - 7021 DP 93888 Lots 4 - 5 DP 249668 Lots 1 - 4 DP 998941 Lot 1 DP 998942 Lot 1 DP 999429	CROWN	59927	Environmental Protection Public Recreation	x		X	X			
					Lot 7304 DP 1148769		77695	Environmental Protection Public Recreation						Х	
					Lot 7028 DP 1124167 Lot 2 DP 581960 Lots 1 - 2 DP 540643		65638*	Environmental Protection Public Recreation	x			х			
198	LANGDON ROAD RESERVE	WINSTON HILLS			Lot 63 DP 237358	СоР			Х						
199	LARRY BOLITHO RESERVE	CARLINGFORD			Lot 1 DP 223523	СоР			Х						
200	LITTLE EAGLE GREEN	LIDCOMBE			Lot 9 DP 1228764	СоР			Х						
201	LLOYD GEORGE AVENUE RESERVE	WINSTON HILLS			Lot 268 DP 235090	СоР			Х						
202	LLOYDS AVENUE RESERVE	CARLINGFORD			Lot 1 DP 1120090	СоР			X		Х				
203	LOCHINVAR PARADE RESERVE	CARLINGFORD			Lot 64 DP 228791 Lot 71 DP 228791	СоР			X						
204	LOCKYER RESERVE	ERMINGTON			Lot 92 DP 35436	СоР			X						
205	LOFTUS SQUARE	EPPING			Lot 1 DP 916839 Lot 1 DP 996895	СоР			X		Х				
206	LOMOND RESERVE	WINSTON HILLS			Lot 277 DP 231740	СоР			Х				[	[	
207	LOWER TERRYS CREEK BUSHLAND	EPPING			Lot 1 DP 508903 Lots 2 - 8 DP 220947 Lot 4 DP 201368 Lot 7 DP 531458 Lot 9 DP 531458 Lot 417 DP 752028 Lot Y DP 410477	СоР						X		X	

<sup>\*</sup>Part of R65638, being Lot 7034 DP 93839, has been excluded from this CCLPoM pending future management direction from Crown Lands.

									LOC	AL GO	VERN	MENT	ACT C	ATEGO	DRY
											SE	NA	TURAI	L AREA	s
MAP ID	NAME	SUBURB	HERITAGE	THREATENED ECOLOGICAL COMMUNITIES	PARCEL	LANDOWNER	CROWN RESERVE	CROWN PURPOSE	PARK	SPORTSGROUND	GENERAL COMMUNITY USE	BUSHLAND	ESCARPMENT	WATERCOURSE	WETLAND
208	LYNBRAE AVENUE RESERVE	BEECROFT			Lot 19 DP 31270 Lot 30 DP 31270	СоР			Х						
209	LYNDEN AVENUE RESERVE	CARLINGFORD			Lot 15 DP 211952	СоР			Х						
210	MAID MARION RESERVE	NORTHMEAD			Lot 27 DP 218355	СоР			Х						
211	MAPLE TREE ROAD RESERVE	WESTMEAD			Lot 6 DP 1227281	СоР			Х						
212	MARIA LOCK PARK	NORTH PARRAMATTA			Lot 701 DP 93840 Lot 7038 DP 1123939	CROWN	77594	Public Recreation	Х						
213	MARRI BADOO RESERVE	RYDALMERE		STIF	Lot 13 DP 26755 Lot 18 DP 200494 Lot 11 DP 29574 Lot 11 DP 30156 Lot 13 DP 27956 Lots 16 - 17 DP 226750 Lot 3 DP 206733 Lot 5 DP 28787 Lot 7 DP 28306 Lot E DP 399600 Lot 14 DP 200920 Lot 17 DP 25930 Lot 17 DP 32089 Lots 3 - 4 DP 220050 Lot 32 DP 38941 Lot 33 DP 30666 Lot 34 DP 39305 Lot 462 DP 715097 Lots 5 - 6 DP 218063	СоР			X			X		X	
					Lot 972 DP 726684	CROWN	1040094	Public Recreation Community Purposes			X	X		X	
214	MASON STREET RESERVE	NORTH PARRAMATTA			Lot 4 DP 219264	СоР			Х						
215	MAX RUDDOCK RESERVE	WINSTON HILLS			Lot 1 DP 1299377	СоР				Х					
					Lot 1 DP 119247		500640	Burial Ground (Congregational)			х				
216	MAYS HILL RESERVE	MAYS HILL	LOCAL		Lot 370 DP 752058	CROWN	88680	Public Recreation	X						
					Lot 7051 DP 1028194	-	500247	Public Recreation	X						
					Lot 7056 DP 1028195		1039733	Baptist Burial Ground			X				

									LOC	AL GO	OVERNI	MENT	ACT C	ATEG	ORY
											USE	N/	ATURAI	L ARE	AS
MAP ID	NAME	SUBURB	HERITAGE	THREATENED ECOLOGICAL COMMUNITIES	PARCEL	LANDOWNER	CROWN RESERVE	CROWN PURPOSE	PARK	SPORTSGROUND	GENERAL COMMUNITY U	BUSHLAND	ESCARPMENT	WATERCOURSE	WETLAND
217	McCOY PARK	TOONGABBIE		CPW	Lot 24 DP 243410 Lot 57 DP 29128 Lot A DP 29128 Lots 17 - 32 DP 8408 Lot 2 DP 574582 Lot 2 DP 706767 Lot 4 DP 703826 Lot 1 DP 700724	СоР			X	×				×	
218	MCMILLAN AVENUE RESERVE	WINSTON HILLS			Lot 353 DP 233377	СоР			X						
219	MCMULLEN AVENUE RESERVE	CARLINGFORD			Lot 40 DP 26990	СоР			X						
220	MELBOURNE ROAD RESERVE	WINSTON HILLS			Lot 305 DP 230924	СоР			Х						
221	MIDDLE TERRYS CREEK BUSHLAND	EPPING	LOCAL		Lots A - C DP 417846	СоР						X		Х	
					Lot 22 DP 842090	TFNSW									
222	MIDSON ROAD BUSHLAND	EPPING		STIF	Lot 23 DP 842090 Lot 25 DP 842090 Lots 8 - 9 DP 871807 Lot 19 DP 214231	СоР						X		Х	
223	MILSON PARK	WESTMEAD		RFEF	Lot 101 DP 1099166 Lots 1 - 2 DP 510199 Lots 27 - 29 DP 8039 Lot 1 DP 219547	СоР			Х					Х	
					Part Lot 7009 DP 1028201	CDOWN	55443	Public Recreation						X	
					Lot 2 DP 1081289	CROWN	51119	Access	X					х	
224	MOBBS LANE RESERVE	EPPING		BGHF	Lot 1 DP 213490 Lot 4 DP 702846	СоР			X			X		Х	
225	MOBBS LANE RESERVE SOUTH	EPPING			Lot 13 DP 26933	СоР								Х	
226	MODEL FARMS GARDENS	WINSTON HILLS			Lot 687 DP 234358 Lots 689 - 691 DP 234358	СоР			Х						

									LOC	AL GC	VERN	MENT	ACT C	ATEGO	DRY
											USE	NA	TURAL	AREA	s
MAP ID	NAME	SUBURB	HERITAGE	THREATENED ECOLOGICAL COMMUNITIES	PARCEL	LANDOWNER	CROWN RESERVE	CROWN PURPOSE	PARK	SPORTSGROUND	GENERAL COMMUNITY U	BUSHLAND	ESCARPMENT	WATERCOURSE	WETLAND
227	MODEL FARMS RESERVE	WINSTON HILLS		STIF	Lot 106 DP 801145 Lot 12 DP 238726 Lot 12 DP 240794 Lot 19 DP 234507 Lot 20 DP 233591 Lots 208 - 209 DP 801146 Lot 21 DP 233591 Lot 27 DP 230957 Lot 3 DP 232131 Lot 3 DP 772001 Lot 31 DP 226756 Lot 33 DP 217713 Lot 34 DP 237556 Lot 354 DP 233377 Lot 384 DP 234773 Lot 3 DP 1003290 Lot 40 DP 226282	СоР			X			X		X	
					Lot 1 DP 865734 Lot 4 DP 1003290 Lot 2 DP 1003290 Lot 7021 DP 1031146	CROWN	51107	Access	x			x		х	
228	MODEL FARMS SIDING RESERVE	WINSTON HILLS	LOCAL		Lots 7014 - 7015 DP 1058971	CROWN	64888	Public Recreation	X						
229	MONTEREY PARADE RESERVE	ERMINGTON			Lot 20 DP 218433 Lots 33 - 34 DP 218433	СоР			Х						
230	MOXHAM PARK	NORTHMEAD	LOCAL	STIF	Lot 30 DP 226756 Lot 33 DP 226756 Lot 6 DP 239271 Lot 157 DP 20782	СоР			x			X		Х	
230	THOMIANT ANN	NORTHINEAD	LOCAL	3111	Lot 7013 DP 1028225		51109	Access				X		X	
					Lot 7300 DP 1145172 Lot 939 DP 1176567	CROWN	83745	Future Public Requirements Nature Conservation				X		X	X
231	MURRAY FARM RESERVE	CARLINGFORD			Lot 1 DP 135430 Lot 14 DP 236185 Lot 21 DP 229276 Lot 7 DP 523092	СоР			x	X					
232	NAVY PARK	ERMINGTON			Lot 309 DP 1187812	СоР			Х					Х	
233	NEW SETTLERS PARK	OATLANDS			Lot 1 DP 709431	CROWN	100258	Public Recreation	X						
234	NEWINGTON RESERVE	SILVERWATER			Lot 399 DP 45152	CROWN	80360	Public Recreation		X					

									LOC	AL GC	OVERN	MENT	ACT C	CATEGO	ORY
											USE	N/	ATURA	L AREA	AS
MAP ID	NAME	SUBURB	HERITAGE	THREATENED ECOLOGICAL COMMUNITIES	PARCEL	LANDOWNER	CROWN RESERVE	CROWN PURPOSE	PARK	SPORTSGROUND	GENERAL COMMUNITY U	BUSHLAND	ESCARPMENT	WATERCOURSE	WETLAND
235	NEWTON STREET NORTH RESERVE	SILVERWATER			Lot 2 DP 713708	СоР			Х						
236	NOLLER PARK	PARRAMATTA			Lots 1 - 4 DP 1127568 Lot B DP 309545	СоР			Х					Х	
237	NORTH ROCKS PARK	CARLINGFORD		BGHF STIF	Lot 1 DP 221238 Lot 1 DP 228805 Lot 1 DP 709745 Lots 105 - 106 DP 233494 Lot 26 DP 230685 Lot 6 DP 748981 Lot 7 DP 227305	СоР			x	X	x	x			
					Lot 7010 DP 93824	CROWN	83210	Public Recreation Community Purposes	х	X	х	х			
					Lot 7011 DP 93824	CROWN	91691	Senior Citizens Centre Community Purposes		X	X				
238	NORTH ROCKS ROAD RESERVE	NORTH PARRAMATTA			Lot 867 DP 752028	CROWN	84680	Public Recreation						Х	
239	NORTHMEAD RESERVE	NORTHMEAD		STIF	Lot 1 DP 1299222	СоР			Х	X	Х	Х			
240	O'CONNELL STREET RESERVE	PARRAMATTA		RFEF	Lot 2 DP 1076148	СоР			Х					Х	
	0.1/50.0500/5		07.75	5	Lots 2 - 3 DP 551352	СоР			Х					Х	
241	OAKES RESERVE	OLD TOONGABBIE	STATE	RFEF	Part Lot 7018 DP 1031217	CROWN	55447	Public Recreation	Х					Х	
242	OAKES ROAD RESERVE	WINSTON HILLS			Lot 1 DP 559969 Lot 4 DP 1138907	СоР			Х						
243	OLD KINGS FORESHORE RESERVE	PARRAMATTA	STATE		Lot 4 DP 1132683	CROWN	1031748	Access Public Recreation	х					х	
244	OLD POST OFFICE RESERVE	WINSTON HILLS			Lots 213 - 214 DP 735042 Lot 22 DP 732531 Lot 35 DP 735587 Lots 7 - 8 DP 748907 Lot 8 DP 259311 Lot 9 DP 255117 Lot 953 DP 561411	СоР			x						

									LOC	AL GC	VERN	MENT	ACT C	ATEGOR	Υ
											USE	NA	TURAI	AREAS	
MAP ID	NAME	SUBURB	HERITAGE	THREATENED ECOLOGICAL COMMUNITIES	PARCEL	LANDOWNER	CROWN RESERVE	CROWN PURPOSE	PARK	SPORTSGROUND	GENERAL COMMUNITY L	BUSHLAND	ESCARPMENT	WATERCOURSE	WEILAND
245	OLD SALEYARDS RESERVE	NORTH PARRAMATTA			Lot 1 DP 128133 Lot 11 DP 631483 Lot 13 DP 630815 Lot 15 DP 631234 Lot 17 DP 632713 Lot 6 DP 25459 Lot 852A DP 368761 Lot 852B DP 368761 Lot G DP 370944	СоР				x					
246	OLD WINDSOR ROAD RESERVE	WINSTON HILLS			Lot 1108 DP 237396 Lot 1136 DP 240343 Lot 1137 DP 240343 Lot 3 DP 841418 Lot 554 DP 236489 Lot 942 DP 241922	СоР					X				
247	OLLIE WEBB RESERVE	PARRAMATTA			Lot 1 DP 201090	СоР			X	X					
	OLLIL WEDD RESERVE	FARRAMATIA			Lot 7004 DP 1028947	CROWN	52368	Public Recreation	Х					Х	
248	ONE TREE HILL RESERVE	WINSTON HILLS			Lot 17 DP 238347 Lot 2 DP 543364	СоР						Х			
249	OSPREY PARK	LIDCOMBE			Lot 20 DP 1249532	СоР			Х						
250	OTTO LOSCO RESERVE	NORTHMEAD	LOCAL	STIF	Lot 3 DP 210685 Lot Y DP 31032	СоР			Х			Х		Х	
250	OTTO EGGGG REGERVE	TVORTINIE/IS	200/12	3111	Lot 7011 DP 1028212	CROWN	55441	Public Recreation				Х		Х	
251	P.H. JEFFREY RESERVE	NORTH PARRAMATTA			Lots 1 - 3 DP 1102029 Lots 5 - 7 DP 771858	СоР				Х					
252	PALESTINE PARK	WINSTON HILLS	STATE	CPW RFEF	Lot 18 DP 230547 Lots 222 - 223 DP 234686 Lot 225 DP 234686 Lot 4 DP 841418	СоР			x			X		Х	
					Part Lot 7016 DP 1031216	CROWN	55449	Public Recreation	X					х	
253	PANAVIEW CRESCENT RESERVE	NORTH ROCKS			Lots 23 - 24 DP 242803	СоР			X						
254	PANORA AVENUE RESERVE	NORTH ROCKS			Lots 37 - 41 DP 228141	СоР			X						

									LOC	AL GOVER	RNME	NT ACT	CATE	GORY
										Ω.		NATUR	AL ARI	EAS
MAP ID	NAME	SUBURB	HERITAGE	THREATENED ECOLOGICAL COMMUNITIES	PARCEL	LANDOWNER	CROWN RESERVE	CROWN PURPOSE	PARK	SPORTSGROUND GENERAL COMMUNITY		Ş   ≥	WATERCOURSE	WETLAND
255	PARABIANGA RESERVE	WENTWORTHVILLE		RFEF	Lot 1 DP 513709 Lot 2 DP 502944 Lot 2 DP 513709 Lot 4 DP 521045 Lot 23 DP 28728	СоР			Х		>	(	Х	X
		WESTMEAD			Part Lot 7009 DP 1028201	CROWN	55443	Public Recreation			>	(	X	
256	PARK ROAD RESERVE	RYDALMERE			Lot 681 DP 15160 Lot 1 DP 575846	СоР			Χ					
257	PARKLAND ROAD RESERVE	CARLINGFORD			Lot 146 DP 232652	СоР			Χ					
258	PARRAMATTA ROAD RESERVE NORTH	CLYDE			Lot 42 DP 777665	СоР							Х	
259	PARRAMATTA ROAD RESERVE SOUTH	CLYDE			Lot 101 DP 625010 Lot 23 DP 815979	СоР							Х	
260	PARSONS PARK	WENTWORTHVILLE		CPW	Lot 62 DP 129041	СоР			Χ					
261	PATTERSON STREET RESERVE	RYDALMERE			Lots 6 - 8 DP 817769	СоР			X					
262	PEACHTREE AVENUE RESERVE	CONSTITUTION HILL			Lot 11 DP 238808	СоР			Х					
263	PEGGY WOMERSLEY RESERVE	CARLINGFORD			Lot 112 DP 1282126	СоР			Х	Х				
264	PEMBROKE STREET RESERVE	EPPING			Lot 1 DP 946027	СоР			Х					
265	PEMULWUY PARK	WINSTON HILLS			Lot 1134 DP 240343 Lot 1138 DP 240343	СоР			X					
266	PIERRE DE COUBERTIN PARK	NEWINGTON			Lot 3 DP 1066675 Lot 41 DP 1127356	СоР			X					
267	PINETREE DRIVE RESERVE	CARLINGFORD			Lot 4 DP 611921 Lot 72 DP 236357	СоР			X					
268	PITT ROW HEADMASTERS COTTAGE	PARRAMATTA	LOCAL		Lot 1 DP 1113697	CROWN	1014228	Community Purposes		Х				
269	PONDS CREEK RESERVE NORTH	DUNDAS VALLEY		STIF	Lot O DP 36692 Lot 1476 DP 36692 Lot 1725 DP 216673	СоР			Χ		>	(	Х	

									LOC	AL GO	VERN	MENT	ACT C	CATEGO	DRY
											USE	NA	TURAI	L AREA	s
MAP ID	NAME	SUBURB	HERITAGE	THREATENED ECOLOGICAL COMMUNITIES	PARCEL	LANDOWNER	CROWN RESERVE	CROWN PURPOSE	PARK	SPORTSGROUND	GENERAL COMMUNITY (	BUSHLAND	ESCARPMENT	WATERCOURSE	WETLAND
270	PONDS CREEK RESERVE SOUTH	DUNDAS		STIF	Lot 11 DP 214590 Lot 12 DP 220209 Lot 14 DP 27430 Lot 21 DP 220815 Lot 21 DP 28964 Lot 24 DP 28563 Lot C DP 411490 Lot F DP 411491 Lot 4 DP 831992 Lot 3 DP 865732 Lot 1 DP 128222 Lot 1 DP 128222 Lot 1 DP 128224 Lot 2 DP 590042 Lot 7 DP 218730 Lot 3 DP 624644 Lots 34 - 35 DP 880036	СоР						X		X	
271	PRINCE ALFRED SQUARE	PARRAMATTA	STATE		Lot 1 DP 724837	CROWN	500333	Public Recreation	Х						
272	PRINCE STREET RESERVE	HARRIS PARK			Lot 7033 DP 93890	CROWN	70654	Public Recreation	х						
273	PRIOR STREET RESERVE	WINSTON HILLS			Lots 552 - 553 DP 236489	СоР			Х						
274	PUTT PUTT PARK	MELROSE PARK			Lot 3 DP 1248652	СоР			Х						
275	PYE AVENUE RESERVE	NORTHMEAD			Lot 44 DP 236669	СоР			Х						
276	QUEENS WHARF PARK	PARRAMATTA	LOCAL		Lot 1 DP 224186 Lot 1 DP 1151643 Lot 1 DP 126881 Lot 1 DP 128847 Lot A DP 959111 Lot A DP 444716 Lots 2 - 3 DP 1151643	СоР			X						
					Lot 1 DP 909045 Lot 102 DP 883680	CROWN	89369	Public Recreation	X						
277	RAILWAY STREET RESERVE	PARRAMATTA			Lots 19 - 22 DP 801968	СоР			X						
278	RAINBOW FARM RESERVE	CARLINGFORD			Lot 1 DP 1299380	СоР			Х						

									LOC	AL GO	VERN	MENT	ACT C	ATEG	ORY
											USE	NA	TURAI	_ ARE	AS
MAP ID	NAME	SUBURB	HERITAGE	THREATENED ECOLOGICAL COMMUNITIES	PARCEL	LANDOWNER	CROWN RESERVE	CROWN PURPOSE	PARK	SPORTSGROUND	GENERAL COMMUNITY (	BUSHLAND	ESCARPMENT	WATERCOURSE	WETLAND
279	RANGIHOU RESERVE	PARRAMATTA		CS	Lot 301 DP 1241775 Lot C DP 162815 Lots 15 - 16 DP 1141023 Lot 155 DP 128846 Lot 2 DP 1089537 Lot 2 DP 1221620 Lot 22 DP 876418 Lot 3 DP 1215559 Lot 1 DP 120464	СоР			X						
					Lot 1 DP 587055	PMC									
280	RAPANEA COMMUNITY FOREST	DUNDAS VALLEY	LOCAL	STIF	Lot 10 DP 31752 Lot 1642 DP 214707	СоР			X			X		Х	
					Lot 835A DP 36700	HOUSING									
281	RAUSCH STREET RESERVE	TOONGABBIE			Lot 103 DP 261202 Lot 112 DP 259861	СоР			X						
282	RAY PARK	CARLINGFORD	LOCAL	BGHF STIF	Lot 12 DP 237797 Lot 2 DP 500461 Lot 30 DP 218981 Lot 44 DP 218737	СоР			X			X		X	
283	REG BYRNE COMMUNITY	WENTWORTHVILLE			Lots 28 - 29 DP 35693	СоР					Х				
284	REID PARK	RYDALMERE			Lot 1 DP 864245 Lot 11 DP 774181 Lots 18 - 19 DP 253646 Lot 2 DP 623854 Lot 2 DP 877755 Lot 22 DP 253646 Lot 48 DP 260535	СоР			X					X	
285	REILLEYS ROAD RESERVE	WINSTON HILLS			Lot 3 DP 234013 Lot 9 DP 220987	СоР			Х						
	DEVALOUES SASK	TOONGARRIE		5555	Lots 88 - 89 DP 237372	СоР			Х			Х		Х	
286	REYNOLDS PARK	TOONGABBIE		RFEF	Lot 7020 DP 1028265	CROWN	55451	Public Recreation	х					х	
287	RICHILL PARK	CONSTITUTION HILL			Lot 2080 DP 620687	СоР			X						
288	RIDGE STREET RESERVE	EPPING			Lot 28 DP 220324	СоР			Х						
289	RIVER PARK	ERMINGTON		CS	Lot 1005 DP 1040571 Lot 311 DP 1187812 Lots 313 - 314 DP 1187812	СоР			Х					Х	Х

									LOC	AL GC	VERN	MENT	ACT C	ATEGOR	Υ
											USE	NA	TURAL	AREAS	
MAP ID	NAME	SUBURB	HERITAGE	THREATENED ECOLOGICAL COMMUNITIES	PARCEL	LANDOWNER	CROWN RESERVE	CROWN PURPOSE	PARK	SPORTSGROUND	GENERAL COMMUNITY U	BUSHLAND	ESCARPMENT	WATERCOURSE	WEILEND
290	RIVER ROAD WEST RESERVE	PARRAMATTA			Lot 1000 DP 841274 Lots 102 - 103 DP 787603	СоР								×	(
291	ROBERT GREEN FOREST	OATLANDS		STIF	Lot 13 DP 31363 Lot 2 DP 215089 Lot 4 DP 215089	СоР						Х		X	
292	ROBIN HOOD PARK	NORTHMEAD		STIF	Lot 26 DP 207197 Lot 33 DP 218862 Lot 40 DP 207197 Lot 73 DP 219439 Lot 8 DP 218354	СоР			X					X	
293	ROBIN STREET PARK	CARLINGFORD			Lot 36 DP 29440	СоР			Х						
					Lots 1 - 2 DP 797090 Lots 1 - 5 Sec 1 DP 192710	СоР			Х		Х				
294	ROBIN THOMAS RESERVE	PARRAMATTA	STATE		Lot 1 DP 323470 Lot 2 DP 1257603	СоР									
					Lot 7049 DP 93899 Lot 2 DP 1259010	CROWN	500244	Public Recreation	X	X					
295	ROCK FARM RESERVE	TELOPEA			Lot 24 DP 217113 Lot 8 DP 217113	СоР			Х					Х	
296	ROCKLEIGH PARK	EPPING	LOCAL		Lot 3 DP 847018	СоР			X						
297	RON HILL PARK	TOONGABBIE			Lot 102 DP 1101199 Lots 19 - 21 DP 213416	СоР			Х					Х	
298	ROSELEA RESERVE	BEECROFT			Lot 41 DP135962	СоР				Х	Х				
299	ROSELLA PARK	HARRIS PARK			Lot 100 DP 1255376	СоР			Х						
300	ROSSLYN BLAY PARK	NORTH PARRAMATTA			Lot 7 DP 216650	СоР			X						
301	ROTARY PARK	EPPING			Lots 8 - 9 DP 1044308	СоР			X		Х				
302	RUSE STREET RESERVE	HARRIS PARK			Lot 3 DP 542164 Lot 3 DP 550074	СоР			Х						
303	RUSSELL AVENUE RESERVE	WINSTON HILLS			Lot 304 DP 230924	СоР			X						
304	RUSSELL WALKER RESERVE	NORTH ROCKS		STIF	Lot 173 DP 23173	СоР			Х					X	
305	RYDALMERE PARK	RYDALMERE			Lot 1 DP1096195 Lot 1 DP 181587 Lot 41 DP 1117083	СоР			X	X	х				
306	SAINT PATRICKS CEMETERY	NORTH PARRAMATTA	STATE		Lot 1 DP 1111985	СоР					Х				

									LOC	AL GO	VERNI	MENT.	ACT C	ATEGO	RY
											USE	NA	ΓURAL	AREA	S
MAP ID	NAME	SUBURB	HERITAGE	THREATENED ECOLOGICAL COMMUNITIES	PARCEL	LANDOWNER	CROWN RESERVE	CROWN PURPOSE	PARK	SPORTSGROUND	GENERAL COMMUNITY U	BUSHLAND	ESCARPMENT	WATERCOURSE	WETLAND
307	SCHAEFFER PARK	RYDALMERE			Lot 1 DP 1111464 Lot 102 DP 622959	СоР									Х
308	SEARLE PARK	TELOPEA			Lot 18 DP 202214 Lot 34 DP 28475	СоР			Х						
309	SEVILLE RESERVE	NORTH ROCKS		STIF	Lot 5 DP 235369 Lot 55 DP 236711 Lot 88 DP 225884	СоР			Х			Х		Х	
310	SHALE STREET RESERVE	LIDCOMBE			Lot 107 DP 1239610	СоР			Х						
311	SHANNONS PADDOCK	WENTWORTHVILLE			Lot 1 DP 1173824 Lot 2 DP 1186258 Lot 2 DP 235809 Lot 2 DP 538661 Lots 64 - 65 DP 12067	СоР			X		Х			X	
312	SHE-OAK RESERVE	TOONGABBIE			Lot 28 DP 207906 Lot 29 DP 1106209 Lot 62 DP 1071180	СоР								Х	
313	SHEEHAN STREET RESERVE	WENTWORTHVILLE		CPW	Lot 12 DP 39247	СоР			Х						
314	SHERWIN PARK	NORTH PARRAMATTA			Lot 59 DP 1255615	СоР			Х						
315	SHIRLEY STREET RESERVE	CARLINGFORD			Lot 10 DP 1255614	СоР			Х						
316	SILVERWATER PARK	SILVERWATER		SOFF	Lot 1 DP 85506 Lot 10 DP 1177503 Lot 3 DP 1140265	СоР			X						
					Lot 396 DP 752058 Lot 92 DP 1140110	CROWN	56754	Public Recreation	X						
317	SIMPSON RESERVE	CARLINGFORD			Lot 13 DP 217146 Lot 13 DP 739212	СоР			Х		Х				
318	SIR THOMAS MITCHELL RESERVE	DUNDAS VALLEY	LOCAL		Lot 1134 DP 36698 Lot W DP 36696 Lot V DP 36698	СоР			X	Х					
319	SKENES AVENUE RESERVE	EASTWOOD		BGHF	Lot 11 DP 533210 Lot 14 DP 7004 Lot B DP 27868 Lot 50 DP 270441 Lot 38 DP 39190	СоР			Х					Х	
320	SNOWDON AVENUE RESERVE	CARLINGFORD			Lot 222 DP 214655	СоР			Х						

									LOC	AL GC	VERN	MENT	ACT C	ATEG	ORY
											JSE	N/	ATURAI	L ARE	AS
MAP ID	NAME	SUBURB	HERITAGE	THREATENED ECOLOGICAL COMMUNITIES	PARCEL	LANDOWNER	CROWN RESERVE	CROWN PURPOSE	PARK	SPORTSGROUND	GENERAL COMMUNITY U	BUSHLAND	ESCARPMENT	WATERCOURSE	WETLAND
321	SOMERVILLE PARK	EASTWOOD		BGHF	Lots 1 - 3 DP 19943 Lot 7 DP 19943 Lot 30 DP 19943 Part Lot 102 DP 1058396	CROWN	84091	Public Recreation	x	x				x	
					Lot 11 DP 19943 Lots 10 - 11 DP 27989 Lot 2 DP 378759	СоР			Х	Х				Х	
322	SOPHIA CRESCENT RESERVE	NORTH ROCKS			Lot 102 DP244687	СоР			Х						
323	SORLIE AVENUE RESERVE	NORTHMEAD			Lot 80 DP 222204	СоР			Х						
324	SORRELL STREET RESERVE	NORTH PARRAMATTA			Lot 701 DP 93838	CROWN	44314	Plantation	х						
325	SPEERS ROAD RESERVE	NORTHMEAD	LOCAL	STIF	Lot 10 DP 1148832 Lot 142 DP 23173 Lot 172 DP 23173	CROWN	1001070	Public Recreation		х		x		х	
326	SPURWAY STREET RESERVE	ERMINGTON			Lot 1 DP 127510	СоР									
327	ST ANDREWS STREET RESERVE	DUNDAS			Lot 10 DP 219954	СоР			Х						
328	ST JOHNS PARK	PARRAMATTA	LOCAL		Lot 7046 DP 93896	CROWN	1000494	Public Recreation	х						
329	STANLEY ROAD BUSHLAND	EPPING		STIF	Lot 13 DP 509374 Lot 3 DP 774397	СоР						Х			
330	STEVENS STREET RESERVE	ERMINGTON			Lot 12 DP 36348	СоР								Χ	
331	STIRLING RESERVE	NORTH ROCKS			Lot 128 DP 231410 Lot 53 DP 228141	СоР			Х						
332	STURT PARK	TELOPEA		STIF	Lot 1 DP 1208407 Lot 13 DP 524335 Lot 3 DP 506811 Lot 4 DP 524139 Lot 7 DP 523557 Lot C DP 354216 Lot T DP 36691	СоР			x					X	

									LOC	AL GO	VERN	MENT	ACT C	CATEGO	DRY
											ISE	NA	TURAL	L AREA	S
MAP ID	NAME	SUBURB	HERITAGE	THREATENED ECOLOGICAL COMMUNITIES	PARCEL	LANDOWNER	CROWN RESERVE	CROWN PURPOSE	PARK	SPORTSGROUND	GENERAL COMMUNITY USE	BUSHLAND	ESCARPMENT	WATERCOURSE	WETLAND
333	SUBIACO CREEK RESERVE	RYDALMERE		BGHF STIF	Lot 1 DP 1176157 Lot 1 DP 1176170 Lot 10 DP 1093598 Lot 12 DP 207499 Lot 16 DP 29885 Lot 2 DP 1111428 Lot 2 DP 625687 Lot 2 DP 785758 Lots 3 - 4 DP 211779 Lot 3 DP 223472 Lot 31 DP 25463 Lot 4 DP 789798 Lot 5 DP 623254 Lot 53 DP 615189 Lots 7 - 9 DP 1093598 Lot 7 DP 258837 Lot 8 DP 236678 Lot 8 DP 550307 Lot D DP 396102	СоР						X		X	
334	SUE SAVAGE PARK	TOONGABBIE		CPW RFEF STIF	Lot 1 DP 42694 Lot 2 DP 1068260 Lots 48 - 49 DP 245140 Lot 13 DP 246608 Lot 155 DP 259861 Lot 4 DP 589814	СоР			X			X		х	
					Lot 7022 DP 1028267	CROWN	55453	Public Recreation				Х		X	
335	SWANN RESERVE	HARRIS PARK			Lot 1 DP 209226 Lot 16A DP 367161	СоР			X					X	
336	SYMONDS AVENUE RESERVE	NORTH PARRAMATTA			Lot 1 DP 128027	СоР			Х						
337	TALINGA PARK	CARLINGFORD			Lot 14 DP 227071	СоР			Х						
338	TARTOOLA RESERVE	NORTHMEAD		STIF	Lot 100 DP 35845 Lot 31 DP 35845 Lot 49 DP 238360	СоР						Х		Х	
		CARLINGFORD			Lot 1336 DP 36846										
339	TELOPEA-CARLINGFORD GREENWAY	CARLINGFORD / TELOPEA			Lot H DP 36743	СоР			X						
		TELOPEA			Lot G DP 36743										
340	THALLON STREET RESERVE EAST	CARLINGFORD			Lot 2 DP 1240443	СоР			X						

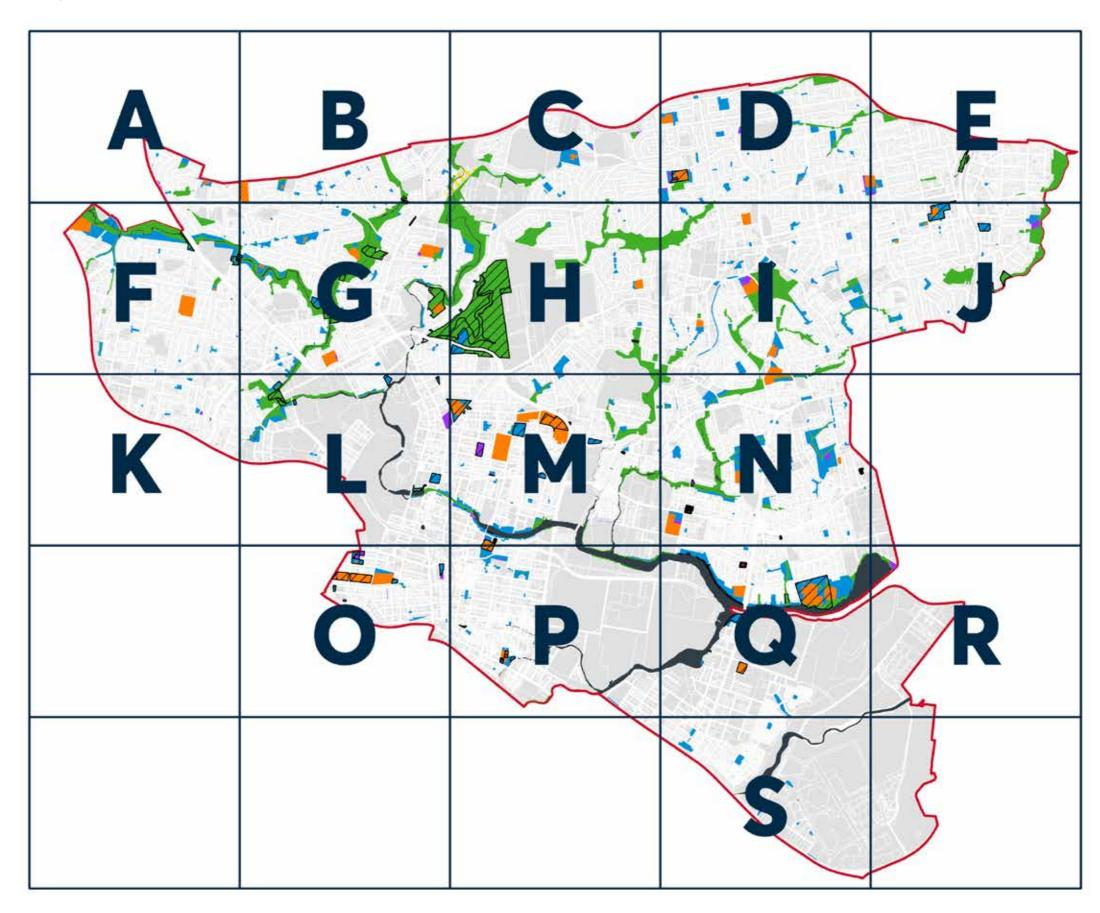
									LOC	AL GO	VERN	MENT	ACT C	ATEGOR	Υ
											USE	NA	TURAI	L AREAS	
MAP ID	NAME	SUBURB	HERITAGE	THREATENED ECOLOGICAL COMMUNITIES	PARCEL	LANDOWNER	CROWN RESERVE	CROWN PURPOSE	PARK	SPORTSGROUND	GENERAL COMMUNITY L	BUSHLAND	ESCARPMENT	WATERCOURSE	WETLAND
341	THALLON STREET RESERVE WEST	CARLINGFORD			Lot 2 DP 1239005	СоР			X						
342	THANE STREET RESERVE	WENTWORTHVILLE		CPW	Lot 10 DP 870475 Lot 106 DP 805093 Lot 16 DP 217931 Lot 202 DP 813092 Lot 206 DP 816657 Lot 26 DP 710319 Lot 42 DP 806220 Lot 52 DP 804932	СоР			X						
					Part Lot 7016 DP 1031216	CROWN	55449	Public Recreation	Х					х	
343	THIRD SETTLEMENT RESERVE	WINSTON HILLS		CPW RFEF STIF	Lot 1 DP 236633 Lot 1 DP 554740 Lot 12 DP 237323 Lot 16 DP 237946 Lot 17 DP 237946 Lot 19 DP 236718 Lot 19 DP 238225 Lot 20 DP 236718 Lot 28 DP 238733 Lot 30 DP 238991 Lot 32 DP 238991 Lot 47 DP 228852 Lot 56 DP 236691	СоР			x	x	x	x		X	
344	THOMAS WEMYSS PARK	ERMINGTON			Lot W DP 36847	СоР			Х		Х				
345	THOMAS WILLIAMS RESERVE	NORTH PARRAMATTA			Lot 12 Sec 62 DP 758788	CROWN	54336	Public Recreation	Х					х	
346	THORNE AVENUE RESERVE	PENDLE HILL			Lot 12 DP 30140	СоР			Х						
347	TIARA PLACE RESERVE	GRANVILLE			Lots 12 - 14 DP 801968	СоР			X						
348	TIMBERGETTERS RESERVE	WINSTON HILLS		CPW	Lots 1 - 2 DP 871024 Lot 1175 DP 239878 Lot 2 DP 546021 Lot 4 DP 552143 Lot 6 DP 553847 Lot 919 DP 235358 Lot 949 DP 236828	СоР			X	X		X			
349	TOBIN PARK	TELOPEA			Lot 15 DP 30770 Lot A DP 30632	СоР			X						
350	TOLL STREET RESERVE	NORTH PARRAMATTA			Lot 4 DP1022209	СоР								Х	


									LOC	AL GC	VERN	MENT	ACT C	ATEGO	DRY
											USE	NA	TURAI	L AREA	S
MAP ID	NAME	SUBURB	HERITAGE	THREATENED ECOLOGICAL COMMUNITIES	PARCEL	LANDOWNER	CROWN RESERVE	CROWN PURPOSE	PARK	SPORTSGROUND	GENERAL COMMUNITY L	BUSHLAND	ESCARPMENT	WATERCOURSE	WETLAND
351	TOONGABBIE CREEK RESERVE	NORTHMEAD		RFEF	Lot 1 DP 512400 Lot 1 DP 524880 Lot 3 DP 533771 Lot 5 DP 538280 Lot 7 DP 1064483 Lot 7 DP 535325	СоР						X		х	
					Part Lot 7023 DP 1028205	CROWN	55445	Public Recreation Nature Conservation				X		X	
352	TRIPOLI AVENUE RESERVE	CARLINGFORD			Lot 34 DP 263807	СоР			Х						
353	TUDOR PLACE RESERVE	CARLINGFORD			Lot 141 DP 210955	СоР			Х						
354	TWAIN STREET RESERVE	WINSTON HILLS			Lot 609 DP 228561	СоР			Х						
355	TYNAN PARK	ERMINGTON			Lot 48 DP 31538	СоР			Х						
356	UPJOHN PARK	RYDALMERE	LOCAL	STIF	Lot 2 DP 633554  Lot 11 DP 230134  Lots 26 - 27 DP 241952  Lot 5 DP 264348  Lot 1 DP 215557  Lots 1 - 2 DP 39296  Lot 19 DP 30320  Lot B DP 29700	HOUSING			X	X				X	
357	UPPER TERRYS CREEK BUSHLAND	EPPING		BGHF STIF	Lot 1 DP 730809 Lot 10 DP 1048313 Lot 100 DP 857624 Lot 12 DP 260242 Lot 19 DP 632115 Lot 2 DP 1048255 Lot 4 DP 1048255 Lot 5 DP 730482 Lots 6 - 9 DP 1048255 Lot 8 DP 1048313 Lot 9 DP 260242 Lot B DP 402093	СоР						x		X	
358	VENTURA ROAD RESERVE	NORTHMEAD			Lot 87 DP 222204	СоР			X						
359	VIMIERA PARK	EPPING	LOCAL	BGHF STIF	Lot 7304 DP 1145642	CROWN	85576	Public Recreation				X		x	

									LOC	AL GO	VERN	MENT	ACT C	CATEGO	DRY
											SE	NA	TURAI	L AREA	s
MAP ID	NAME	SUBURB	HERITAGE	THREATENED ECOLOGICAL COMMUNITIES	PARCEL	LANDOWNER	CROWN RESERVE	CROWN PURPOSE	PARK	SPORTSGROUND	GENERAL COMMUNITY USE	BUSHLAND	ESCARPMENT	WATERCOURSE	WETLAND
360	VINEYARD CREEK RESERVE	TELOPEA	LOCAL	STIF	Lot 34 DP 28940 Lot 1 DP 232004 Lot 1 DP 537866 Lot 1 DP 540677 Lot 1 DP 590795 Lot 13 DP 218069 Lots 13 - 14 DP 251502 Lot 14 DP 264138 Lots 16 - 18 DP 217963 Lot 2 DP 164657 Lot 2 DP 771952 Lots 21 - 23 DP 217113 Lot 25 DP 217113 Lot 30 DP 31813 Lot 50 DP 206883 Lot 6 DP 204571 Lot 78 DP 864439 Lot 8 DP 204571	СоР						X		X	
					Lot 1 DP 250269	CROWN	89641	Public Recreation				X		X	
361	W.R. MUSTO PARK	PARRAMATTA			UNCLOSED ROAD	СоР			X						
362	WALLAWA RESERVE	PARRAMATTA			Lots 21 - 22 DP 716872	СоР			X						
363	WALTER BROWN PARK	OATLANDS			Lot 32 DP 29059	СоР			X						
364	WALTER LAWRY MEMORIAL	NORTH PARRAMATTA	LOCAL		Lot 1 DP 747007	СоР			X		Х				
	PARK	NORTH FARRAMATIA	LOCAL		Lot 983 DP 823996	CROWN	98112	Rest Park	X						
365	WARAWARA RESERVE	GRANVILLE			Lot 53 DP 825637	СоР			X						
366	WEST EPPING PARK	EPPING			Lot 1 DP 230415 Lots 100 - 101 DP 834523	СоР			X	Χ	Х				
367	WILKINSON LANE RESERVE	TELOPEA			Lot C DP 30632 Lot C DP 418094	СоР			Х						
368	WILLIAM WADE PARK	TELOPEA			Lot 19 DP 200858 Lot Z DP 31036	СоР			Х					Х	
369	WILLIAMS RESERVE	DUNDAS			Lot 1 DP 537117 Lot 75 DP 29597 Lot 77 DP 29597 Lot 9 DP 30193 Lot B DP 413671	СоР			Х						
370	WILLMOT RESERVE	TOONGABBIE	LOCAL		Lot 17 DP 35665	СоР			Х						

									LOC	AL GOVER	NMEN	NT ACT	CATEG	ORY
										USE	ı	NATUR	AL ARE	AS
MAP ID	NAME	SUBURB	HERITAGE	THREATENED ECOLOGICAL COMMUNITIES	PARCEL	LANDOWNER	CROWN RESERVE	CROWN PURPOSE	PARK	SPORTSGROUND GENERAL COMMUNITY L	HLAND	ESCARPMENT	WATERCOURSE	WETLAND
371	WILLSFORD HOMES PARK	NORTHMEAD			Lot 1 DP 1142321 Lot 53 DP 13906	СоР			Х					
372	WILSON AVENUE RESERVE	WINSTON HILLS			Lot 183 DP 230923	СоР			Χ					
373	WINJOY RESERVE	RYDALMERE			Lot 21 DP 203008	СоР			Χ					
374	WINSTON HILLS LIONS PARK	WINSTON HILLS			Lot 12 DP 233268 Lot 613 DP 228561 Lot 7 DP 253959	СоР			Х				X	
375	WINTON AVENUE RESERVE	NORTHMEAD		STIF	Lot 28 DP 229528	СоР			Χ					
376	WOODBERRY PARK	WINSTON HILLS			Lot 124 DP 237502	СоР			Χ					
377	WOODSTOCK ROAD RESERVE	CARLINGFORD			Lot 39 DP 221357	СоР			Χ					
378	YANA YIRABANA	NORTHMEAD		RFEF	Lot 1 DP 1081289 Lot 11 DP 771715 Lot 2 DP 506753 Lot 2 DP 224874 Lot 2 DP 598001 Lot 2 DP 731154 Lot 22 DP 632950	СоР					×		X	
					Part Lot 7023 DP 1028205	CROWN	55445	Public Recreation Nature Conservation			X		x	
379	YANUNG RESERVE	BEECROFT		BGHF	Lot 134 DP 203054	СоР			Х	Х			Х	

## **Appendix E: Land Category Maps**







Map A

# PARK SPORTSGROUND GENERAL COMMUNITY USE NATURAL AREAS OPERATIONAL CROWN WATERWAY CROWN RESERVATION / DEDICATION COMMONWEALTH





Map B



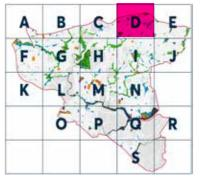
	PARK
	SPORTSGROUND
	GENERAL COMMUNITY USE
	NATURAL AREAS
	OPERATIONAL
/	CROWN WATERWAY
	CROWN RESERVATION / DEDICATION
	COMMONWEALTH



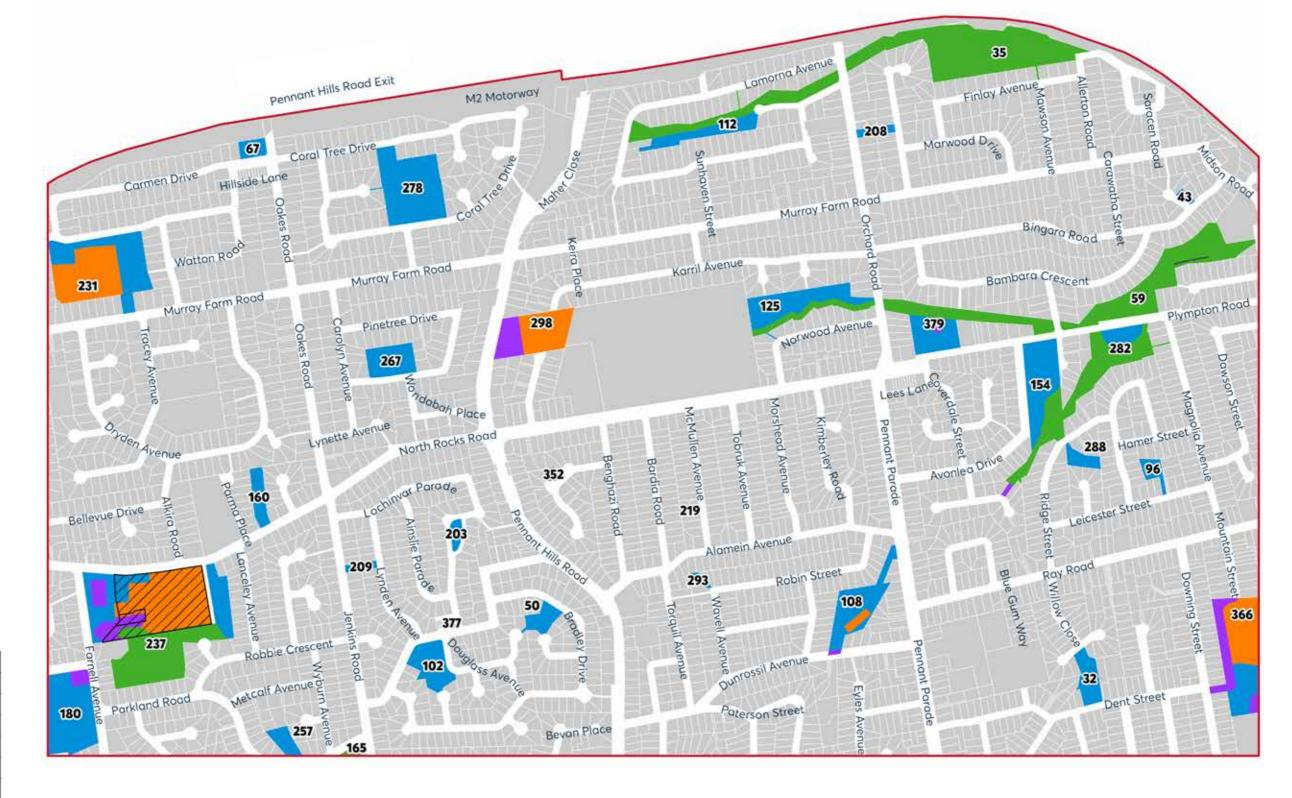
Map C







Map D



# PARK SPORTSGROUND GENERAL COMMUNITY USE NATURAL AREAS OPERATIONAL CROWN WATERWAY CROWN RESERVATION / DEDICATION

COMMONWEALTH




Map E







Map F

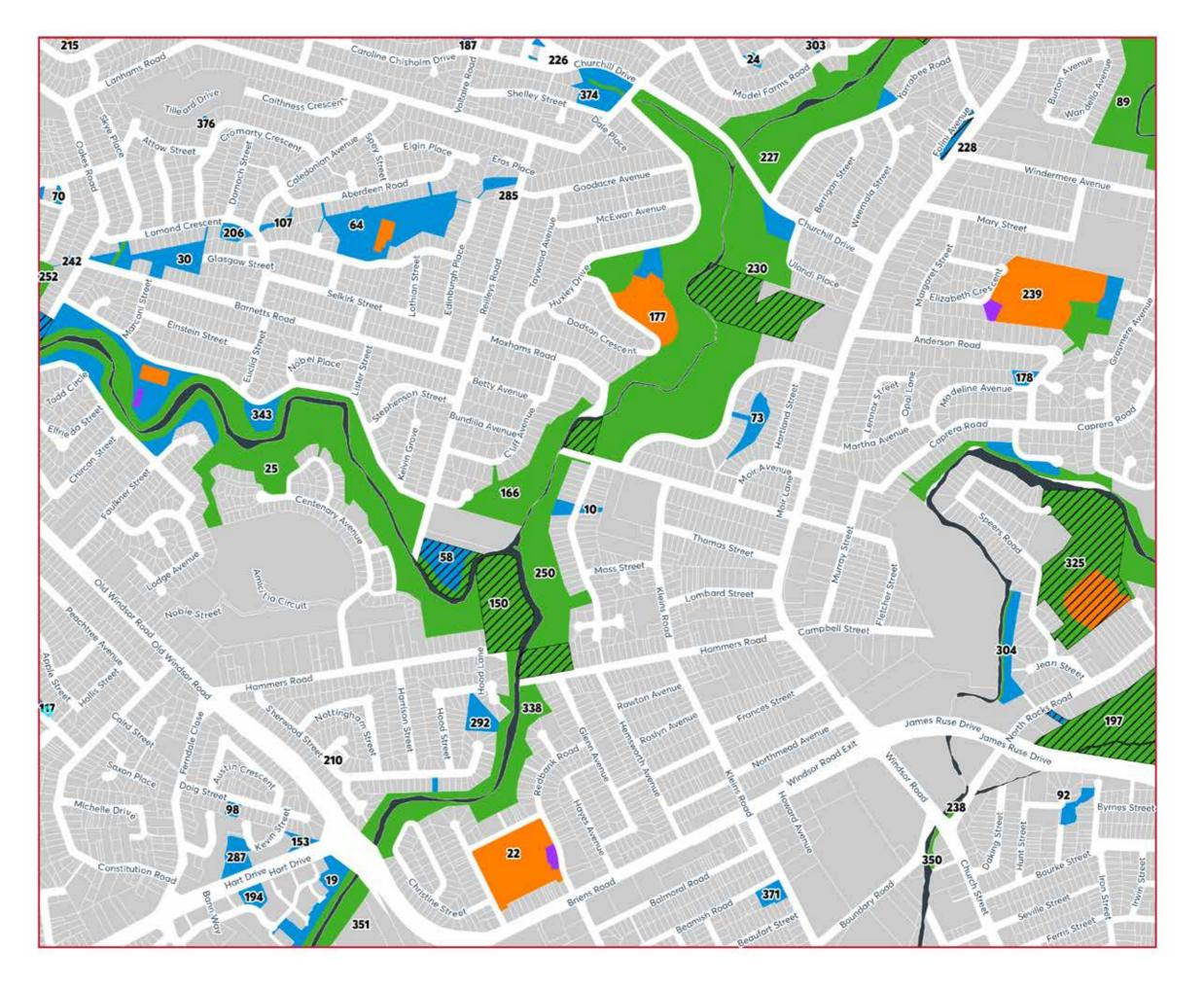


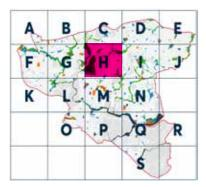




Map G







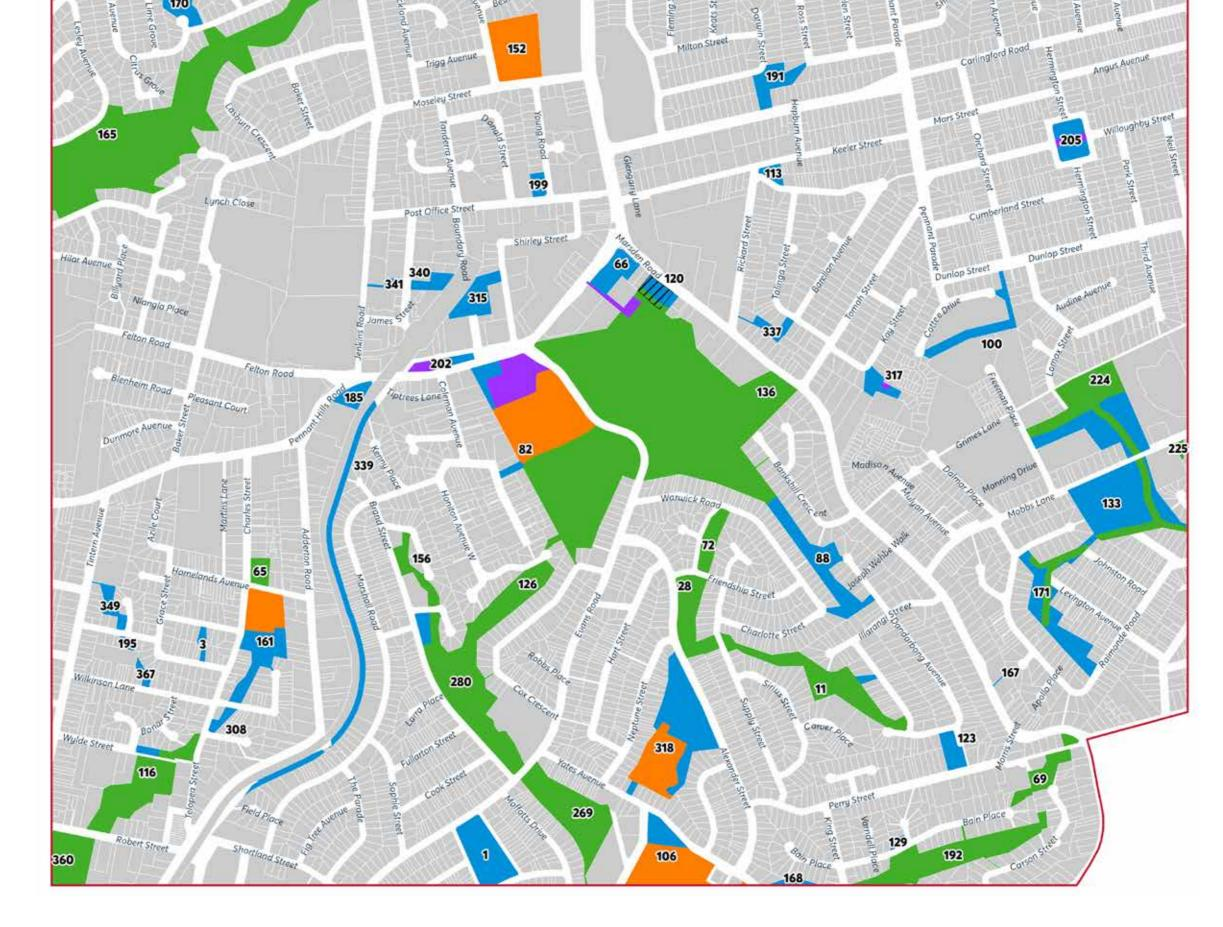
Map H







Map I

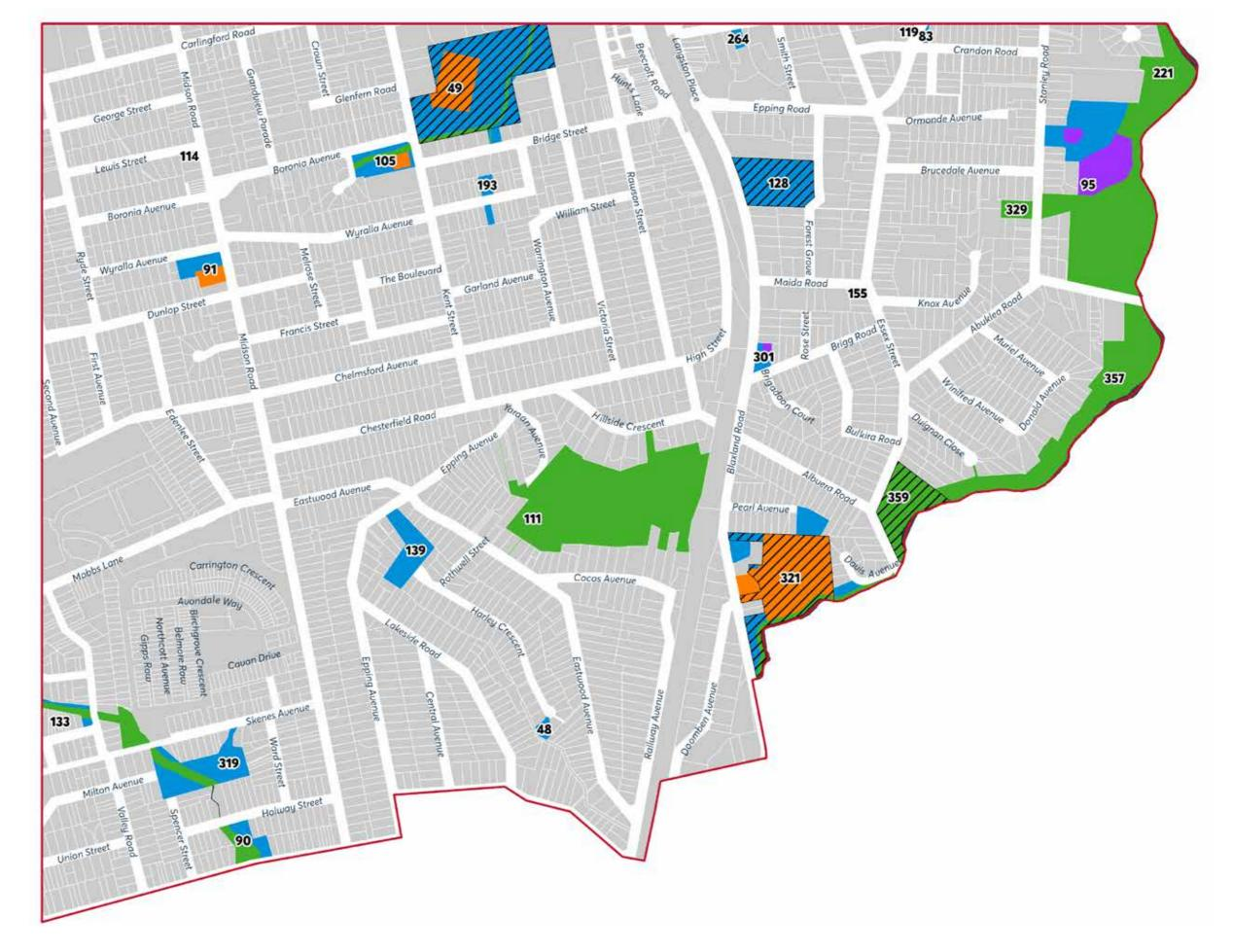


257

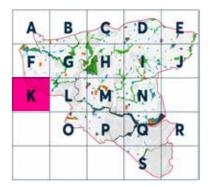
# PARK SPORTSGROUND GENERAL COMMUNITY USE NATURAL AREAS OPERATIONAL CROWN WATERWAY CROWN RESERVATION / DEDICATION COMMONWEALTH



Map J



# PARK SPORTSGROUND GENERAL COMMUNITY USE NATURAL AREAS OPERATIONAL CROWN WATERWAY CROWN RESERVATION / DEDICATION COMMONWEALTH



Map K

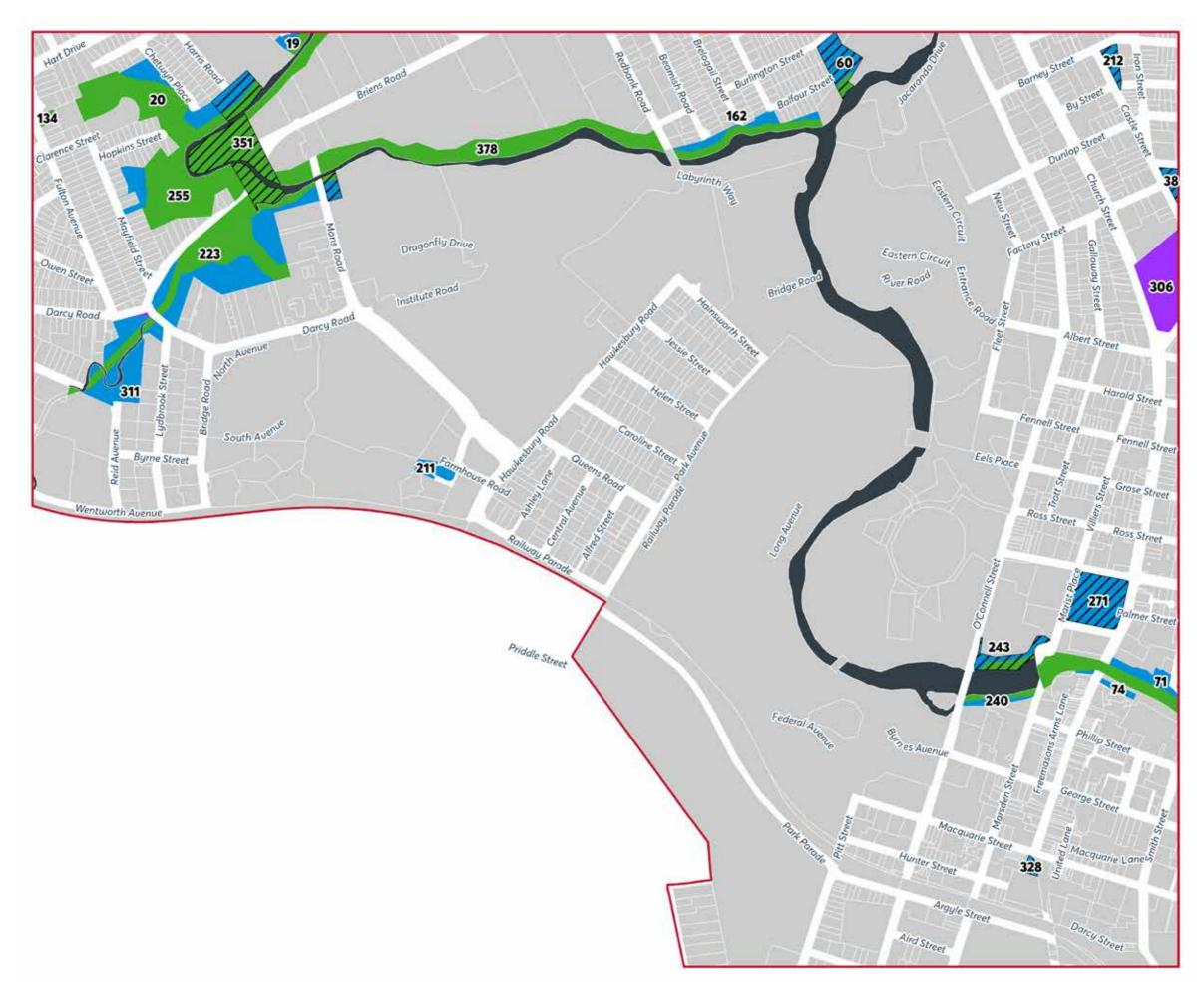






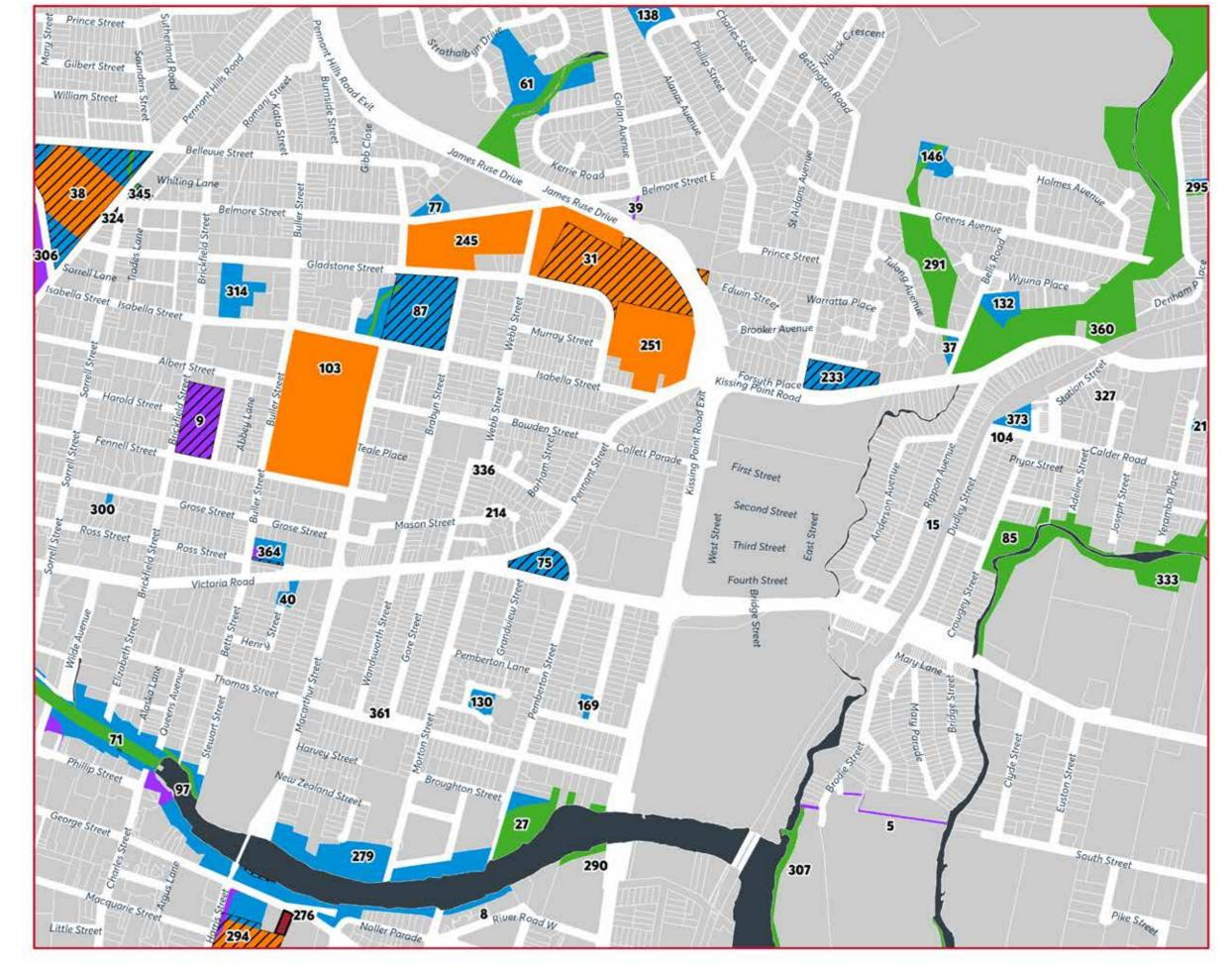
Map L







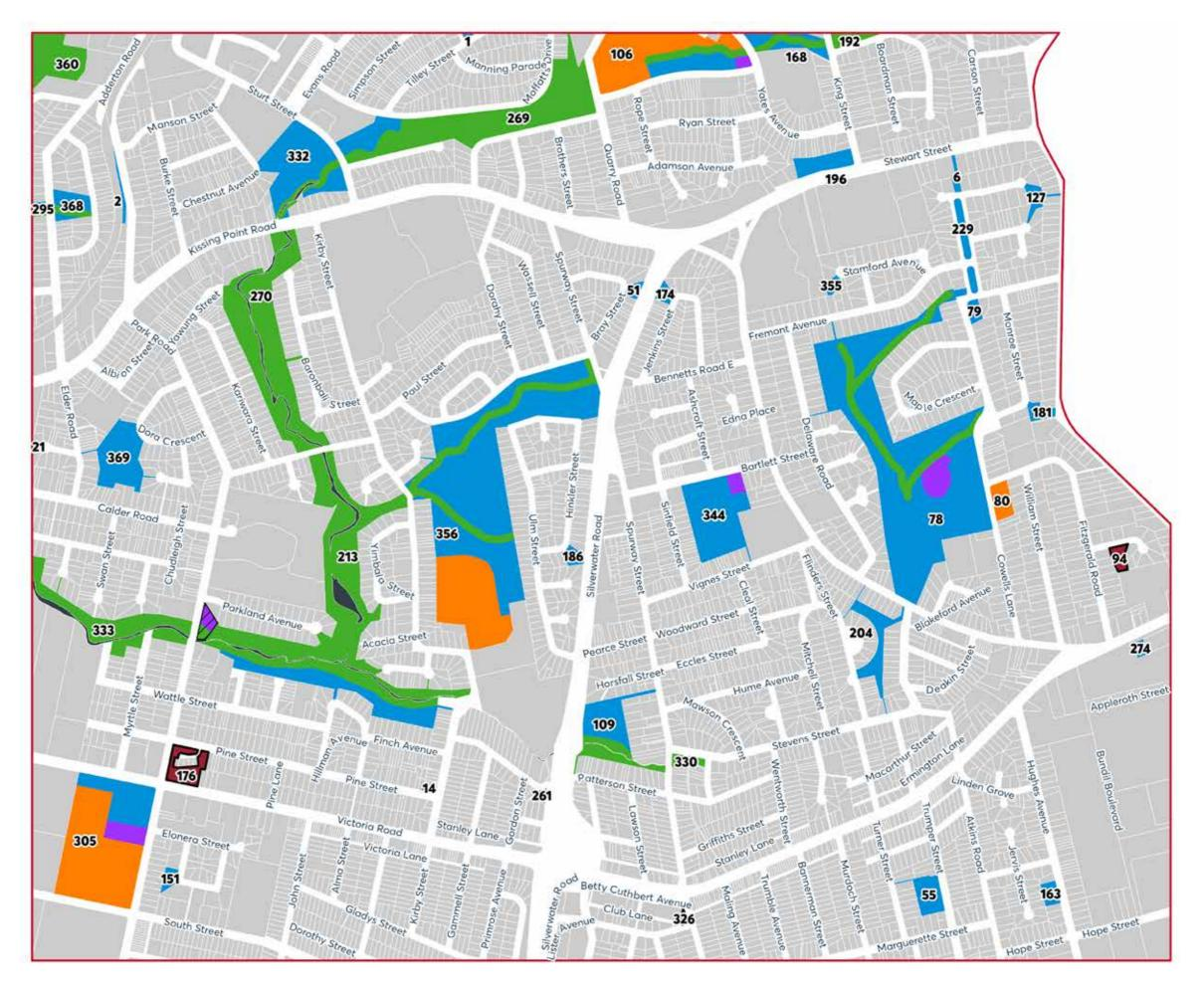
Map M













Map O



GENERAL COMMUNITY USE

NATURAL AREAS

OPERATIONAL

CROWN WATERWAY

CROWN RESERVATION /
DEDICATION

SPORTSGROUND

**KEY** 

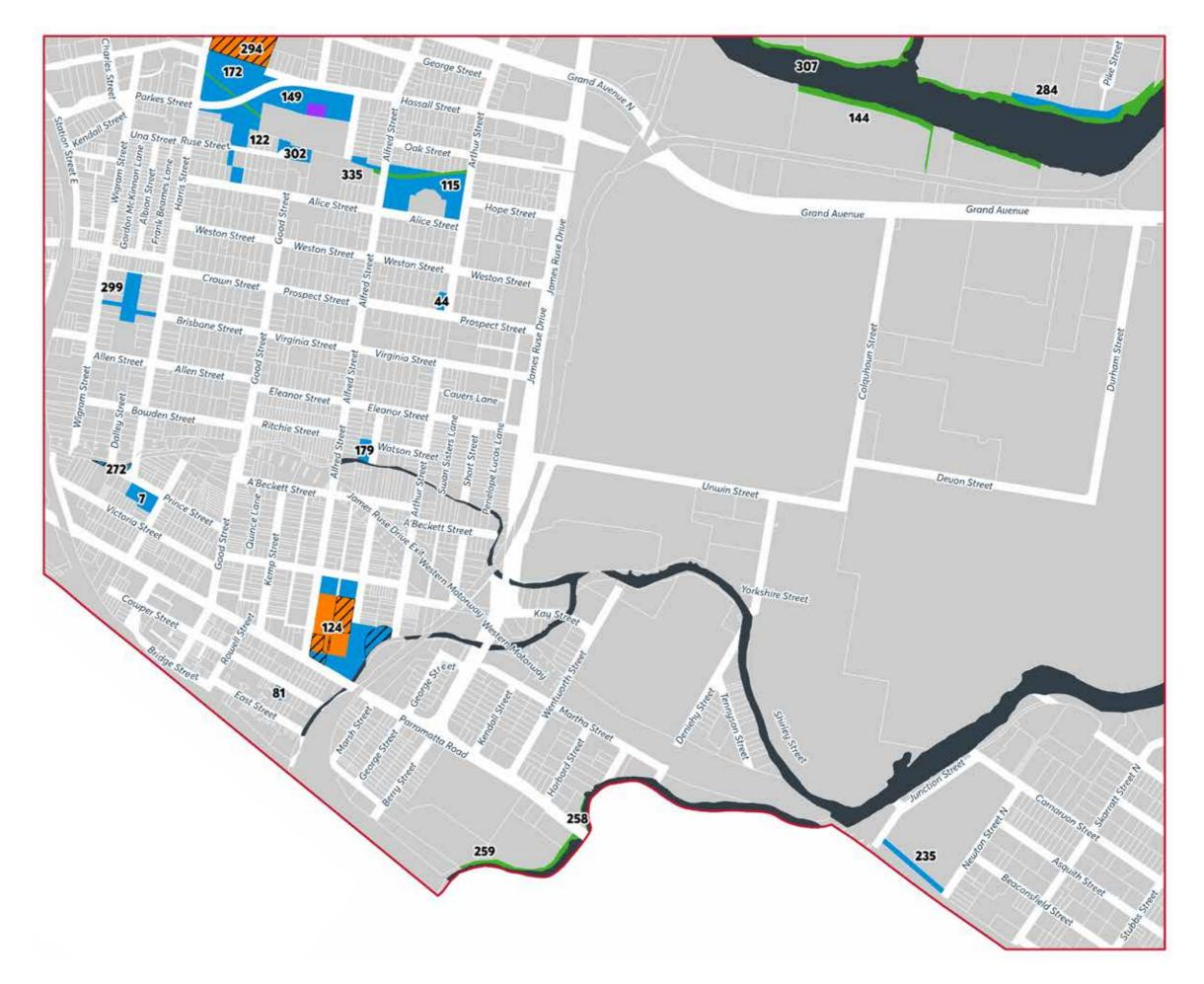
PARK

COMMONWEALTH



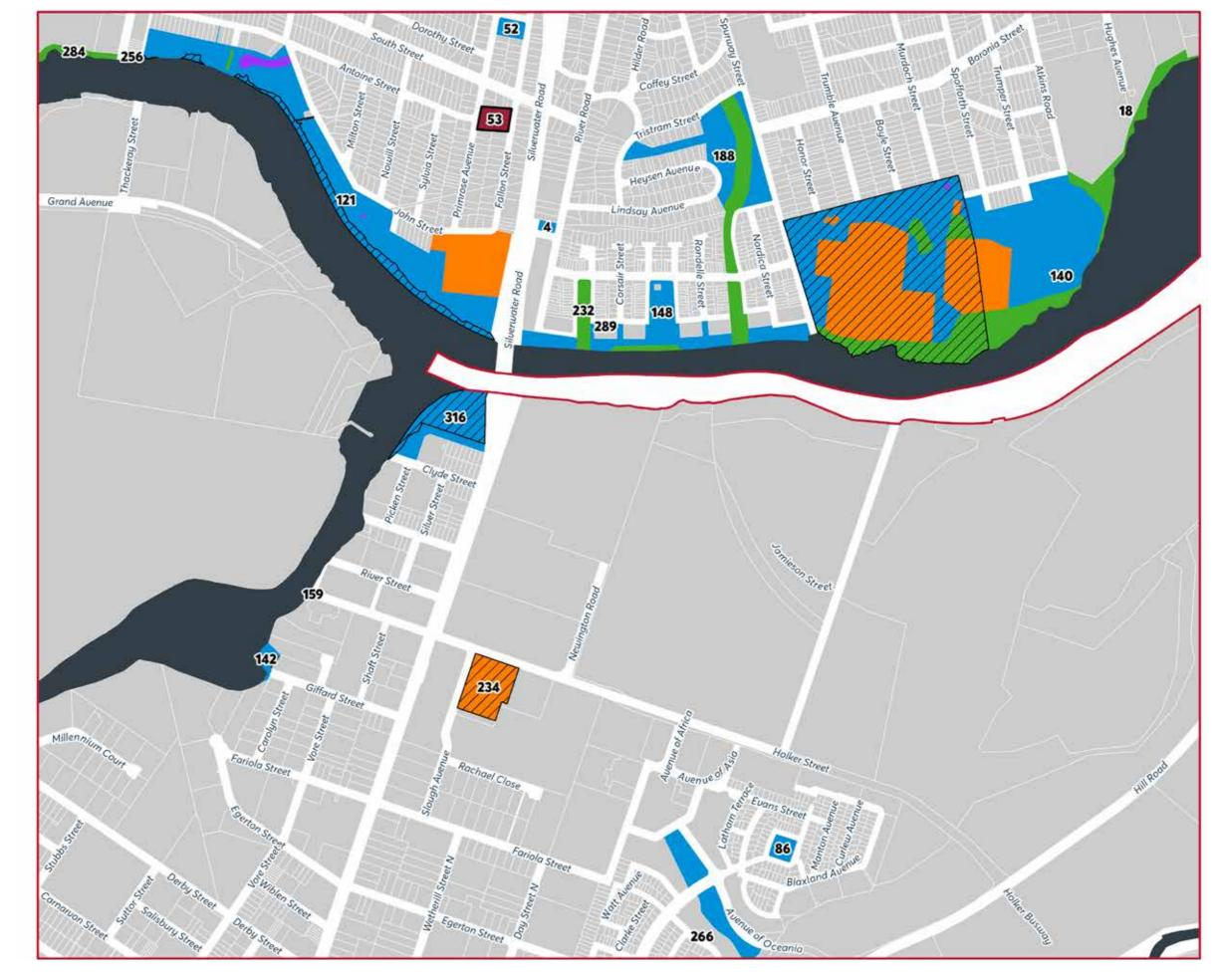
Map P







Map Q



# PARK SPORTSGROUND GENERAL COMMUNITY USE NATURAL AREAS OPERATIONAL CROWN WATERWAY CROWN RESERVATION / DEDICATION COMMONWEALTH




Map R







266 Old Hill Link 310 157




Homebush Bay Drive Exit

# **Appendix F: Multiple Category Maps**

# **Allan Cunningham Reserve**



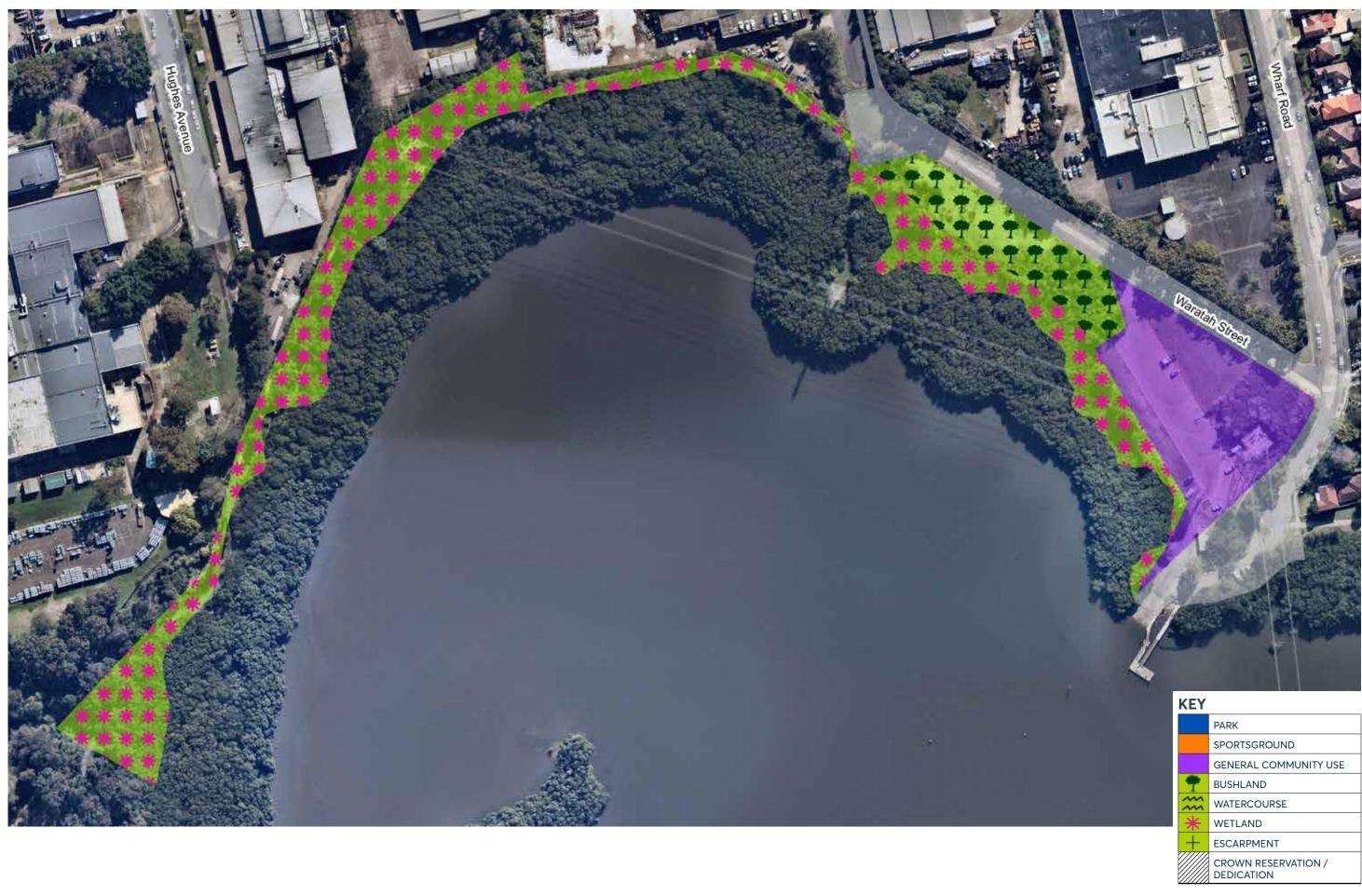
**Armagh Park** 





City of Parramatta | Community and Crown Land Plan of Management

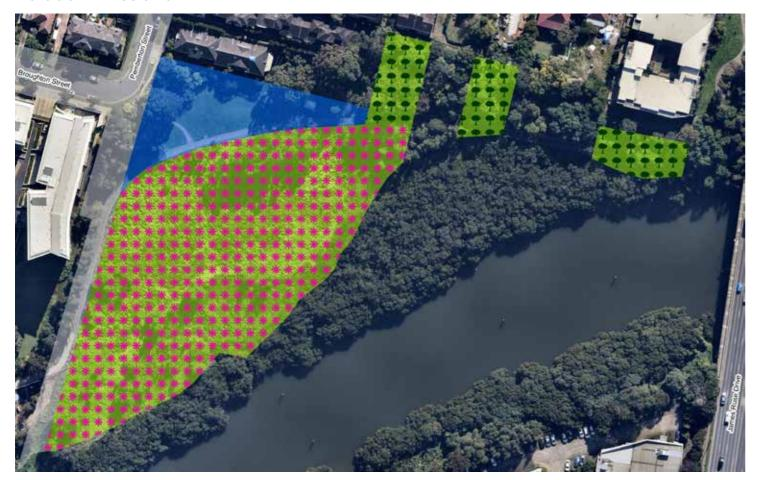
#### **Archer Park**



# Arrunga Gardens



## **Baludarri Wetland**



# **Arthur Phillip Park**





## **Backhousia Reserve**




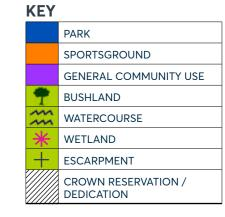
City of Parramatta | Community and Crown Land Plan of Management

# **Barayly Park**

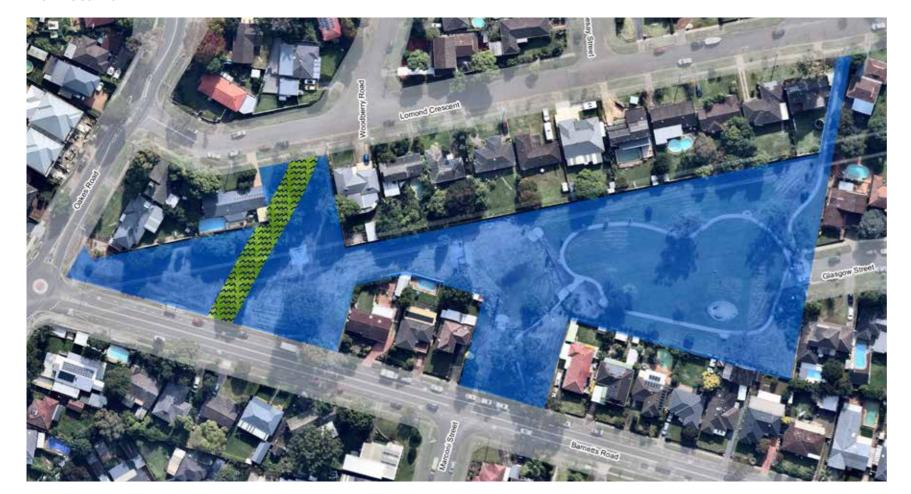


# **Barclay Road Reserve**




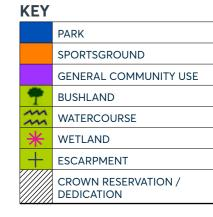


# **Barnett Park**



## **Beaconsfield Street Reserve**

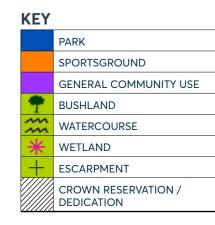




## **Beecroft Reserve South**






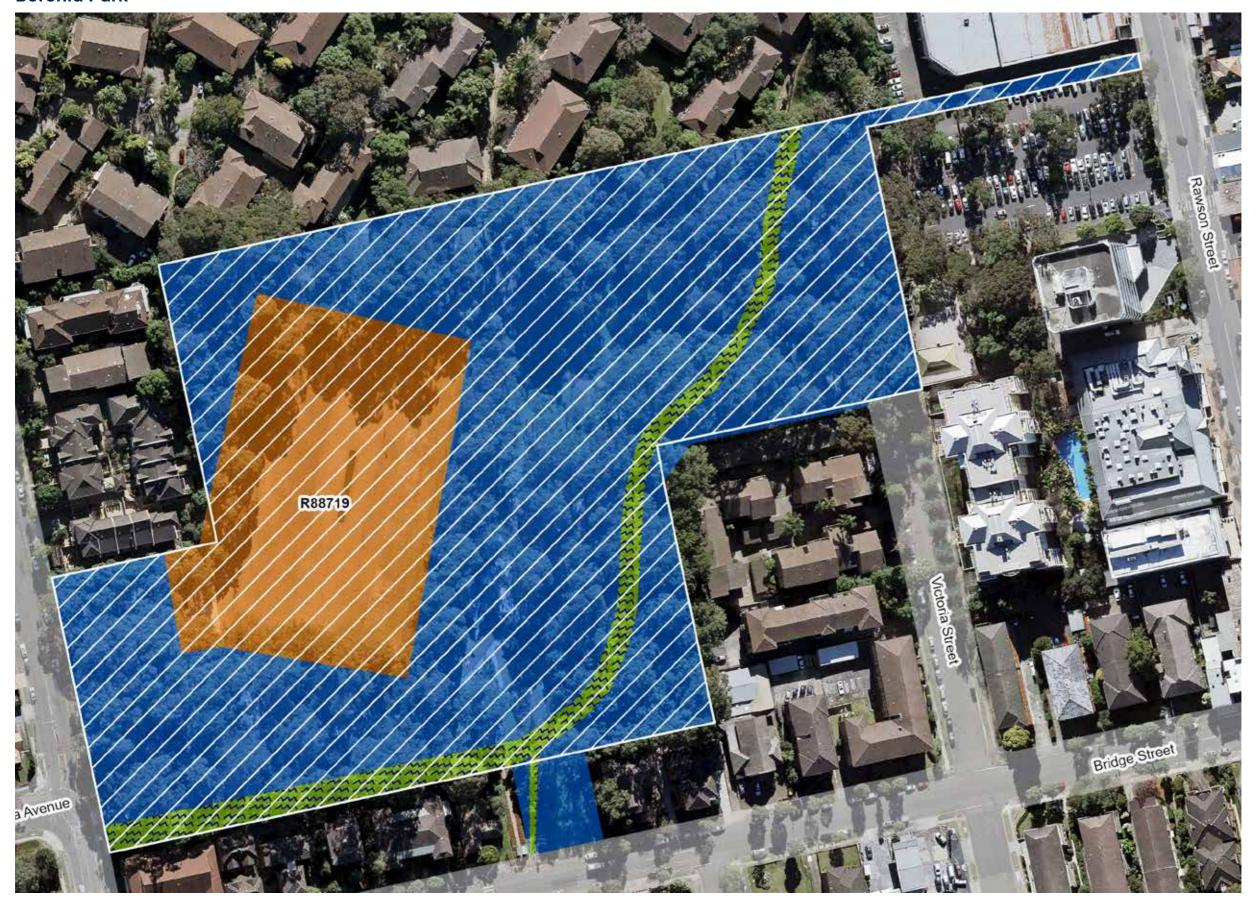


# Belmore Park





#### **Boronia Park**



# PARK SPORTSGROUND GENERAL COMMUNITY USE BUSHLAND WATERCOURSE WETLAND + ESCARPMENT CROWN RESERVATION / DEDICATION

#### **Bruce Cole Reserve**



# **Buckley Park**






# **Bundilla Forest**



# Burawa Reserve



# **Burlington Memorial Park**





	PARK
	SPORTSGROUND
	GENERAL COMMUNITY USE
7	BUSHLAND
~	WATERCOURSE
*	WETLAND
+	ESCARPMENT
	CROWN RESERVATION / DEDICATION

## **Burnside Gollan Reserve**



# **Caber Park**






# Calangara Park



#### **Caroline Chisholm Park**





#### **CBD Foreshore Reserve**



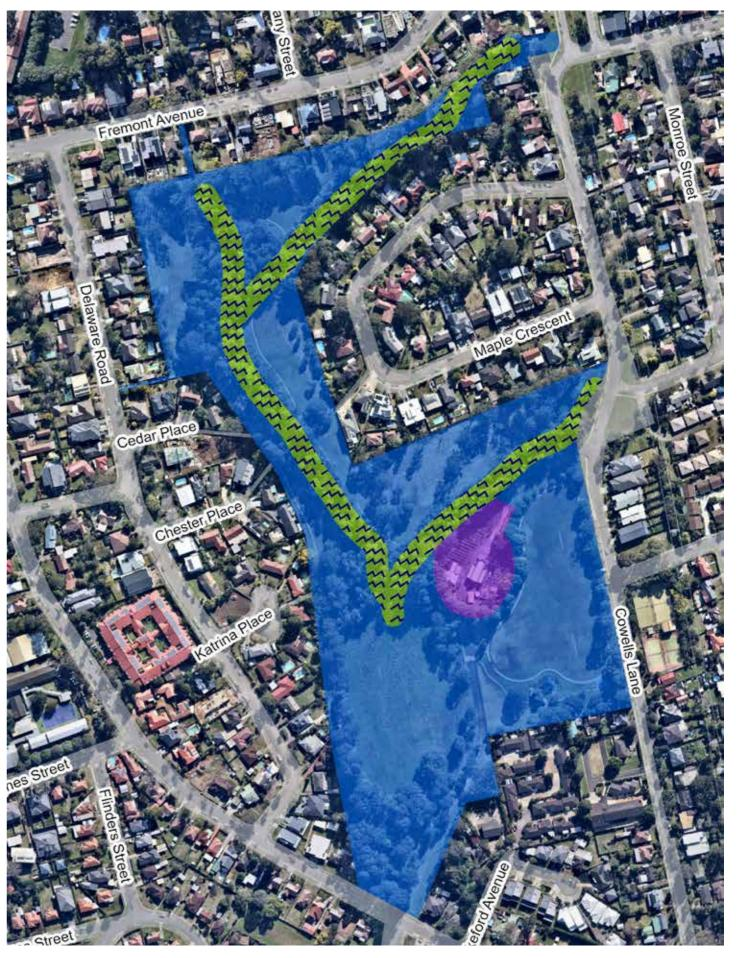
# **Coopers Creek Reserve**



#### **KEY**

	PARK	
	SPORTSGROUND	
	GENERAL COMMUNITY USE	
7	BUSHLAND	
m	WATERCOURSE	
*	WETLAND	
+	ESCARPMENT	
	CROWN RESERVATION / DEDICATION	

## **Cowells Lane Reserve**



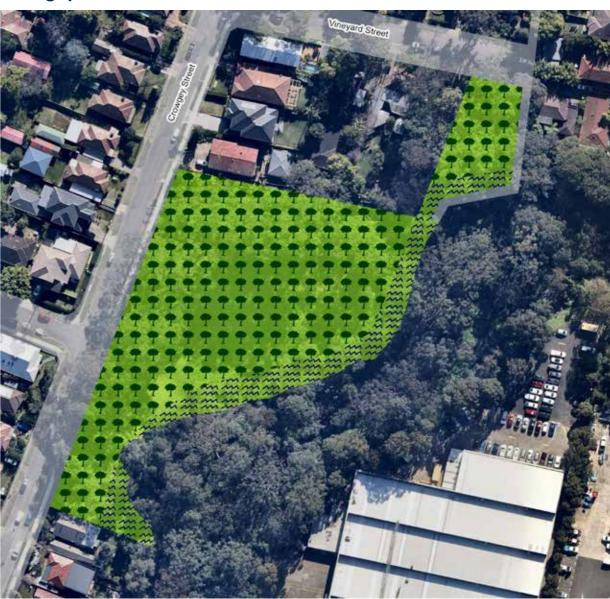
142 of 205

City of Parramatta | Community and Crown Land Plan of Management

#### **Cox Park**

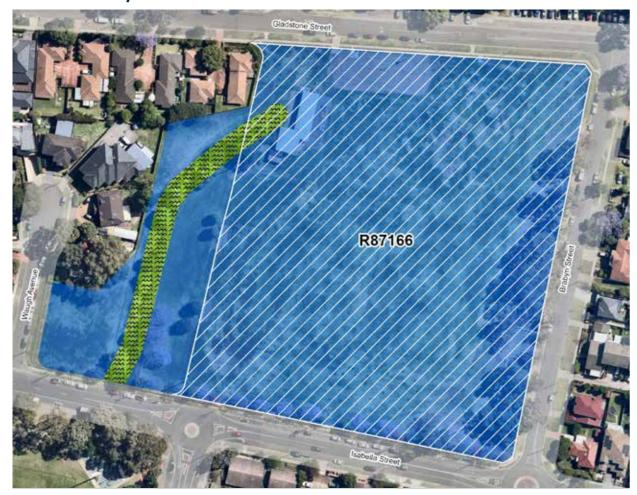


# **Crowgey Street Reserve**





# Dan Mahoney Reserve



# **Darling Mills Creek Reserve**




#### **KEY**


KEI		
	PARK	
	SPORTSGROUND	
	GENERAL COMMUNITY USE	
7	BUSHLAND	
33	WATERCOURSE	
*	WETLAND	
+	ESCARPMENT	
	CROWN RESERVATION / DEDICATION	

City of Parramatta | Community and Crown Land Plan of Management

# **David Hamilton Reserve**



**David Scott Reserve** 



**Deakin Park** 



#### **KEY**

PARK

SPORTSGROUND

GENERAL COMMUNITY USE

BUSHLAND

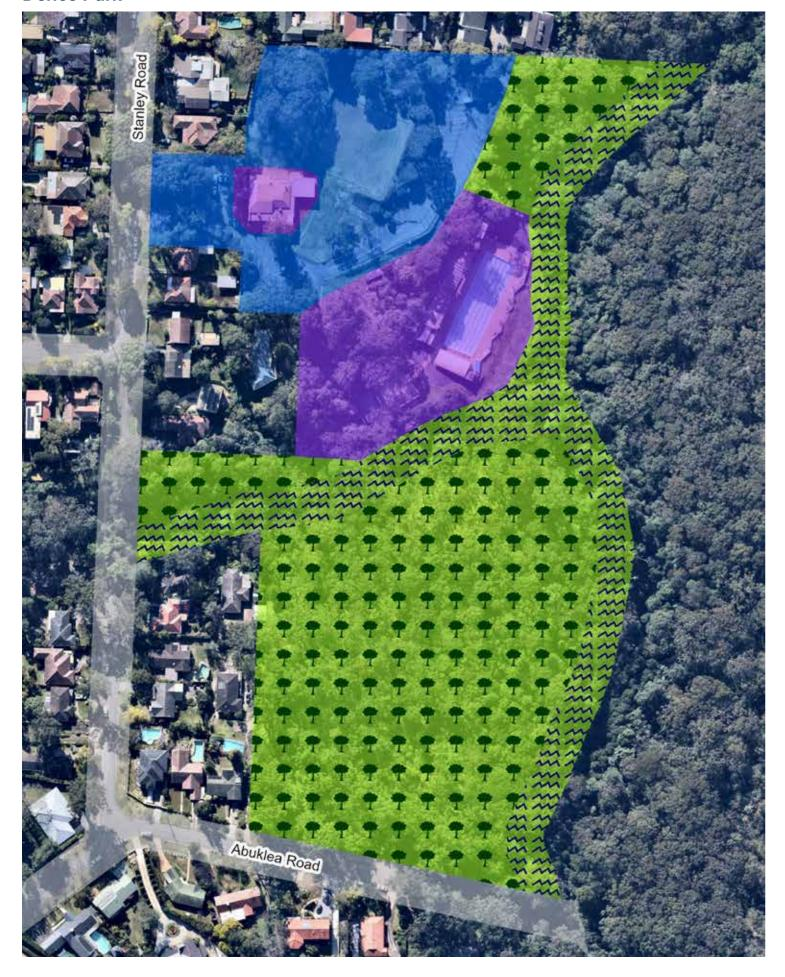
WATERCOURSE

WETLAND


ESCARPMENT

CROWN RESERVATION /
DEDICATION

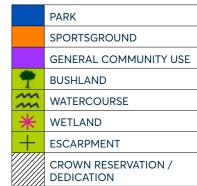
#### **Dence Park**



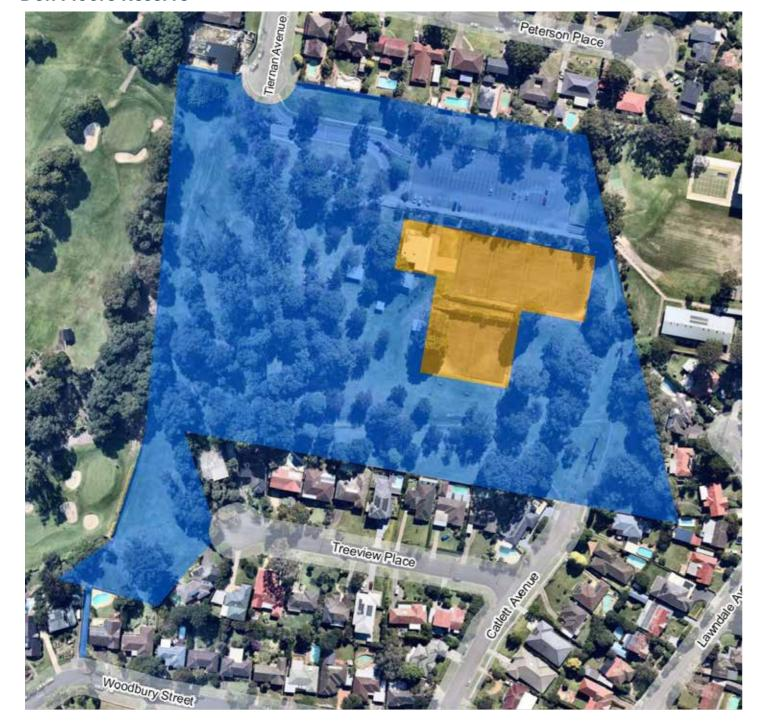
#### **Dixon Park**



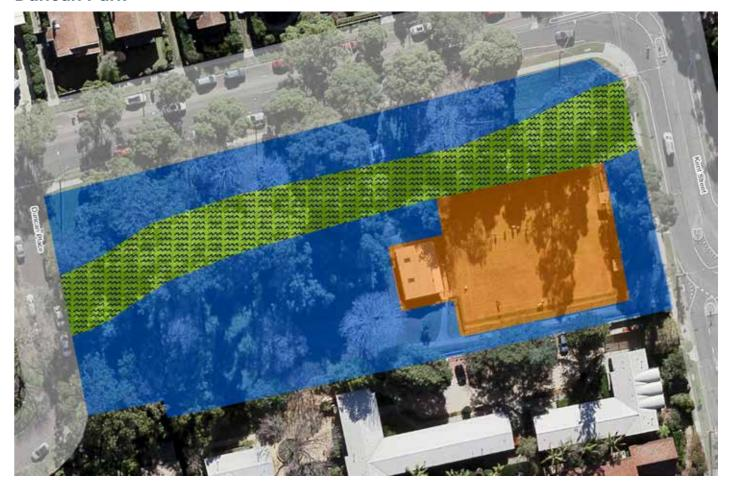




#### **Don Moore Reserve**



# **Duncan Park**



#### **KEY**

	PARK
	SPORTSGROUND
	GENERAL COMMUNITY USE
*	BUSHLAND
33	WATERCOURSE
*	WETLAND
+	ESCARPMENT
	CROWN RESERVATION / DEDICATION

#### **Dundas Park**

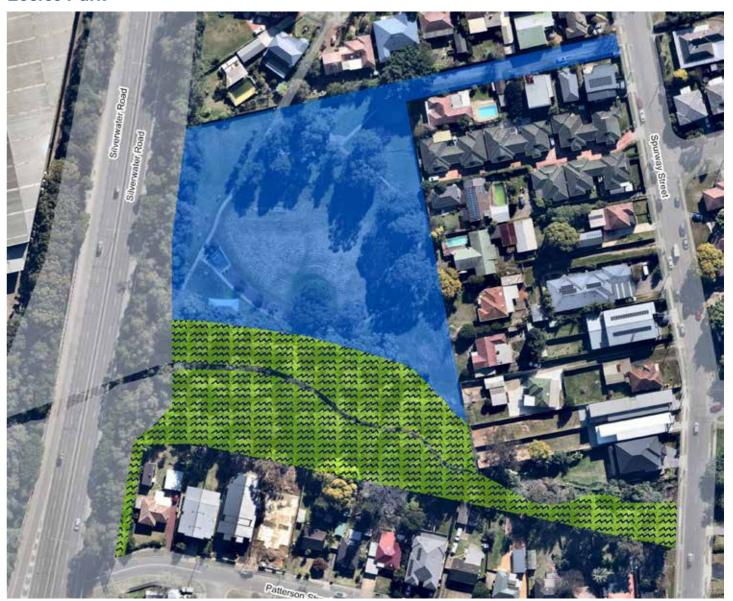




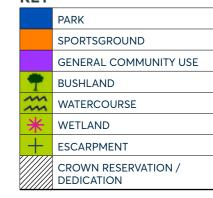
#### **Dunrossil Park**



#### **Eccles Park**



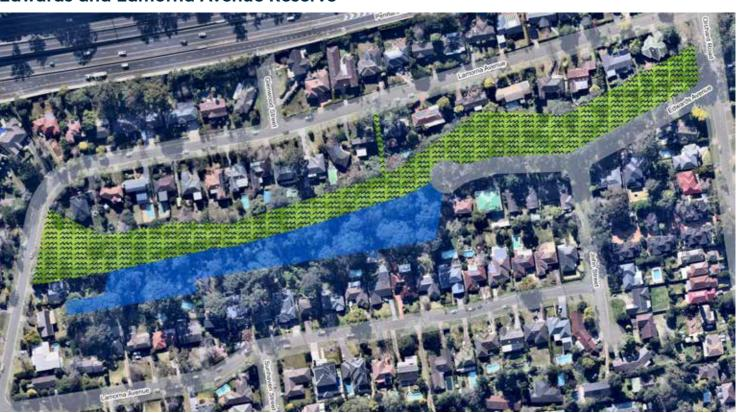
#### **KEY**



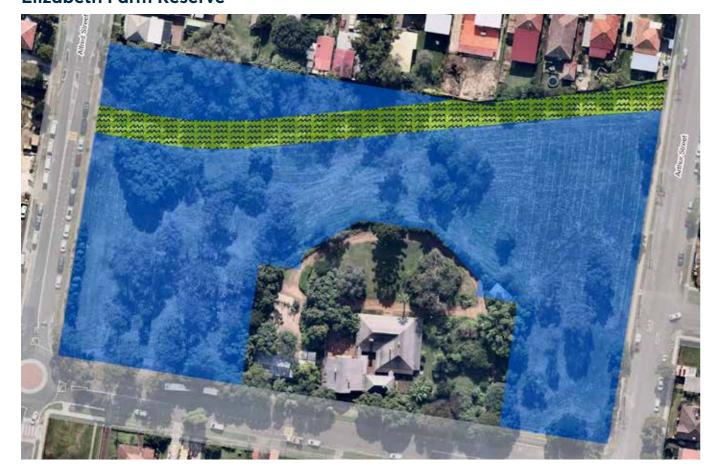
# **Edna Hunt Sanctuary**



#### **Edwards and Lamorna Avenue Reserve**



**Elizabeth Farm Reserve** 





#### **Elizabeth Macarthur Reserve**



#### **Emma Crescent Reserve**



# **Eric Mobbs Memorial Park**



#### **KEY**

PARK

SPORTSGROUND

GENERAL COMMUNITY USE

BUSHLAND

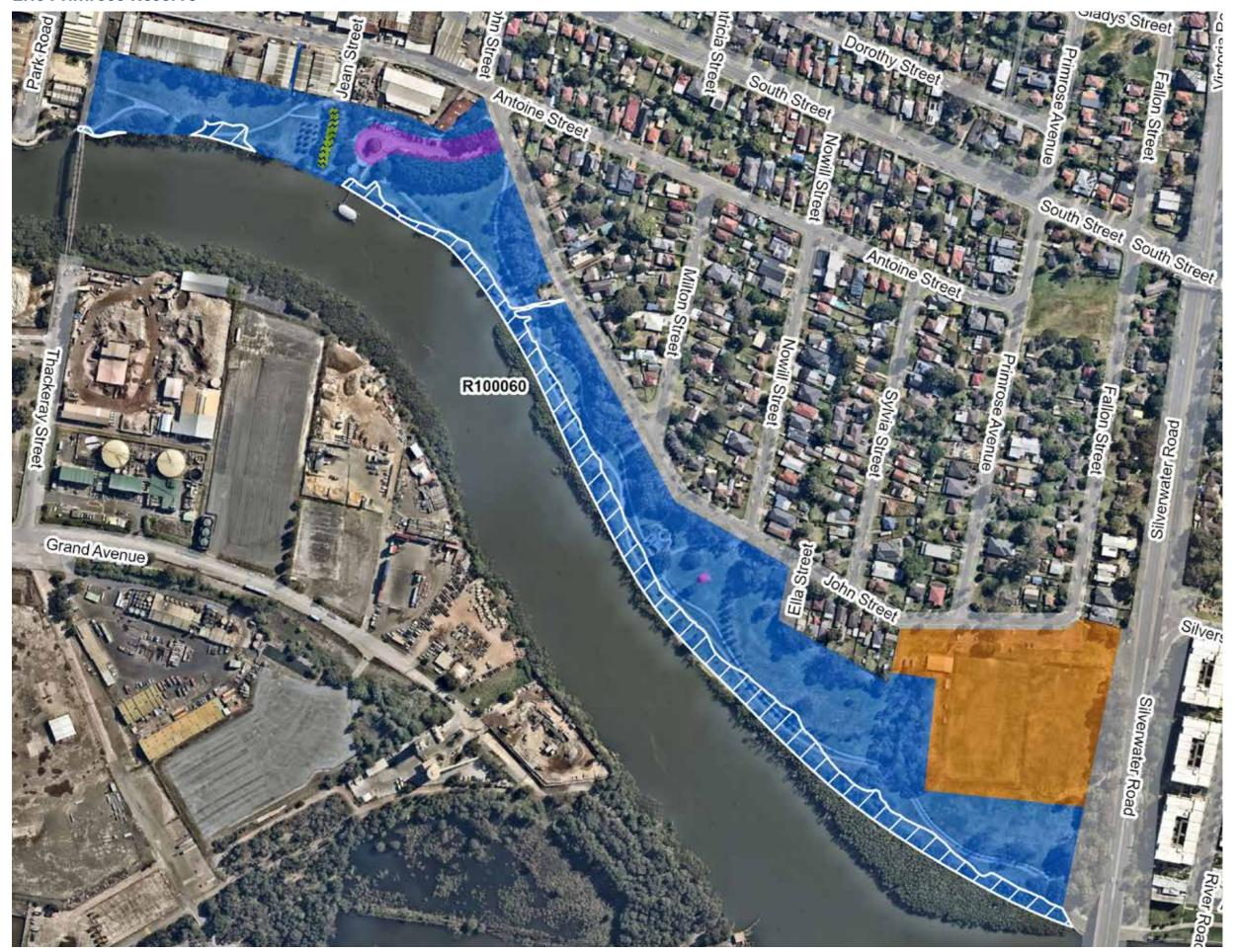
WATERCOURSE

WETLAND

ESCARPMENT

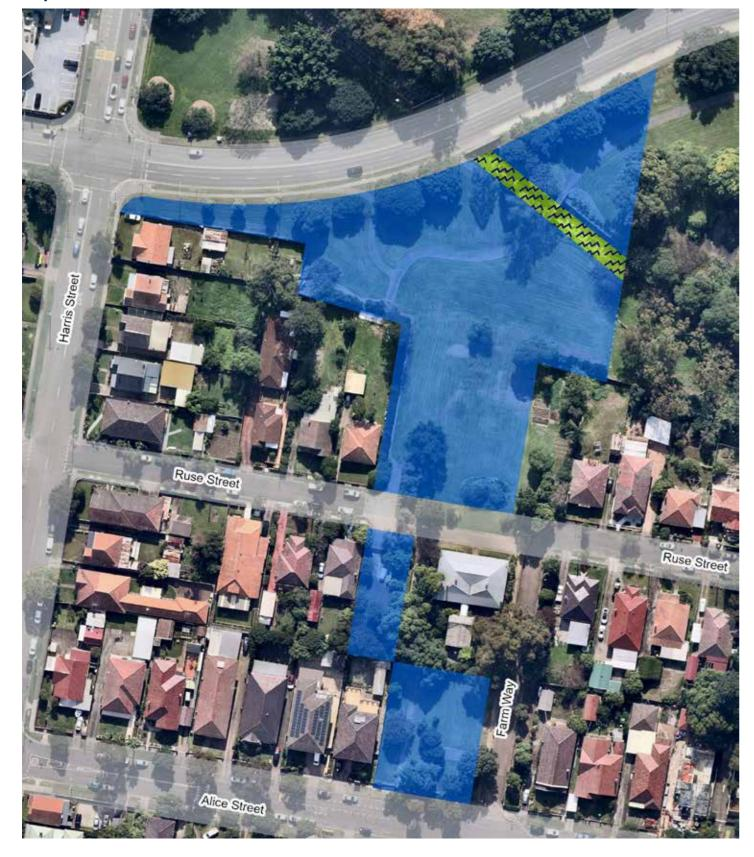
CROWN RESERVATION /
DEDICATION

#### **Eric Primrose Reserve**





# **Experiment Farm Reserve**



F.S. Garside Park





SPORTSGROUND

GENERAL COMMUNITY USE

BUSHLAND

WATERCOURSE

\* WETLAND


+ ESCARPMENT

CROWN RESERVATION / DEDICATION


# **Finch Reserve**



# Fitzgerald Forest

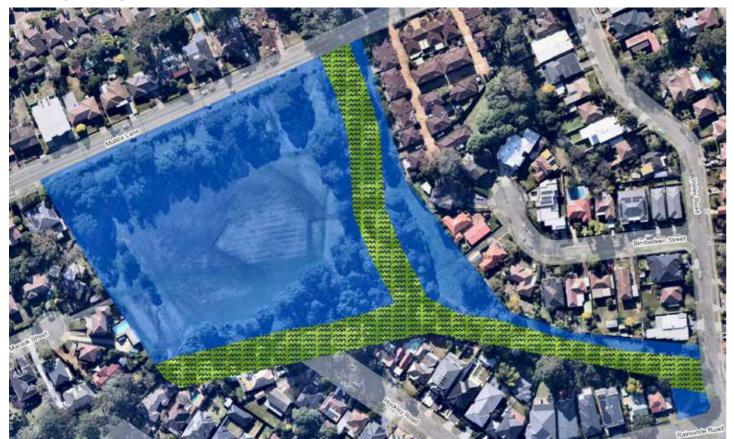


Fred Robertson Park



KEY	KEY	
	PARK	
	SPORTSGROUND	
	GENERAL COMMUNITY USE	
*	BUSHLAND	
m	WATERCOURSE	
*	WETLAND	
+	ESCARPMENT	
	CROWN RESERVATION / DEDICATION	

# Fred Spurway Park



# Galaringi




# PARK SPORTSGROUND GENERAL COMMUNITY USE BUSHLAND WATERCOURSE WETLAND ESCARPMENT CROWN RESERVATION / DEDICATION

# **Gallery Gardens**



#### **Gibbons Reserve**







# George Kendall Riverside Park




#### **Greens Avenue Reserve**



#### **Haines Avenue Reserve**



# **Hambledon Cottage Reserve**



#### **KEY**

PARK

SPORTSGROUND

GENERAL COMMUNITY USE

BUSHLAND

WATERCOURSE

WETLAND

ESCARPMENT

CROWN RESERVATION /
DEDICATION

# **Hammers Road Reserve**




# **Hazlewood Rose Park**



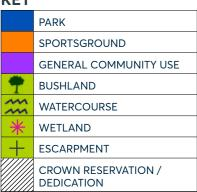
#### **KEY**

	PARK
	SPORTSGROUND
	GENERAL COMMUNITY USE
7	BUSHLAND
~	WATERCOURSE
*	WETLAND
+	ESCARPMENT
	CROWN RESERVATION / DEDICATION

# **Herbert Rumsey Reserve**



#### **KEY**



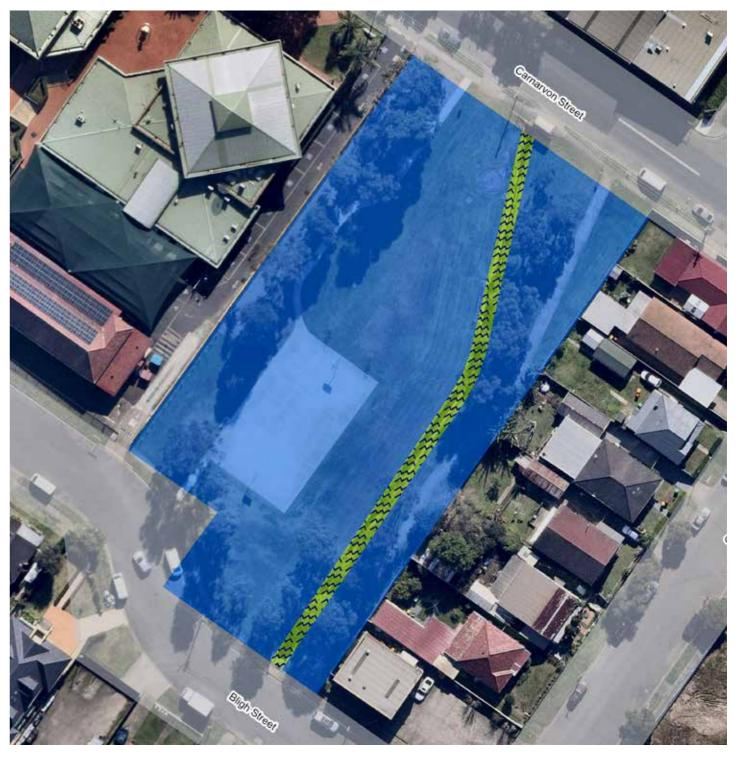
#### **Homelands Reserve**



# **Hospital Farm Reserve**



# **Hume Park**



#### **KEY**

	PARK
	SPORTSGROUND
	GENERAL COMMUNITY USE
7	BUSHLAND
m	WATERCOURSE
*	WETLAND
+	ESCARPMENT
	CROWN RESERVATION / DEDICATION

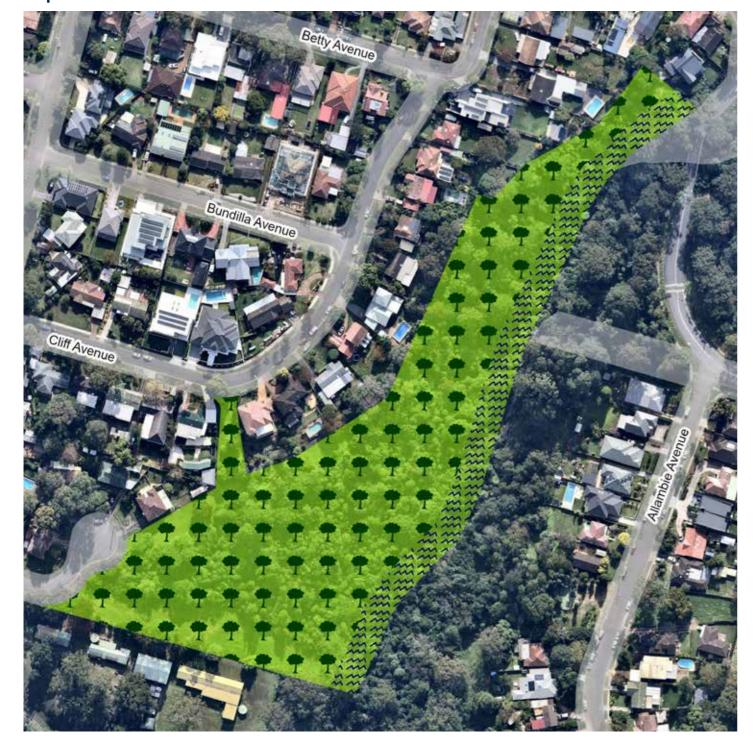
#### **Hunts Creek Reserve**






162 of 205

# Impeesa Reserve




#### Iona Creek Reserve



#### **KEY**

	PARK
	SPORTSGROUND
	GENERAL COMMUNITY USE
7	BUSHLAND
3	WATERCOURSE
*	WETLAND
+	ESCARPMENT
	CROWN RESERVATION / DEDICATION

#### **James Hoskin Reserve**



#### **James Ruse Reserve**





#### **John Curtin Reserve**



# John Wearne Reserve



#### **KEY**

	PARK
	SPORTSGROUND
	GENERAL COMMUNITY USE
7	BUSHLAND
m	WATERCOURSE
*	WETLAND
+	ESCARPMENT
	CROWN RESERVATION / DEDICATION

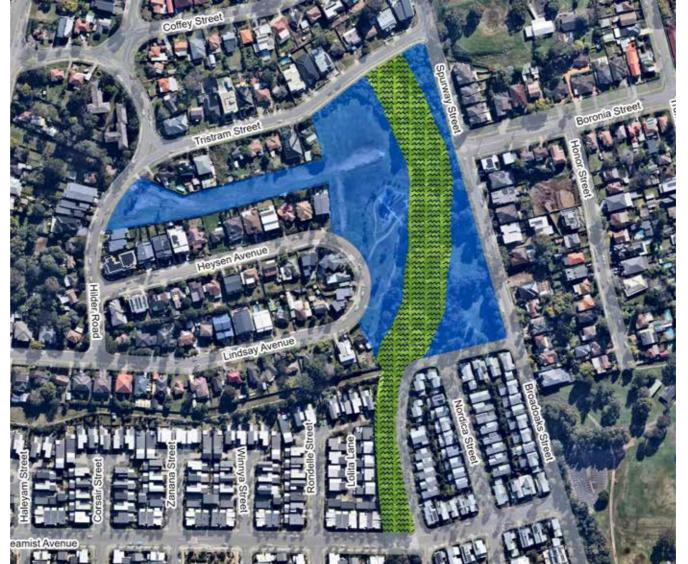
#### **Jones Park**



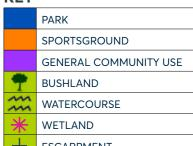
**Jubilee Park** 



Ken Newman Park



**KEY** 

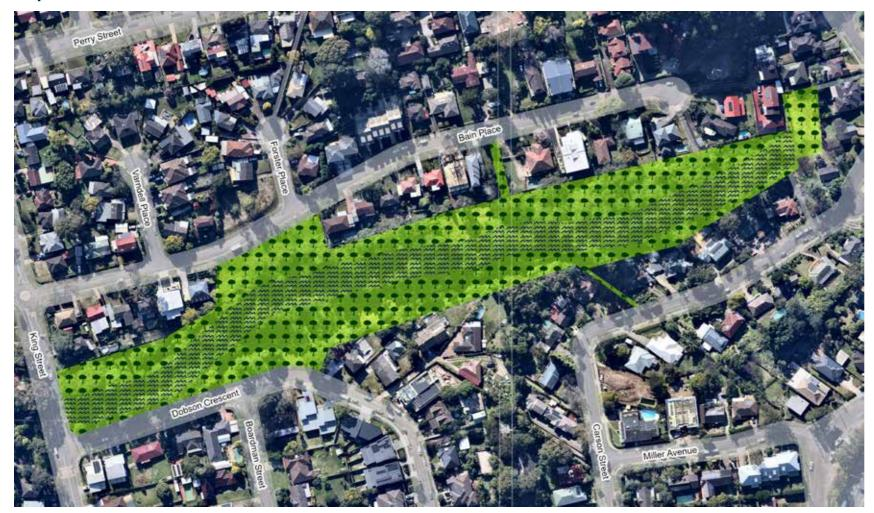


+ ESCARPMENT

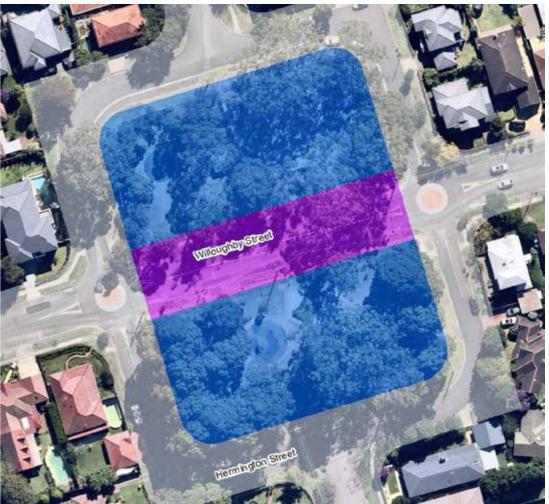
CROWN RESERVATION / DEDICATION

City of Parramatta | Community and Crown Land Plan of Management


# Kilpack Park



**Loftus Square** 



Lloyds Avenue Reserve



PARK

SPORTSGROUND

GENERAL COMMUNITY USE

BUSHLAND

WATERCOURSE

WETLAND

ESCARPMENT

CROWN RESERVATION /
DEDICATION

# Lake Parramatta Reserve



# **Lower Terrys Creek Bushland**



# KEY

	PARK
	SPORTSGROUND
	GENERAL COMMUNITY USE
7	BUSHLAND
~	WATERCOURSE
*	WETLAND
+	ESCARPMENT
	CROWN RESERVATION / DEDICATION

#### Marri Badoo Reserve



# **Mays Hill Reserve**



# PARK SPORTSGROUND GENERAL COMMUNITY USE BUSHLAND WATERCOURSE WETLAND

**KEY** 

+ ESCARPMENT

CROWN RESERVATION / DEDICATION

# McCoy Park



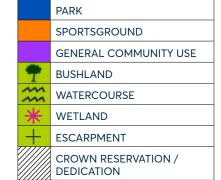


# Middle Terrys Creek Bushland



#### **Midson Road Bushland**



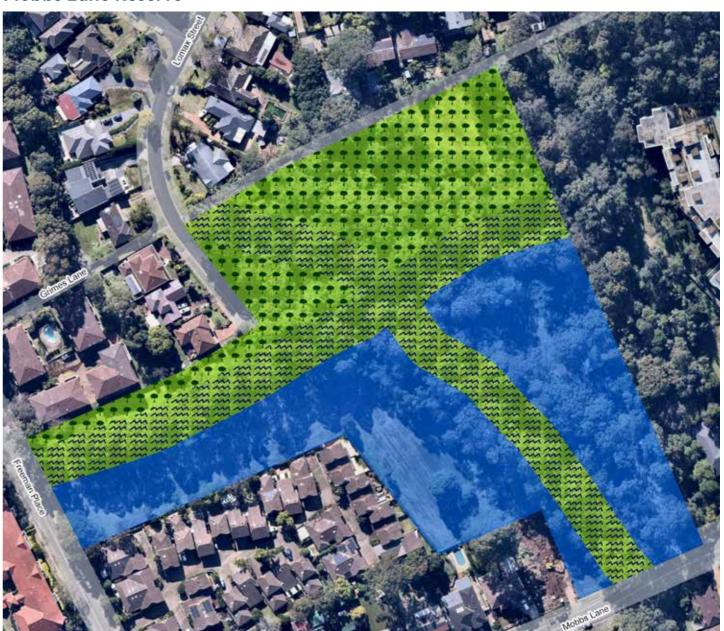


**KEY** 

#### Milson Park

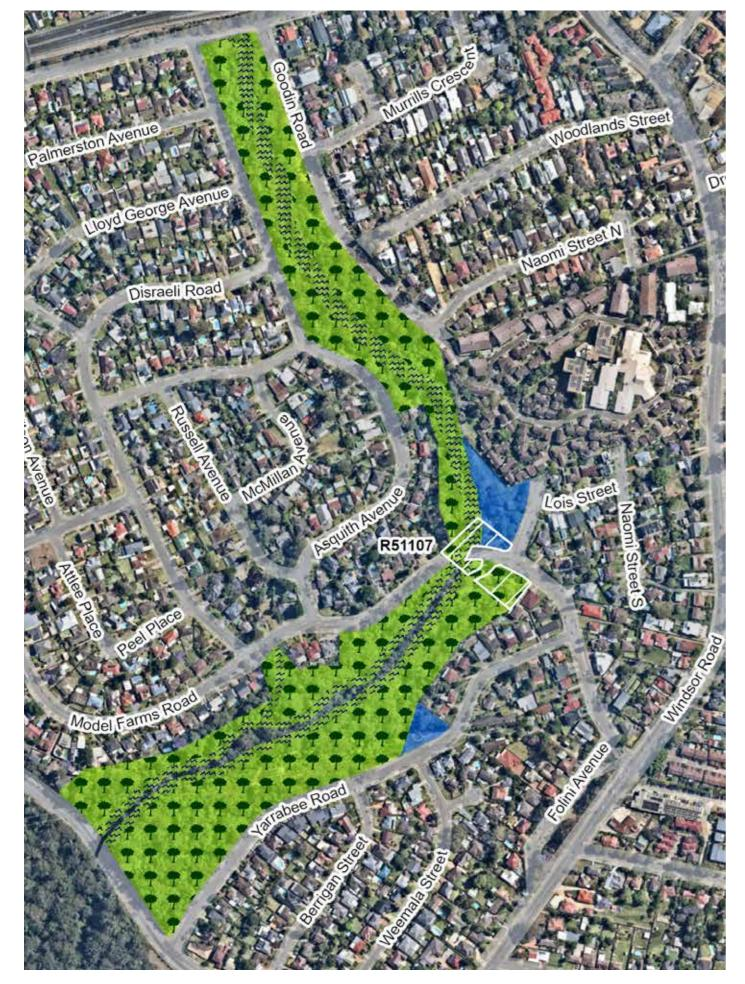


# **Mobbs Lane Reserve**



# PARK SPORTSGROUND GENERAL COMMUNITY USE BUSHLAND WATERCOURSE WETLAND + ESCARPMENT CROWN RESERVATION / DEDICATION


#### **Model Farms Reserve**



# **Moxham Park**



# **Murray Farm Reserve**



# **Navy Park**



# **Noller Park**



SPORTSGROUND

GENERAL COMMUNITY USE

BUSHLAND

WATERCOURSE

WETLAND

ESCARPMENT

CROWN RESERVATION /
DEDICATION

**KEY** 

PARK

City of Parramatta | Community and Crown Land Plan of Management

174 of 205

# **North Rocks Park**





#### **Northmead Reserve**







#### **Oakes Reserve**



O'Connell Street Reserve



**Old Kings Foreshore Reserve** 




#### **KEY**



# Ollie Webb Reserve



# Otto Losco Reserve



#### **KEY**

	PARK
	SPORTSGROUND
	GENERAL COMMUNITY USE
7	BUSHLAND
~	WATERCOURSE
*	WETLAND
+	ESCARPMENT
	CROWN RESERVATION / DEDICATION

#### **Palestine Park**




#### **KEY**

	PARK
	SPORTSGROUND
	GENERAL COMMUNITY USE
7	BUSHLAND
m	WATERCOURSE
*	WETLAND
+	ESCARPMENT
	CROWN RESERVATION / DEDICATION

# Parabianga Reserve



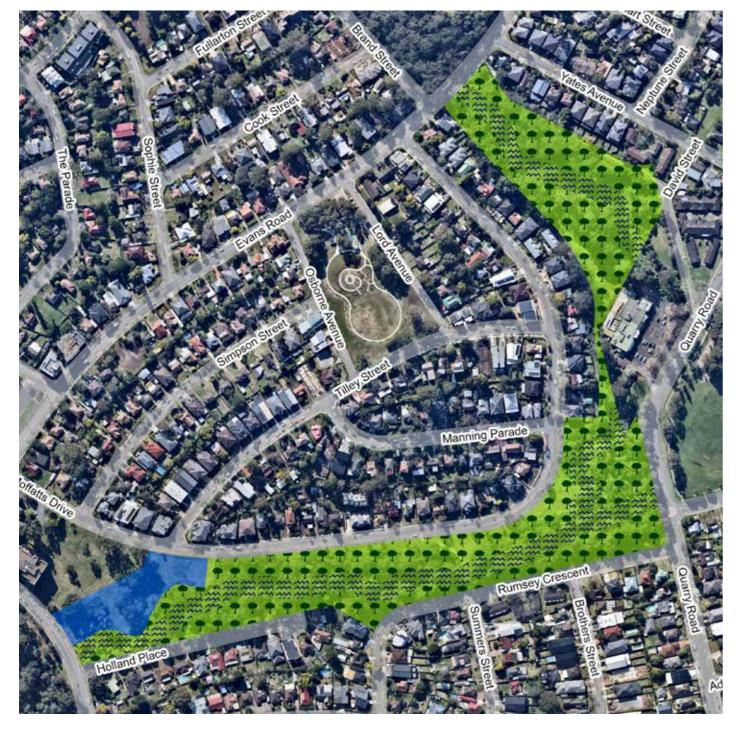
Peggy Womersley Reserve



#### **KEY**

	PARK
	SPORTSGROUND
	GENERAL COMMUNITY USE
7	BUSHLAND
~	WATERCOURSE
*	WETLAND
+	ESCARPMENT
	CROWN RESERVATION / DEDICATION

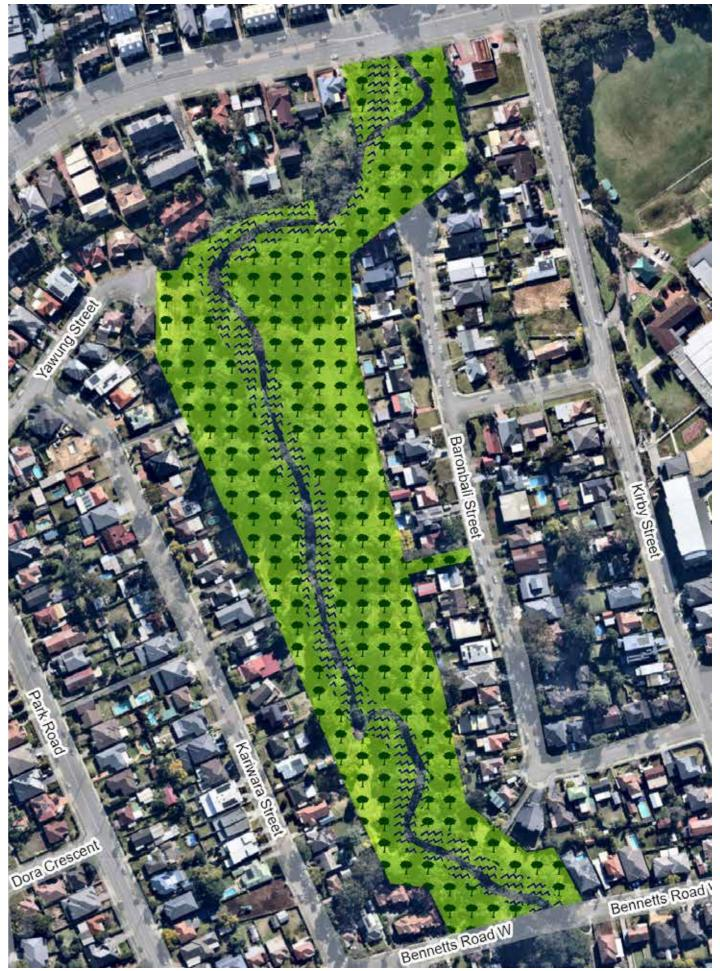
### **Ponds Creek Reserve North**



### **KEY**

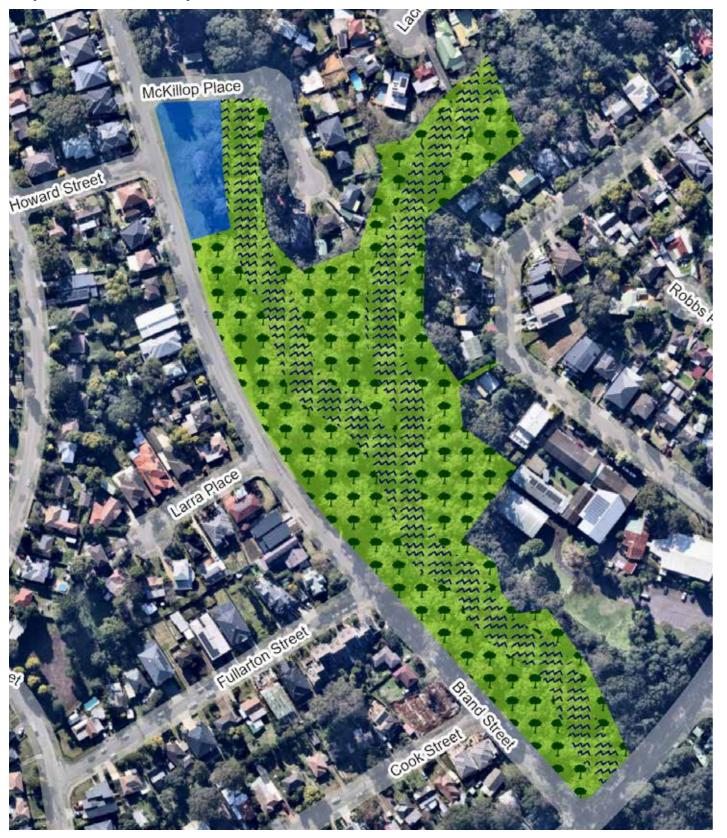
KET		
	PARK	
	SPORTSGROUND	
	GENERAL COMMUNITY USE	
7	BUSHLAND	
m	WATERCOURSE	
*	WETLAND	
+	ESCARPMENT	
	CROWN RESERVATION / DEDICATION	

### **Ponds Creek Reserve South**



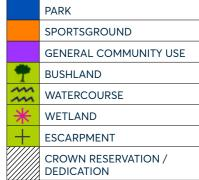
City of Parramatta | Community and Crown Land Plan of Management

### **Rapanea Community Forest**




### Ray Park

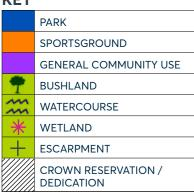




### **Reid Park**







### **Reynolds Park**



### **River Park**

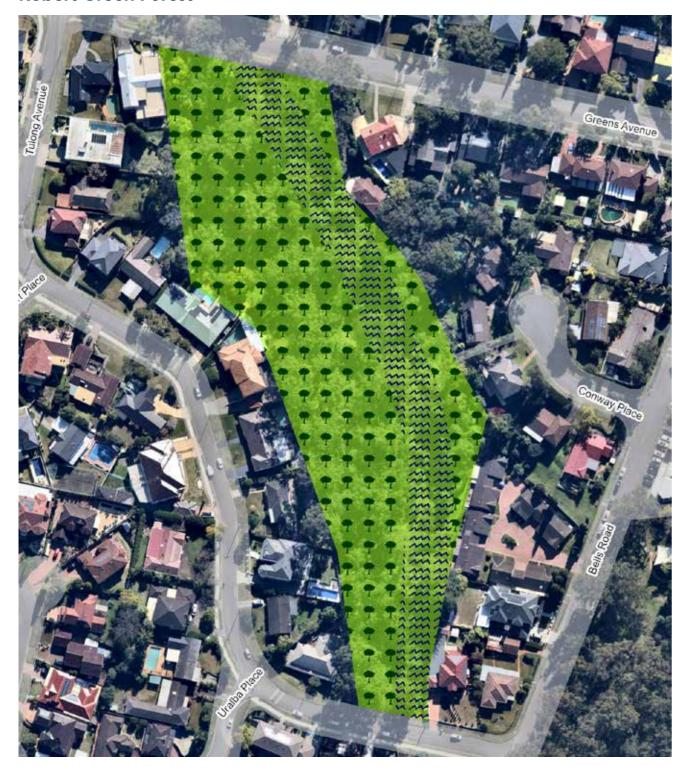


### PARK SPORTSGROUND GENERAL COMMUNITY USE BUSHLAND WATERCOURSE WETLAND ESCARPMENT CROWN RESERVATION / DEDICATION

**KEY** 

City of Parramatta | Community and Crown Land Plan of Management

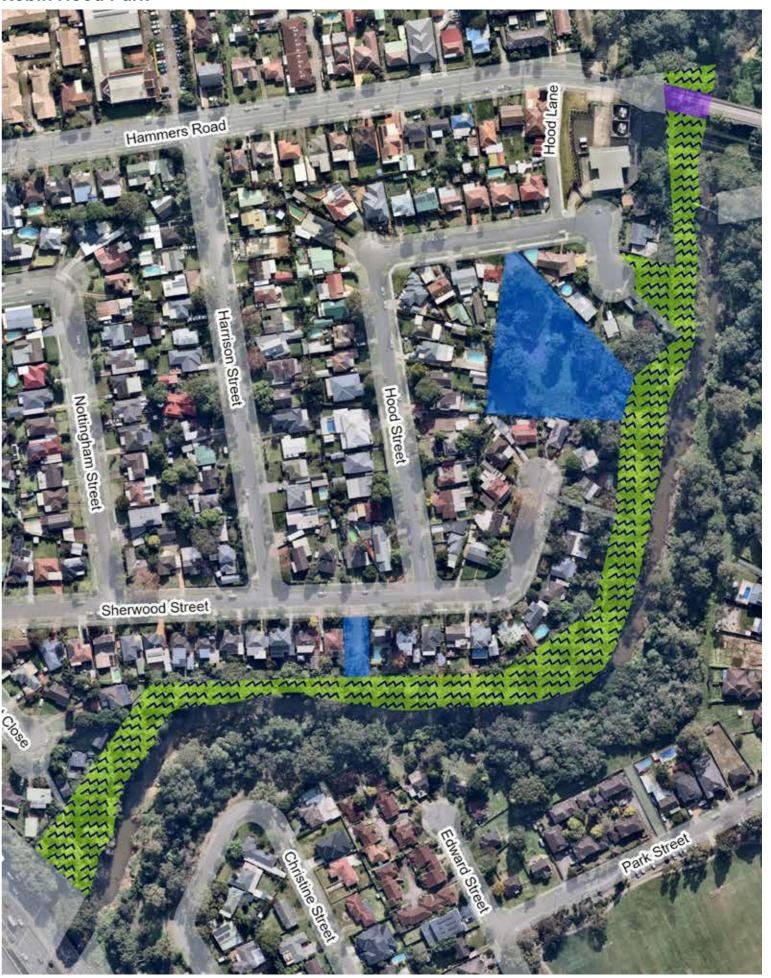
### **Robert Green Forest**



### KFY

KEY		
	PARK	
	SPORTSGROUND	
	GENERAL COMMUNITY USE	
7	BUSHLAND	
m	WATERCOURSE	
*	WETLAND	
+	ESCARPMENT	
	CROWN RESERVATION / DEDICATION	


### **Robin Hood Park**



### **Robin Thomas Reserve**

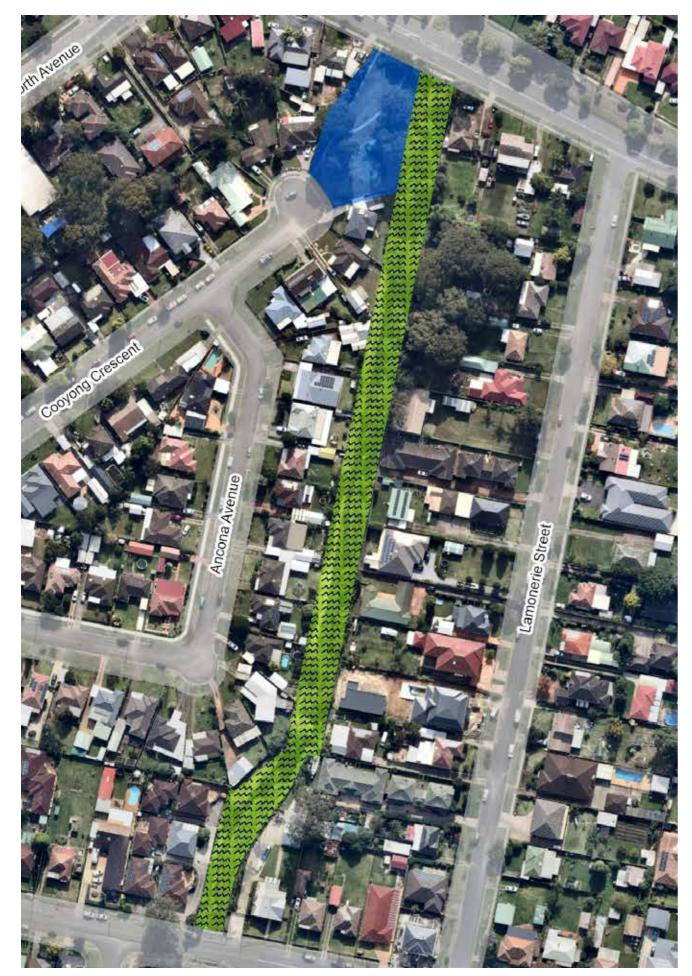


### **Rock Farm Reserve**




	PARK
	SPORTSGROUND
	GENERAL COMMUNITY USE
7	BUSHLAND
~	WATERCOURSE
*	WETLAND
+	ESCARPMENT
	CROWN RESERVATION / DEDICATION

### **Ron Hill Park**



### Roselea Reserve



**Rotary Park** 



### **KEY**

	PARK
	SPORTSGROUND
	GENERAL COMMUNITY USE
7	BUSHLAND
3	WATERCOURSE

\* WETLAND

ESCARPMENT

CROWN RESERVATION / DEDICATION

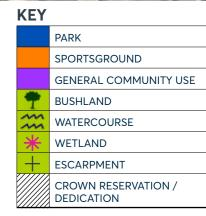
City of Parramatta | Community and Crown Land Plan of Management

### **Russell Walker Reserve**



### Rydalmere Park





### **Seville Reserve**

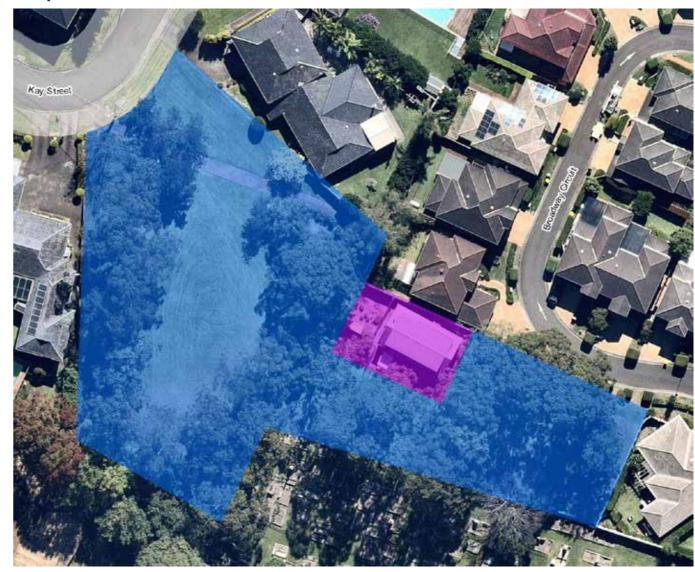


# PARK SPORTSGROUND GENERAL COMMUNITY USE BUSHLAND WATERCOURSE WETLAND ESCARPMENT CROWN RESERVATION / DEDICATION

### **Shannons Paddock**



### Simpson Reserve



## PARK SPORTSGROUND GENERAL COMMUNITY USE BUSHLAND WATERCOURSE WETLAND ESCARPMENT CROWN RESERVATION / DEDICATION

### **Sir Thomas Mitchell Reserve**



### **Skenes Avenue Reserve**





### Somerville Park




### **Speers Road Reserve**




### PARK SPORTSGROUND GENERAL COMMUNITY USE BUSHLAND WATERCOURSE WETLAND ESCARPMENT CROWN RESERVATION / DEDICATION

### **Sturt Park**



**Subiaco Creek Reserve** 





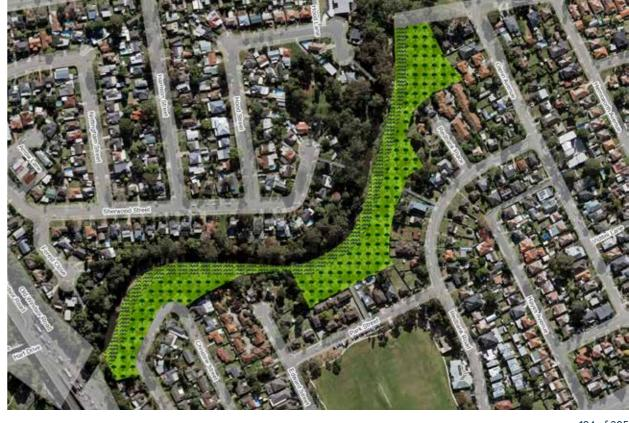
### Sue Savage Park



Swann Reserve



### Tartoola Reserve



SPORTSGROUND GENERAL COMMUNITY USE BUSHLAND

WATERCOURSE WETLAND

PARK

**KEY** 

ESCARPMENT

CROWN RESERVATION / DEDICATION

### **Third Settlement Reserve**




City of Parramatta | Community and Crown Land Plan of Management

### **Thomas Wemyss Park**



### **Thomas Williams Reserve**





### **Timbergetters Reserve**

City of Parramatta | Community and Crown Land Plan of Management



**Toongabbie Creek Reserve** 



### PARK SPORTSGROUND GENERAL COMMUNITY USE BUSHLAND WATERCOURSE WETLAND

197 of 205

CROWN RESERVATION / DEDICATION


**KEY** 

DEDICATION DEDICATION

### Upjohn Park



**Upper Terrys Creek Bushland** 





### Vimiera Park



**Walter Lawry Memorial Park** 




### PARK SPORTSGROUND GENERAL COMMUNITY USE BUSHLAND WATERCOURSE WETLAND ESCARPMENT

CROWN RESERVATION / DEDICATION

### Vineyard Creek Reserve



### William Wade Park



	PARK
	SPORTSGROUND
	GENERAL COMMUNITY USE
7	BUSHLAND
~	WATERCOURSE
*	WETLAND
+	ESCARPMENT
	CROWN RESERVATION / DEDICATION

### West Epping Park




# PARK SPORTSGROUND GENERAL COMMUNITY USE BUSHLAND WATERCOURSE WETLAND ESCARPMENT CROWN RESERVATION / DEDICATION

### **Winston Hills Lions Park**



### **Yanung Reserve**



## PARK SPORTSGROUND GENERAL COMMUNITY USE BUSHLAND WATERCOURSE WETLAND + ESCARPMENT CROWN RESERVATION / DEDICATION

### Yana Yirabana

